City of Maple Ridge

COUNCIL MEETING AGENDA

May 26, 2020 7:00 p.m. Virtual Online Meeting

Meeting Decorum:

Council would like to remind all people present tonight that serious issues are decided at Council meetings which affect many people's lives. Therefore, we ask that you act with the appropriate decorum that a Council Meeting deserves. Commentary and conversations by the public are distracting. Should anyone disrupt the Council Meeting in any way, the meeting will be stopped and that person's behavior will be reprimanded.

Note: This Agenda is also posted on the City's Web Site at www.mapleridge.ca

The purpose of a Council meeting is to enact powers given to Council by using bylaws or resolutions. This is the venue for debate of issues before voting on a bylaw or resolution.

For virtual public participation during Public Question Period register by clicking on the date above or by going to www.mapleridge.ca/640/Council-Meeting and clicking on the meeting date

| 100 | CALL TO ORDER |
|-----|--|
| 200 | AMENDMENTS TO THE AGENDA |
| 300 | APPROVAL OF THE AGENDA |
| 400 | ADOPTION OF MINUTES |
| 401 | Minutes of the Regular Council Meeting of May 12, 2020 |
| 500 | PRESENTATIONS AT THE REQUEST OF COUNCIL |
| 600 | DELEGATIONS |
| 601 | Maple Ridge Climate Hub • Kirk Grayson, Maple Ridge Climate Hub |
| 602 | Maple Ridge Pitt Meadows Katzie Community Response Network • Judith Macrae, Chair |

| 700 ITEMS ON CONSEN | 700 | ITEMS | ON | CONSENT |
|---------------------|-----|-------|----|----------------|
|---------------------|-----|-------|----|----------------|

- 701 Minutes
- 701.1 Development Agreements Committee Meetings
 - May 7, 2020
 - May 14 2020
 - May 20, 2020
- 701.2 Committees and Commissions of Council Meetings
 - Environmental Advisory Committee March 11, 2020
- 702 Reports
- 702.1 Disbursements for the month ended April 30, 2020

Staff report dated May 26, 2020 providing information on disbursements for the month ended April 30, 2020.

- 703 Correspondence
- 704 Release of Items from Closed Council Status

From the February 25, 2020 Closed Council Meeting

- Item 4.5 Silver Valley Gathering Place Adjacent to Blaney Hamlet Park Update – approval of the purchase of a 1 acre portion of property situated at 23101 136 Avenue, Maple Ridge for \$3,400,000 to accommodate the Silver Valley Gathering Place
- 705 Recommendation to Receive Items on Consent
- 800 UNFINISHED BUSINESS
- 900 CORRESPONDENCE

1000 BYLAWS

Note: Items 1001 to 1005 are from the May 19, 2020 Public Hearing

Bylaws for Third Reading

1001 2017-473-RZ, 13616 and 13660 232 Street

1001.1 Maple Ridge Official Community Plan Amending Bylaw No. 7430-2018

To amend Figure 2 and 3A of the Silver Valley Area Plan from Open Space,
Medium Density Residential, Low Density Residential and Eco Cluster to
Medium/High Density Residential, Medium Density Residential, Open Space, Low
Density Urban and Conservation and to amend Figure 4, Trails/Open Space to
remove from Open Space, to add to Open Space and Conservation and to revise
the boundaries of the land use designations to fit the site conditions with respect
to slopes and natural features.

1001.2 Maple Ridge Zone Amending Bylaw No. 7431-2018

To rezone from RS-3 (One Family Rural Residential) to RS-1b (One Family Urban (Medium Density) Residential), RS-1 (One Family Urban Residential), R-1 (Residential District), R-2 (Urban Residential District), RST-SV (Street Townhouse – Silver Valley). The current application is to permit the future development of approximately 10 street townhouse units and approximately 13 single family lots.

- 1002 2018-464-RZ, 11907 223 Street
- 1002.1 Maple Ridge Official Community Plan Amending Bylaw No. 7631-2020
 To amend Section 10.4 Town Centre Area Plan, 3.3 Land Use Designations,
 Low-Rise Apartment, Policy 3-22, to allow the maximum number of storeys
 associated with the Low-Rise Apartment designation in the Town Centre Area Plan
 to be increased from five (5) storeys to six (6) storeys where impacts such as
 building shadowing, neighbourhood character and view obstruction are sufficiently
 mitigated.
- 1002.2 Maple Ridge Zone Amending Bylaw No. 7563-2019

 To rezone from RM-3 (High Density Apartment Residential District) to RM-2
 (Medium Density Apartment Residential District). The current application is to permit the future construction of a 6 storey residential apartment building containing approximately 51 units utilizing the Density Bonus provisions within the Zoning Bylaw.

- 1003 2016-411-RZ, 21188 Wicklund Avenue
 - Maple Ridge Zone Amending Bylaw No. 7505-2018

To rezone from RS-1 (One Family Urban Residential) to R-4 (Single Detached (Infill) Urban Residential). The current application is to permit a future subdivision of approximately 2 single family lots of 484 sq. m in size.

1004 2018-004-RZ, 22567, 22583 and 22577 Brown Avenue

Maple Ridge Zone Amending Bylaw No. 7445-2018

To rezone from RS-1 (One Family Urban Residential) to RM-2 (Medium Density Apartment Residential District). The current application is to permit the future construction of a 5 storey apartment building containing approximately 48 units utilizing the Density Bonus provisions within the Zoning Bylaw.

1005 2018-498-RZ, 21640 124 Avenue

Maple Ridge Zone Amending Bylaw No. 7533-2019

To rezone from RS-1 (One Family Urban Residential) to RT-2 (Ground Oriented Residential Infill). The current application is to permit the future construction of a Courtyard Housing project containing 4 dwelling units.

Bylaws for Adoption

1006 2016-219-RZ, 12258 228 Street

Staff report dated May 26, 2020 recommending adoption

Maple Ridge Zone Amending Bylaw No. 7261-2016

To rezone from RS-1 (One Family Urban Residential) to R-3 (Special Amenity Residential District) to permit a future 3 lot subdivision.

1007 2018-301-RZ, 12294 Laity Street

Staff report dated May 26, 2020 recommending adoption

Maple Ridge Zone Amending Bylaw No. 7486-2018

To rezone from RS-1 (One Family Urban Residential) to R-1 (Residential District) to create a 2 lot subdivision.

- 1008 2020 Tax Rates Bylaws Albion and Maple Ridge Road 13 Dyking Districts
- 1008.1 Albion Dyking District Tax Rates Bylaw 7643-2020

To impose taxes upon lands in the Albion Dyking District for purposes of dyke maintenance and improvements and equipment repair and maintenance.

1008.2 Maple Ridge Road 13 Dyking District Tax Rates Bylaw No. 7644-2020

To impose taxes upon lands in Maple Ridge Road 13 Dyking District for purposes of dyke maintenance and improvements and equipment repair and maintenance.

1100 COMMITTEE REPORTS AND RECOMMENDATIONS

For the following items that refer to staff report earlier than this agenda date: the items were presented at a Committee of the Whole meeting typically a week prior on the date of the staff report, to provide Council with an opportunity to ask staff detailed questions. The items are now before the regular Council Meeting for debate and vote. Both meetings are open to the public. The reports are not reprinted again in hard copy, however; they can be found in the electronic agenda or in the Committee of the Whole agenda package dated accordingly.

Planning and Development Services

1101 2020-017-AL, 12224 240 Street, Non-Farm Use Application

Staff report dated May 19, 2020 recommending that Application 2020-017-AL to permit a temporary structure to allow for a covered outdoor play space on the existing Meadowridge School site be forwarded to the Agricultural Land Commission.

2020-035-AL, 25309 Hilland Avenue, Non-Adhering Residential Use in the Agricultural Land Reserve

Staff report dated May 19, 2020 recommending that Application 2020-035-AL to construct a new house on property at 25309 Hilland Avenue while living in an existing house on the same property be forwarded to the Agricultural Land Commission.

1103 2020-054-AL, 12406 254 Street, Non-Farm Use Application

Staff report dated May 19, 2020 recommending that Non-Farm Use Application No. 2020-054-AL to allow a wedding/small event venue on property located at 12406 254 Street not be authorized to proceed to the Agricultural Land Commission.

1104 2019-421-RZ, 21197 Cook Avenue, RS-1 to RS-1b

Staff report dated May 19, 2020 recommending that Maple Ridge Zone Amending Bylaw No. 7641-2020 to rezone from RS-1 (One Family Urban Residential) to RS-1b (One Family Urban [Medium Density] Residential) to permit a future subdivision of two lots be given first reading and that the applicant provide further information as described on Schedule B of the Development Procedures Bylaw No. 5879-1999, along with the information required for a Subdivision application.

Council Meeting Agenda May 26, 2020 Page 6 of 8

2020-065-RZ, 22323, 22335 and 22345 Callaghan Avenue, RS-1 to CD-3-20

Staff report dated May 19, 2020 recommending that Maple Ridge Zone Amending Bylaw No. 7645-2020 to rezone from RS-1 (One Family Urban Residential) to CD-3-20 (Comprehensive Development) to permit future construction of a six-storey, market-oriented apartment building with residential units and ground floor commercial space be given first reading and that the applicant provide further information as described on Schedules A, C and D and of the Development Procedures Bylaw No. 5879–1999.

1106 2018-301-DVP, 12294 Laity Street

Staff report dated May 19, 2020 recommending that the Corporate Officer be authorized to sign and seal 2018-301-DVP to reduce minimum required lot width and to reduce road right-of-way width for a Collector Road standard with a bike lane.

1107 2016-219-DP, 12258 228 Street

Staff report dated May 19, 2020 recommending that the Corporate Officer be authorized to sign and seal 2016-219-DP to permit a subdivision of three single family lots and dedication of a lane.

Engineering Services

Corporate Services

Parks, Recreation and Culture

Administration (including Fire and Police)

Other Committee Issues

1200 STAFF REPORTS

1300 OTHER MATTERS DEEMED EXPEDIENT

1400 PUBLIC QUESTION PERIOD

1500 MAYOR AND COUNCILLOR REPORTS

1600 NOTICES OF MOTION AND MATTERS FOR FUTURE MEETING

1700 ADJOURNMENT

APPROVED BY:

DATE:

CHECKED BY:

DATE:

May 22, 2020

May 22/2020

PUBLIC QUESTION PERIOD

During the COVID-19 health emergency it is important to ensure that our democratic processes continue to function and that the work of the City remains transparent for all citizens. We are doing business a bit differently during this time by having Council members attend remotely and having only necessary staff present in person to administer the meetings. Balancing the health and safety of citizens and our democratic processes is first and foremost in our approach during this health emergency.

The purpose of the Public Question Period is to provide the public with an opportunity to ask questions of Council on items that are of concern to them, with the exception of Public Hearing bylaws which have not yet reached conclusion.

As noted, during the COVID-19 health emergency, we will be using new virtual tools to ensure that citizens' voices are being heard as part of our meetings. For more information on virtual participation please go to http://mapleridge.ca/640/Council-Meetings. Each person will be permitted 2 minutes to ask their question (a second opportunity is permitted if no one else is sitting in the chairs in front of the podium). Questions must be directed to the Chair of the meeting and not to individual members of Council. The total session is limited to 15 minutes.

If you have a question or comment that you would normally ask as part of Public Question Period, you can email clerks@mapleridge.ca before 4:00 p.m. on the day of the meeting and your questions or comments will be shared with Council. If you miss this deadline staff will respond to you in writing as soon as possible.

Council reserves the right to defer responding to a question in order to obtain the information required to provide a complete and accurate response.

Council will not tolerate any derogatory remarks directed at Council or staff members.

We thank citizens for their support as we try innovative approaches to keep us all connected even as we separate to stop the spread of COVID-19.

For more information on these opportunities contact:

Clerk's Department at 604-463-5221 or clerks@mapleridge.ca

Mayor and Council at mayorcouncilandcaol@mapleridge.ca

400 Adoption and Receipt of Minutes

City of Maple Ridge

COUNCIL MEETING MINUTES

May 12, 2020

The Minutes of the City Council Meeting held on May 12, 2020 at 7:03 p.m. in the Council Chambers of the City Hall, 11995 Haney Place, Maple Ridge, British Columbia for the purpose of transacting regular City business.

| PRESENT | Appointed Staff |
|------------------------|---|
| Elected Officials | A. Horsman, Chief Administrative Officer |
| Mayor M. Morden | D. Boag, General Manager Parks, Recreation & Culture |
| Councillor J. Dueck | C. Carter, General Manager Planning & Development Services |
| Councillor K. Duncan | C. Crabtree, Acting General Manager Corporate Services |
| Councillor C. Meadus | D. Pollock, General Manager Engineering Services |
| Councillor G. Robson | S. Nichols, Corporate Officer |
| Councillor R. Svendsen | T. Thompson, Chief Financial Officer |
| Councillor A. Yousef | Other Staff as Required |
| | L. Benson, Senior Policy and Sustainability Analyst |
| | C. Goddard, Director of Planning |
| | J. Highland, Superintendent, Officer in Charge, Ridge Meadows |
| | RCMP Detachment |
| | J. Mickleborough, Director of Engineering |
| | |

Note: These Minutes are also posted on the City's Web Site at www.mapleridge.ca Video of the meeting is posted at <a href="meeting-mee

Note: Due to the COVID-19 pandemic, Council members participated electronically.

100 CALL TO ORDER

200 AMENDMENTS TO THE AGENDA - Nil

300 APPROVAL OF THE AGENDA

R/2020-190

It was moved and seconded

That the agenda of the Regular Council Meeting of May 12, 2020 be adopted as circulated.

Council Meeting Minutes May 12, 2020 Page 2 of 9

400 ADOPTION AND RECEIPT OF MINUTES

401 Minutes of the Regular Council Meeting of April 28, 2020

R/2020-191

It was moved and seconded

That the minutes of the Regular Council Meeting of April 28, 2020 be adopted as amended to reflect Councillor Duncan being in conflict and absent for items 1152 and 1153.

CARRIED

500 PRESENTATIONS AT THE REQUEST OF COUNCIL

501 RCMP Metrics

Superintendent Jennifer Hyland, Officer in Charge, Ridge Meadows RCMP Detachment, provided a presentation on the Q1 2020 activities and responded to questions from Council. The presentation will be provided on the City website for reference.

- 600 DELEGATIONS Nil
- 700 ITEMS ON CONSENT
- 701 Minutes
- 701.1 Development Agreements Committee Meeting of April 28, 2020
- 702 Reports

702.1 2020 Council Expenses

Staff report dated May 12, 2020 listing Council expenses recorded to March 31, 2020.

703 <u>Correspondence</u>

704 Release of Items from Closed Council Status

From the September 17, 2019 Closed Council Meeting

• Item 04.03 Partial Acquisition of 24809 108 Avenue for Future Park That Council approve the acquisition of a 5.31 acre portion of 24809 108 Avenue to provide for a park adjacent to the SD42 sites, at a price of \$11,100,000 funded from Park Development Cost Charges, General Capital Funds and Capital Works Reserve; and further

That the next Financial Plan amendment increase the budget to purchase 5.31 acres of 24809 108 Avenue by \$3,115,000 funded by Development Cost Charges of \$2,803,500 and \$311,500 through the Capital Works Reserve.

From the May 14, 2020 Closed Council Meeting

• Item 4.3 Curbside Collection Issues – Ridge Meadows Recycling Society Request - purchase of two used recycling trucks

That staff proceed with a Request for Proposal for two used recycling trucks for the interim.

705 Recommendation to Receive Items on Consent

R/2020-192

It was moved and seconded

That items on the "Items for Consent" agenda be received into the record.

CARRIED

800 UNFINISHED BUSINESS – Nil

900 CORRESPONDENCE - Nil

1000 BYLAWS

Bylaws for Adoption

1001 Maple Ridge Development Permit Delegation Bylaw Amending Bylaw No. 7595-2019

To expedite the issuance of Development permits

R/2020-193

Moved and seconded

That Development Permit Delegation Bylaw Amending Bylaw No. 7595-2019 be adopted.

Council Meeting Minutes May 12, 2020 Page 4 of 9

1002 Council Conduct Bylaw No. 7637-2020

To govern the conduct of City of Maple Ridge elected officials

R/2020-194

Moved and seconded

That Council Conduct Bylaw No. 7637-2020 be adopted.

CARRIED

Councillor Duncan, Councillor Robson, Councillor Yousef - OPPOSED

1003 Maple Ridge 2020-2024 Financial Plan Amending Bylaw No. 7639-2020 To update the 2020-2024 Financial Plan to reflect information received since the Plan's adoption in January 2020

R/2020-195

Moved and seconded

That 2020-2024 Financial Plan Amending Bylaw No. 7639-2020 be adopted.

CARRIED ·

Maple Ridge 2020 Property Tax Rates Bylaw No. 7640-2020
To establish property tax rates for Municipal and Regional District purposes for the year 2020

R/2020-196

Moved and seconded

That 2020 Property Tax Rates Bylaw No. 7640-2020 be adopted.

CARRIED

1005 Maple Ridge 2020 Property Tax Penalty Date Bylaw No. 7642-2020 To alter the dates upon which percentage additions shall be added to unpaid property taxes

R/2020-197

Moved and seconded

That 2020 Property Tax Penalty Date Bylaw No. 7642-2020 be adopted.

1100 REPORTS AND RECOMMENDATIONS

Public Works and Development Services

1101 2018-335-RZ, 12010 232 Street & 23223 Dewdney Trunk Road, C-1 and RS-1 to C-2

Staff report dated May 5, 2020 recommending that Maple Ridge Official Community Plan Amending Bylaw No. 7638-2020 to re-designate portions of the subject properties from Urban Residential to Commercial be given first and second readings and be forwarded to Public Hearing and that Maple Ridge Zone Amending Bylaw No. 7501-2018 to rezone from C-1 (Neighbourhood Commercial) and RS-1 (One Family Urban Residential) to C-2 (Community Commercial) to permit future construction of a two storey mixed use commercial development be given second reading and be forwarded to Public Hearing.

R/2020-198

Moved and seconded

- 1) That, in accordance with Section 4 75 of the Local Government Act, opportunity for early and on-going consultation has been provided by way of posting Official Community Plan Amending Bylaw No. 7638-2020 on the municipal website and requiring that the applicant host a Development Information Meeting (DIM), and Council considers it unnecessary to provide any further consultation opportunities, except by way of holding a Public Hearing on the bylaw;
- 2) That Official Community Plan Amending Bylaw No. 7638-2020 be considered in conjunction with the Capital Expenditure Plan and Waste Management Plan;
- That it be confirmed that Official Community Plan Amending Bylaw No. 7638-2020 is consistent with the Capital Expenditure Plan and Waste Management Plan;
- 4) That Official Community Plan Amending Bylaw No. 7638-2020 be given first and second readings and be forwarded to Public Hearing;
- That Zone Amending Bylaw No. 7501-2018 be given second reading, and be forwarded to Public Hearing;
- 6) That the following terms and conditions be met prior to final reading:
 - Registration of a Rezoning Servicing Agreement as a Restrictive Covenant and receipt of the deposit of a security, as outlined in the Agreement;
 - ii) Amendment to Official Community Plan Schedule "B" under Official Community Plan Amending Bylaw No 7638-2020;
 - iii) Road dedication on Dewdney Trunk Road as required;
 - iv) Consolidation of the subject properties;
 - Registration of a Restrictive Covenant for the Geotechnical Report, which addresses the suitability of the subject properties for the proposed development;

- vi) Submission of a Traffic Impact Assessment to the satisfaction of the Engineering Department.
- vii) Removal of existing buildings;
- viii) In addition to the site profile, a disclosure statement must be submitted by a Professional Engineer advising whether there is any evidence of underground fuel storage tanks on the subject properties. If so, a Stage 1 Site Investigation Report is required to ensure that the subject property is not a contaminated site.

CARRIED

1102 2017-553-RZ, 12848 240 Street, RS-3 and RS-2 to R-2

Staff report dated May 5, 2020 recommending that Maple Ridge Official Community Plan Amending Bylaw No. 7636-2020 to revise the Conservation designation boundaries to fit site conditions be given first and second readings and be forwarded to Public Hearing and that Maple Ridge Zone Amending Bylaw No. 7424-2018 to rezone from RS-3 (One Family Rural Residential) and RS-2 (One Family Suburban Residential) to R-2 (Urban Residential District) to permit subdivision of approximately 11 single family residential lots be given second reading and be forwarded to Public Hearing.

R/2020-199

Moved and seconded

- 1) That, in accordance with Section 475 of the Local Government Act, opportunity for early and ongoing consultation has been provided by way of posting Official Community Plan Amending Bylaw No. 7636-2020 on the municipal website and requiring that the applicant host a Development Information Meeting (DIM), and Council considers it unnecessary to provide any further consultation opportunities, except by way of holding a Public Hearing on the bylaw;
- That Official Community Plan Amending Bylaw No. 7636-2020 be considered in conjunction with the Capital Expenditure Plan and Waste Management Plan;
- 3) That it be confirmed that Official Community Plan Amending Bylaw No. 7636-2020 is consistent with the Capital Expenditure Plan and Waste Management Plan;
- 4) That Official Community Plan Amending Bylaw No. 7636-2020 be given first and second readings and be forwarded to Public Hearing;
- 5) That Zone Amending Bylaw No. 7424-2018 be given second reading, and be forwarded to Public Hearing;

Council Meeting Minutes May 12, 2020 Page 7 of 9

1103 2018-319-DVP, 11920 228 Street

Staff report dated May 5, 2020 recommending that the Corporate Officer be authorized to sign and seal 2018-319-DVP for a variance to increase front yard setbacks and reduce short term bicycle parking requirements.

The Corporate Officer advised that 140 notices were mailed and no responses were received in relation to the item.

R/2020-200

Moved and seconded

That the Corporate Officer be authorized to sign and seal 2018-319-DVP respecting property located at 11920 228 Street.

CARRIED

1104 2018-319-DP, 11920 228 Street

Staff report dated May 5, 2020 recommending that the Corporate Officer be authorized to sign and seal 2018-319-DP to permit construction of a 13 storey apartment building, with 13 townhouse units at the base, 75 apartment units and 4 penthouse units for a total of 92 units.

R/2020-201

Moved and seconded

That the Corporate Officer be authorized to sign and seal 2018-319-DP respecting the property located at 11920 228 Street.

CARRIED

Note: Councillor Duncan was absent for the vote.

1105 2019-065-DP, 20390 Dewdney Trunk Road

Staff report dated May 5, 2020 recommending that the Corporate Officer be authorized to sign and seal 2019-065-DP to allow for renovations on an existing McDonald's restaurant to upgrade to their new corporate image.

R/2020-202

Moved and seconded

That the Corporate Officer be authorized to sign and seal 2019-065-DP respecting property located at 20390 Dewdney Trunk Road.

Council Meeting Minutes May 12, 2020 Page 8 of 9

Engineering Services - Nil

Note: Councillor Duncan returned to the meeting.

Corporate Services

1151 2020 Tax Rates Bylaws - Albion and Maple Ridge Road 13 Dyking Districts

Staff report dated May 5, 2020 recommending that Albion Dyking District Tax Rates Bylaw No. 7643-2020 and Maple Ridge Road 13 Dyking District Bylaw No. 7644-2020 be given first, second and third readings.

R/2020-203

Moved and seconded

That Albion Dyking District Tax Rates Bylaw 7643-2020 be given first, second, and third readings; and further

That Road 13 Dyking District Tax Rates Bylaw 7644-2020 be given first, second and third readings.

CARRIED

Councillor Robson, Councillor Yousef - OPPOSED

Parks, Recreation & Culture - Nil

Administration (including Fire and Police) - Nil

Other Committee Issues - Nil

1200 STAFF REPORTS - Nil

1300 OTHER MATTERS DEEMED EXPEDIENT - Nil

1400 PUBLIC QUESTION PERIOD - Nil

1500 MAYOR AND COUNCILLORS' REPORTS

The Mayor and Council members provided their reports on activities participated in during the past few weeks.

| Council Meeting | Minutes |
|-----------------|---------|
| May 12, 2020 | |
| Page 9 of 9 | |
| | |

| 1600 | NOTICES OF MOTION AND MATTERS FOR FUTURE MEETINGS - Nil | | | |
|-----------|---|------------------|--|--|
| 1700 | ADJOURNMENT – 8:44 p.m. | | | |
| Certified | Correct | M. Morden, Mayor | | |
| S. Nicho | ls, Corporate Officer | | | |

Delegations



Appear as a Delegation to Council

Requested Date 2020-05-12

to Appear*

Alternate Date

2020-04-28

Preference *

Organization * Map

Maple Ridge Climate Hub

Designated

Kirk Grayson

Speaker(s)*

Topic You Wish to Discuss*

Rease provide a brief summery.

The Maple Ridge Climate Hub is a new community group with a vision of empowering the citizens of Maple Ridge to move toward a low-carbon economy.

At an upcoming workshop, we would like to present a proposed resolution for Council to:

- set GHG emissions targets in line with the IPCC report of 2018
- · create a measurement and reporting plan, and
- · direct staff to investigate and report back to council on actions the City can take to achieve emissions targets.

Will you be seeking a specific action/decision?*

@ Yes

C No

Please explain the action/decision you are seeking.*

We are seeking Council's approval of the proposed resolution.

Do you have an audio/visual requirements?*

Yes

C No

Please Explain Requirements*

We will be using a PowerPoint presentation.

Please note: requests will be assessed in accordance with the criteria in the Council Procedure Bylaw.

This form and the details provided will become part of the public Council agenda package. The personal information provided in the "Requestor Information" section of this form is being collected pursuant to Section 26(c) of the Freedom of Information and Protection of Privacy Act for the purposes of communicating with the Requestor, and will be withheld from the public Council agenda.

Requester Information

Requester Name *

Address *

City *

Maple Ridge

Email *

Confirm Email *

Freedom of Information Protection of Privacy Act Section 2(1) (Severe prions are shaded)



Appear as a Delegation to Council

Requested Date 2020-05-26

to Appear*

Alternate Date

2020-05-12

Preference *

Organization *

Maple Ridge, Pitt Meadows, Katzie, Community Response

Network (CRN)

Designated Speaker(s)* Judith Macrae, Heather

Treleaven

Topic You Wish to Discuss*

Rease provide a brief summary.

The local Community Response Network is a sub-committee of the Maple Ridge, Pitt Meadows, Katzie, Seniors Network. A representative would like to attend to provide information on World Elder Abuse Awareness Day (June 15) and ask if Mayor and Council would consider lighting City Hall in purple for that day.

Will you be seeking a specific action/decision?*

O Yes

O No

Do you have an audio/visual requirements?*

O No

Please Explain Requirements*

Two or three Power Point slides

Please note: requests will be assessed in accordance with the criteria in the Council Procedure Bylaw.

Requester Information

Phone Number * (604) 786-7404 Requester Heather Treleaven Name * Address* 11907 228th Street City* Maple Ridge

Email* Confirm Email * seniorsnetworkmpk@gmail. seniorsnetworkmpk@gmail. com

700 ITEMS ON CONSENT

701 Minutes

701.1 Development Agreements Committee

CITY OF MAPLE RIDGE DEVELOPMENT AGREEMENTS COMMITTEE

May 7, 2020 Mayor's Office

CIRCULATED TO:

Michael Morden, Mayor Chair

Al Horsman, Chief Administrative Officer Member

Catherine Schmidt, Recording Secretary

1. 18-115393 BG

LEGAL:

Lot 9 District Lot 279 Group 1 New Westminster District Plan 78732

PID:

011-790-652

LOCATION:

11372 Melville Street

OWNER:

Gurdev and Geeta Gidda

REQUIRED AGREEMENTS:

Stormwater Management Covenant

THAT THE MAYOR AND CORPORATE OFFICER BE AUTHORIZED TO SIGN AND SEAL THE PRECEDING DOCUMENT AS IT RELATES TO 18-115393-BG.

CARRIED

2. 17-116847 BG

LEGAL:

Lot "A" (Explanatory Plan 16639) Lot 9 Section 22 Township 12 New

Westminster District Plan 5390

PID:

005-112-290

LOCATION:

12248 244 Street

OWNER:

Steven Kullar

REQUIRED AGREEMENTS:

Detached Garden Suite Covenant

Detached Garden Suite Parking Covenant

THAT THE MAYOR AND CORPORATE OFFICER BE AUTHORIZED TO SIGN AND SEAL THE PRECEDING DOCUMENTS AS THEY RELATE TO 17-116847 BG.

3. 16-112907 BG

LEGAL:

Lot 42 Section 18 Township 15 New Westminster District Plan 9809

PID:

011-440-350

LOCATION:

27007 Ferguson Avenue

OWNER:

Gregory and Dennise Hodson

REQUIRED AGREEMENTS:

Detached Garden Suite Covenant

Detached Garden Suite Parking Covenant

THAT THE MAYOR AND CORPORATE OFFICER BE AUTHORIZED TO SIGN AND SEAL THE PRECEDING DOCUMENTS AS THEY RELATE TO 16-112907 BG.

CARRIED

4. 18-107586 BG

LEGAL:

Lot 22 Section 28 Township 12 New Westminster District Plan

BCP42355

PID:

028-047-524

LOCATION:

13443 235 Street

OWNER:

Grant and Shannon Hankins

REQUIRED AGREEMENTS:

Secondary Suite Covenant

THAT THE MAYOR AND CORPORATE OFFICER BE AUTHORIZED TO SIGN AND SEAL THE PRECEDING DOCUMENT AS IT RELATES TO 18-107586 BG.

CARRIED

5. 20-106366 BG

LEGAL:

Lot 7 Section 10 Township 12 New Westminster District Plan

EPP91843

PID:

030-788-188

LOCATION:

10597 McVeety Street

OWNER:

Cipe Homes Inc. (Chris Nieman)

REQUIRED AGREEMENTS:

Secondary Suite Covenant

THAT THE MAYOR AND CORPORATE OFFICER BE AUTHORIZED TO SIGN AND SEAL THE PRECEDING DOCUMENT AS IT RELATES TO 20-106366 BG.

6. 20-107550 BG

LEGAL:

Lot 4 Section 16 Township 12 New Westminster District Plan

EPP86997

PID:

030-785-122

LOCATION:

23896 Dewdney Trunk Road

OWNER:

Cipe Homes Inc. (Chris Nieman)

REQUIRED AGREEMENTS:

Temporary Residential Use Covenant

THAT THE MAYOR AND CORPORATE OFFICER BE AUTHORIZED TO SIGN AND SEAL THE PRECEDING DOCUMENT AS IT RELATES TO 20-107550 BG.

CARRIED

7. Building/C. Bittroff

LEGAL:

Lot 60 East Half Section 28 Township 12 New Westminster District

Plan LMP35466

PID:

023-928-883

LOCATION:

13368 McCauley Crescent

OWNER:

Chad McRae

REQUIRED AGREEMENTS:

Discharge of Covenant (BL365313)

Discharge of Covenant (BL365315)

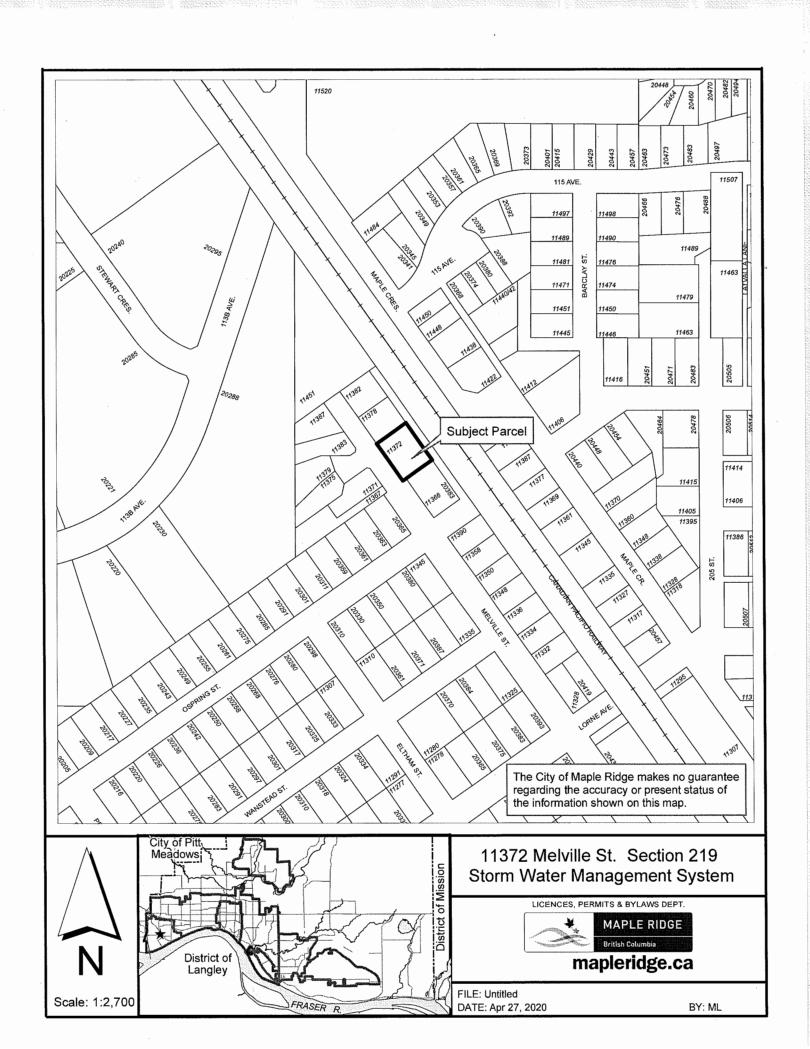
THAT THE MAYOR AND CORPORATE OFFICER BE AUTHORIZED TO SIGN AND SEAL THE PRECEDING DOCUMENTS AS THEY RELATE TO Building/C. Bittroff.

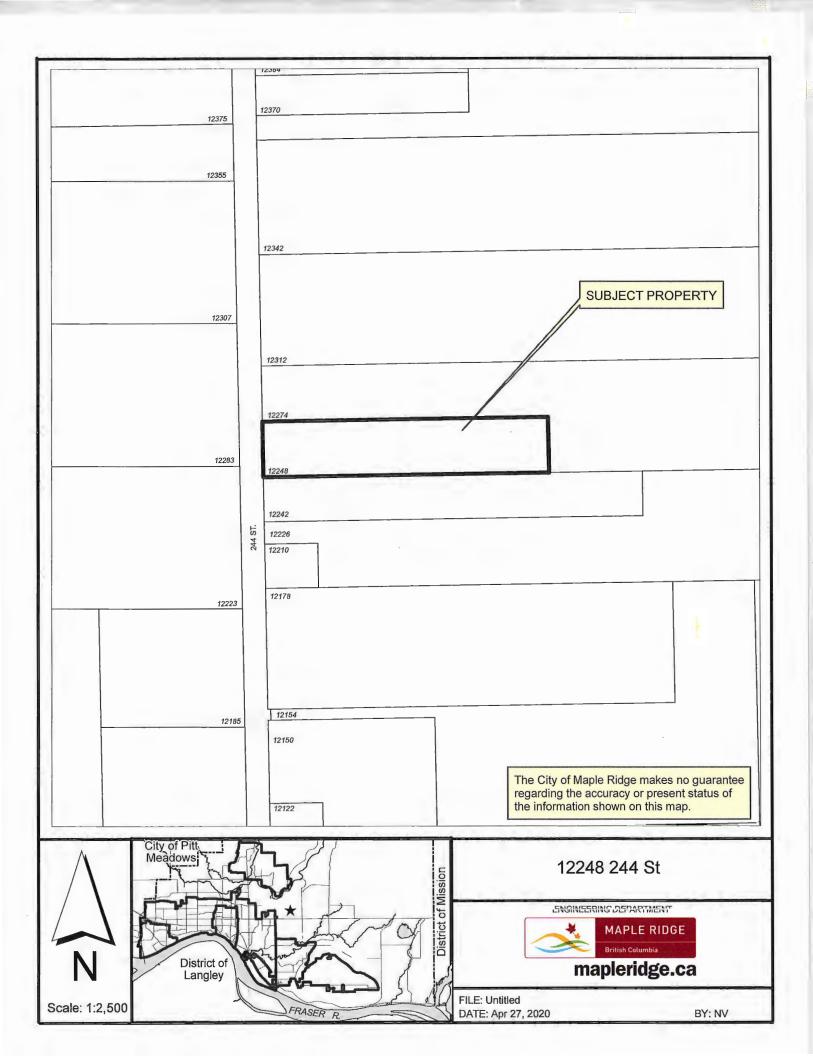
CARRIED

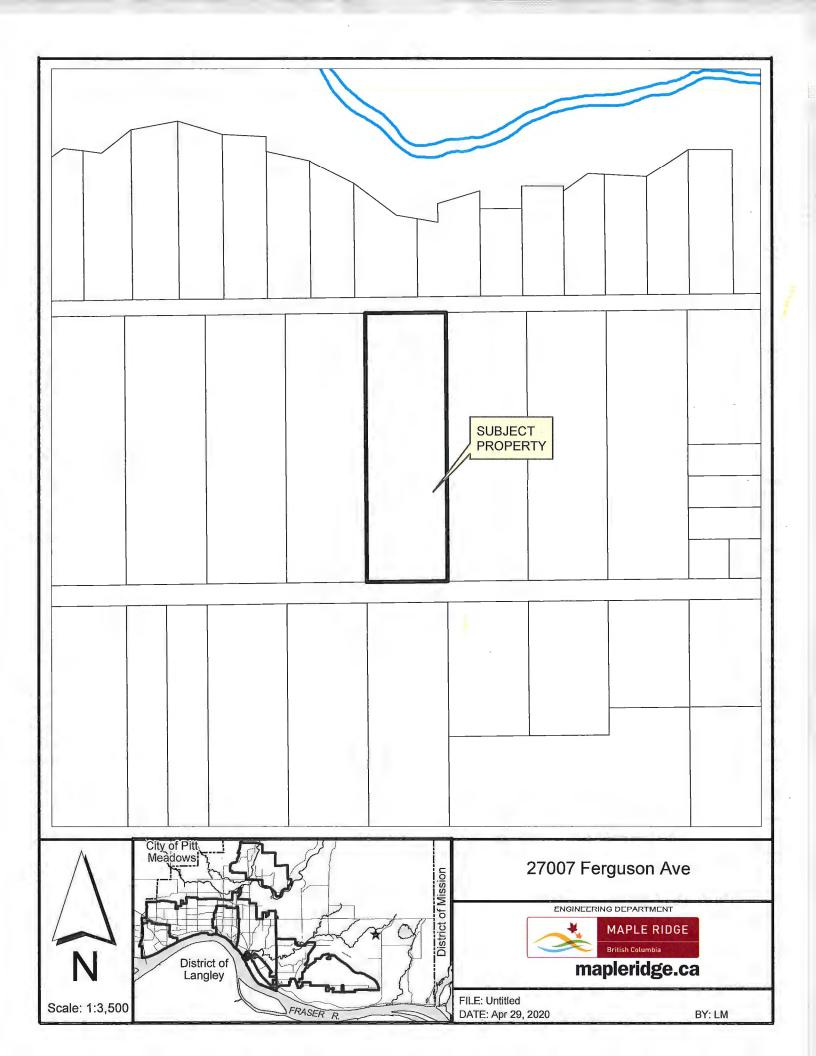
Michael Morden Mayor

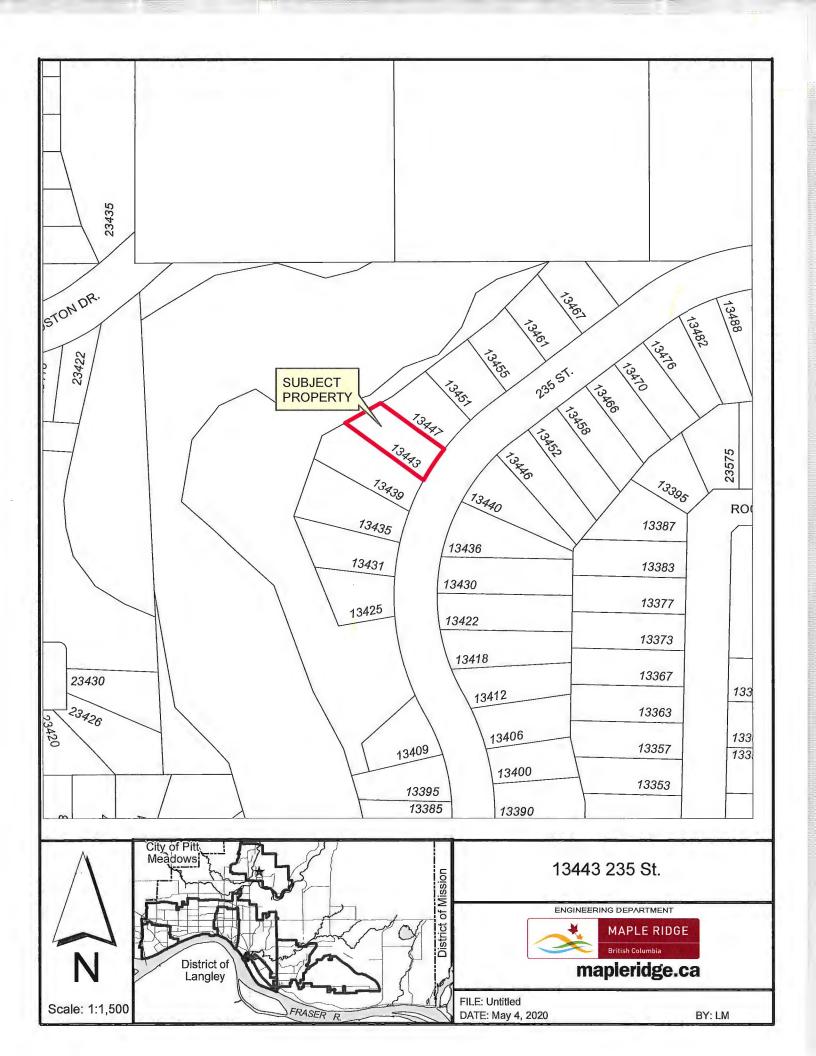
Chief Administrative Officer

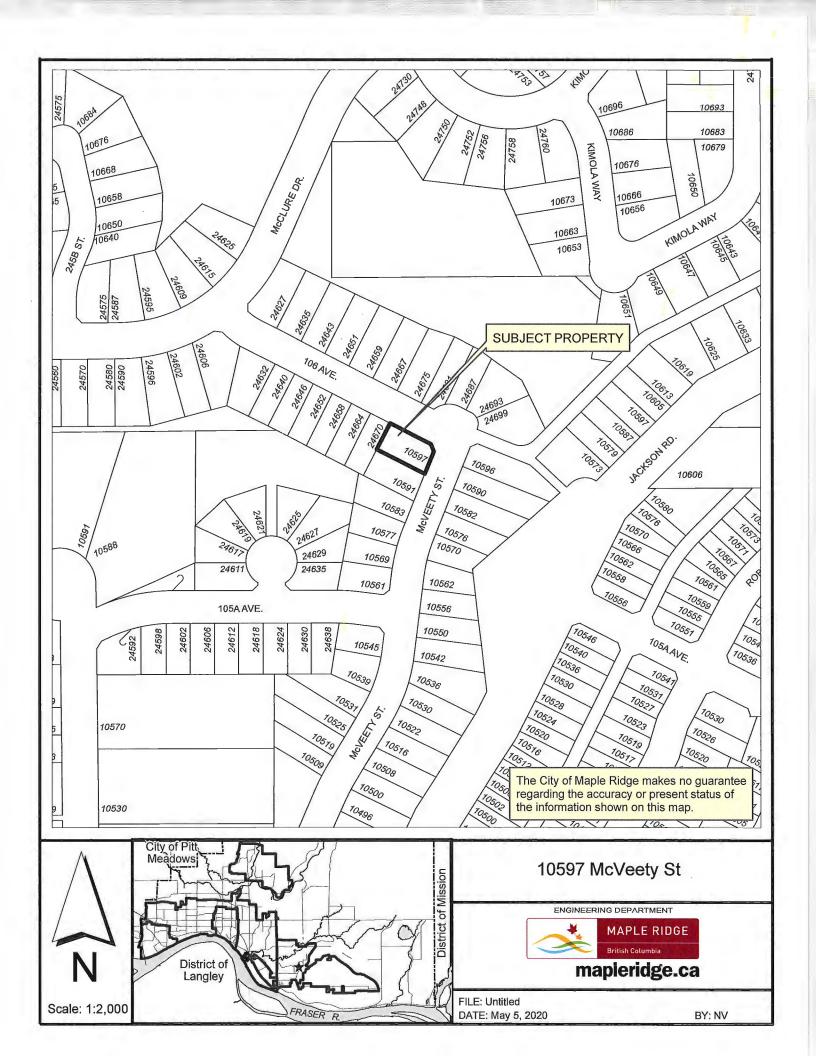
Member

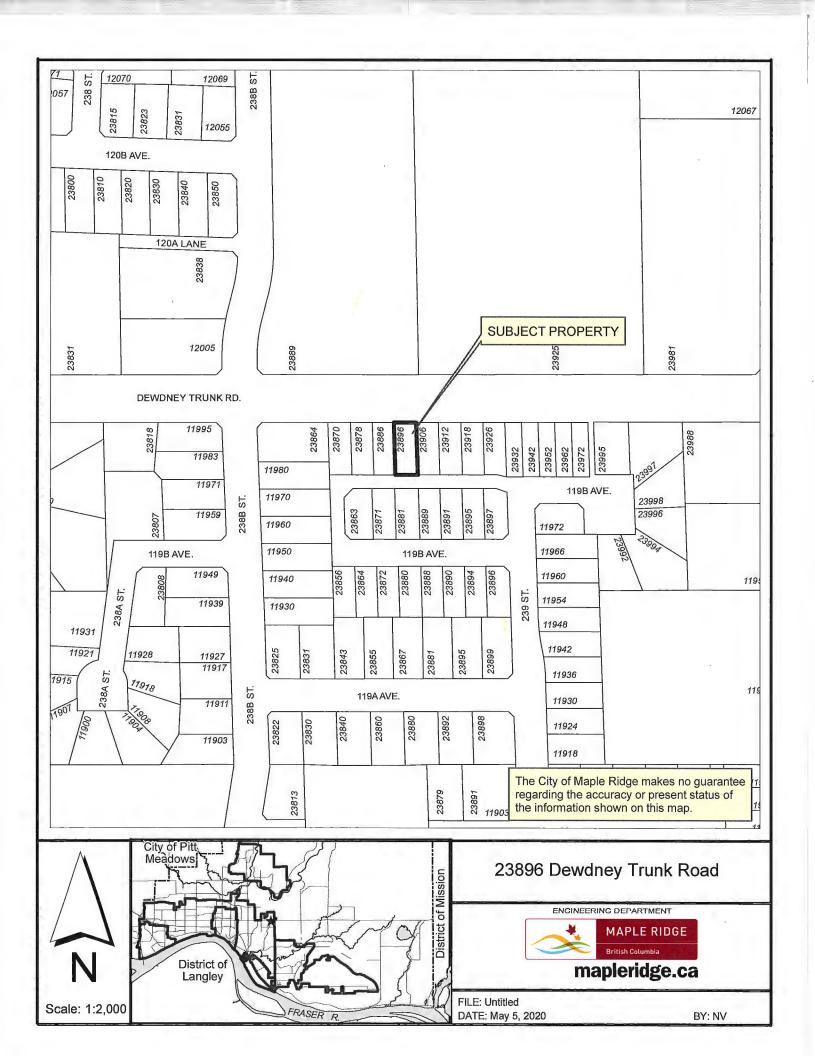


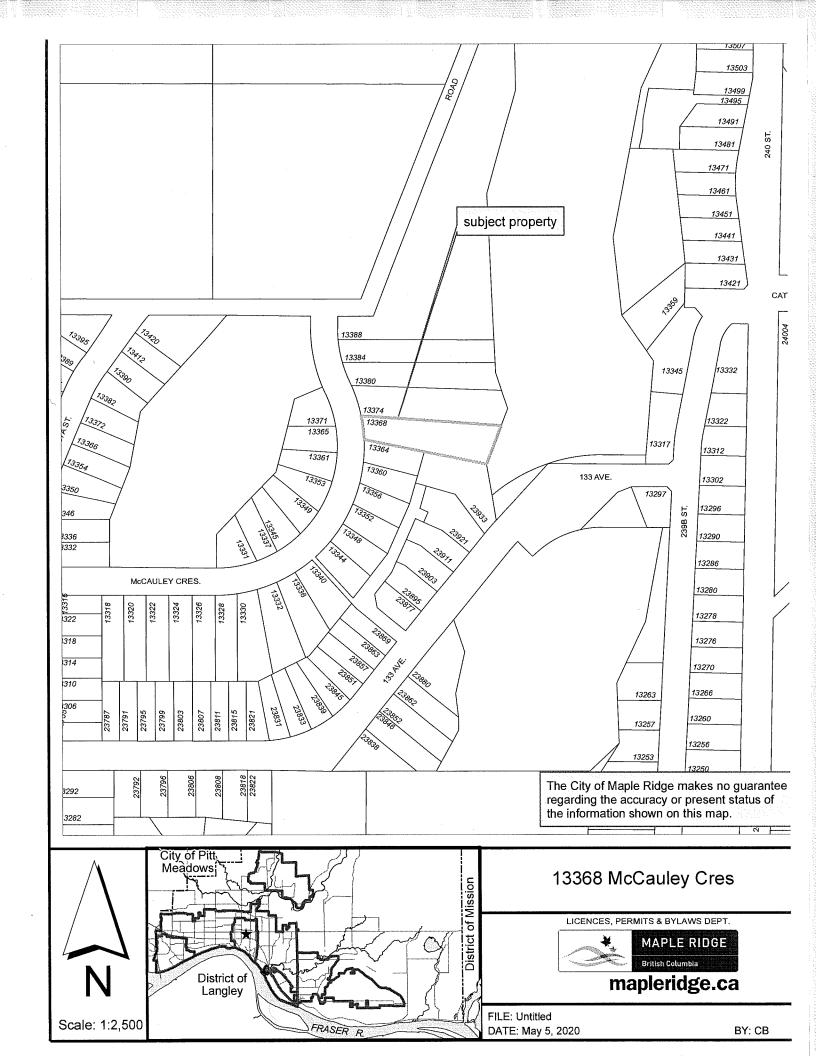












CITY OF MAPLE RIDGE DEVELOPMENT AGREEMENTS COMMITTEE

May 14, 2020 Mayor's Office

CIRCULATED TO:

Michael Morden, Mayor Chair

Al Horsman, Chief Administrative Officer

Member

Catherine Schmidt, Recording Secretary

1. 19-119916 BG

LEGAL:

Lot 4 Section 12 Township 12 New Westminster District Plan 69910

PID:

001-970-666

LOCATION:

26225 Grant Avenue

OWNER:

Katherine Cairns

REQUIRED AGREEMENTS:

Floodplain Covenant

Geotechnical Covenant

THAT THE MAYOR AND CORPORATE OFFICER BE AUTHORIZED TO SIGN AND SEAL THE PRECEDING DOCUMENTS AS THEY RELATE TO 19-119916 BG.

CARRIED

2. 20-105276 BG

LEGAL:

Lot 22 Section 27 Township 12 New Westminster District Plan

EPP66381

PID:

030-671-876

LOCATION:

12929 240A Street

OWNER:

Cipe Homes Inc. (C. Nieman)

REQUIRED AGREEMENTS:

Temporary Residential Use Covenant

THAT THE MAYOR AND CORPORATE OFFICER BE AUTHORIZED TO SIGN AND SEAL THE PRECEDING DOCUMENT AS IT RELATES TO 20-105276 BG.

3. 20-110262 BG and 20-107156 BG

LEGAL:

Lots 6 and 9 both of Section 27 Township 12 New Westminster

District Plan EPP66381

PID:

030-671-752 / 030-671-787

LOCATION:

12925 Mill Street and 12924 240A Street

OWNER:

Cipe Homes Inc. (C. Nieman)

REQUIRED AGREEMENTS:

Secondary Suite Covenant

THAT THE MAYOR AND CORPORATE OFFICER BE AUTHORIZED TO SIGN AND SEAL THE PRECEDING DOCUMENT AS IT RELATES TO 20-110262 BG and 20-107156 BG.

CARRIED

4. 19-119874 BG / 19-108986 BG / 20-109923 BG

LEGAL:

Lots 1, 2 and 3 all of Section 15 Township 12 New Westminster

District Plan EPP83476

PID:

030-504-252 / 030-504-261 / 030-504-279

LOCATION:

11298 and 11294 240 Street, 11299 240A Street

OWNER:

Main Street Willow & Oak Homes Ltd.

REQUIRED AGREEMENTS:

Temporary Residential Use Covenant

THAT THE MAYOR AND CORPORATE OFFICER BE AUTHORIZED TO SIGN AND SEAL THE PRECEDING DOCUMENT AS IT RELATES TO 19-119874 BG / 19-108986 BG / 20-109923 BG.

CARRIED

5. 19-112638 BG

LEGAL:

Lot 35 Section 16 Township 12 New Westminster District Plan

LMP50083

PID:

025-070-321

LOCATION:

11376 236A Street

OWNER:

Anthony and Carri Arnold

REQUIRED AGREEMENTS:

Secondary Suite Covenant

THAT THE MAYOR AND CORPORATE OFFICER BE AUTHORIZED TO SIGN AND SEAL THE PRECEDING DOCUMENT AS IT RELATES TO 19-112638 BG.

6. 17-112958 BG

LEGAL:

Lot 10 Section 21 Township 12 New Westminster District Plan 85151

PID:

015-965-007

LOCATION:

23360 124A Avenue

OWNER:

Yu Hong Cai and Hong Wang

REQUIRED AGREEMENTS:

Temporary Residential Use Covenant

THAT THE MAYOR AND CORPORATE OFFICER BE AUTHORIZED TO SIGN AND SEAL THE PRECEDING DOCUMENT AS IT RELATES TO 17-112958 BG.

CARRIED

7. 18-123805 BG

LEGAL:

Lot 246 District Lot 244 Group 1 New Westminster District Plan

48464

PID:

004-240-804

LOCATION:

12444 216 Street

OWNER:

Alex Chaidir

REQUIRED AGREEMENTS:

Secondary Suite Covenant

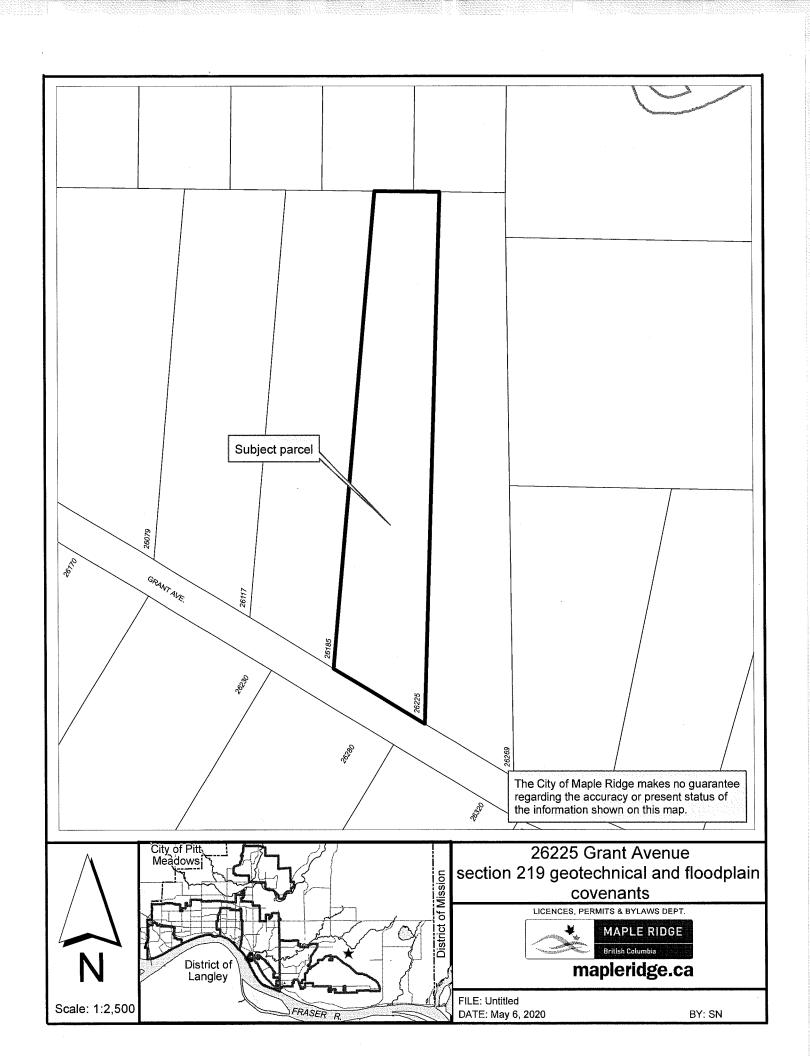
THAT THE MAYOR AND CORPORATE OFFICER BE AUTHORIZED TO SIGN AND SEAL THE PRECEDING DOCUMENT AS IT RELATES TO 18-123805 BG.

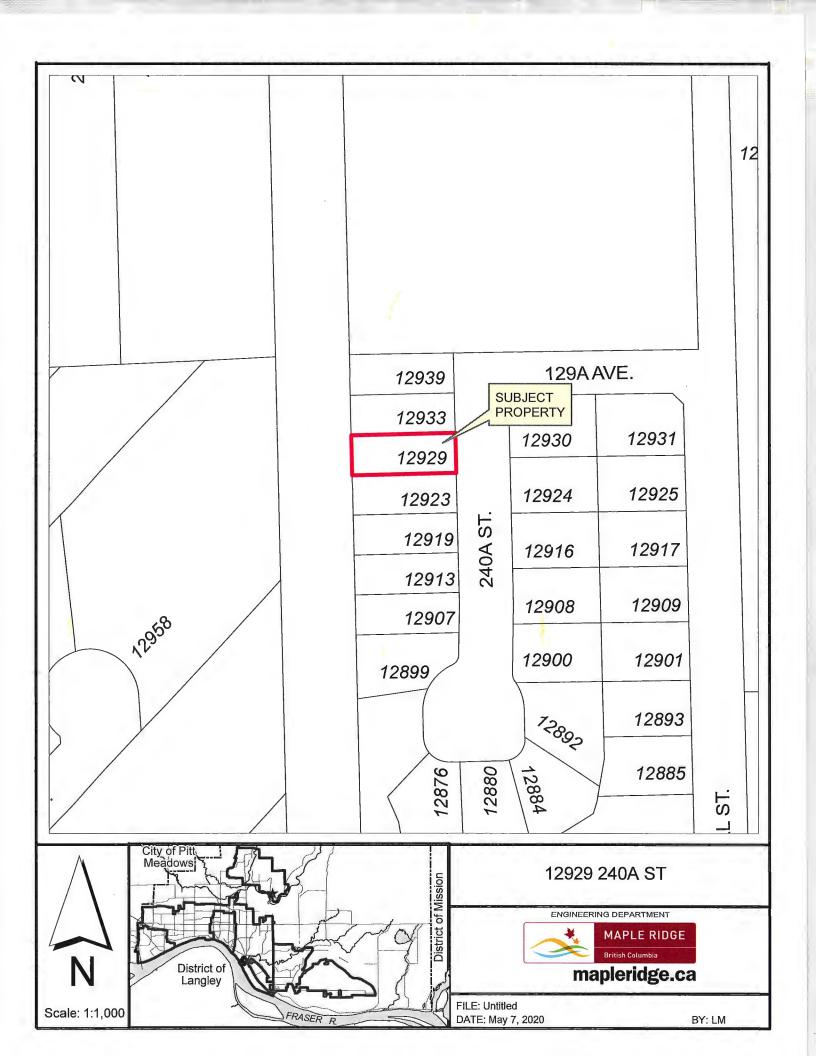
CARRIED

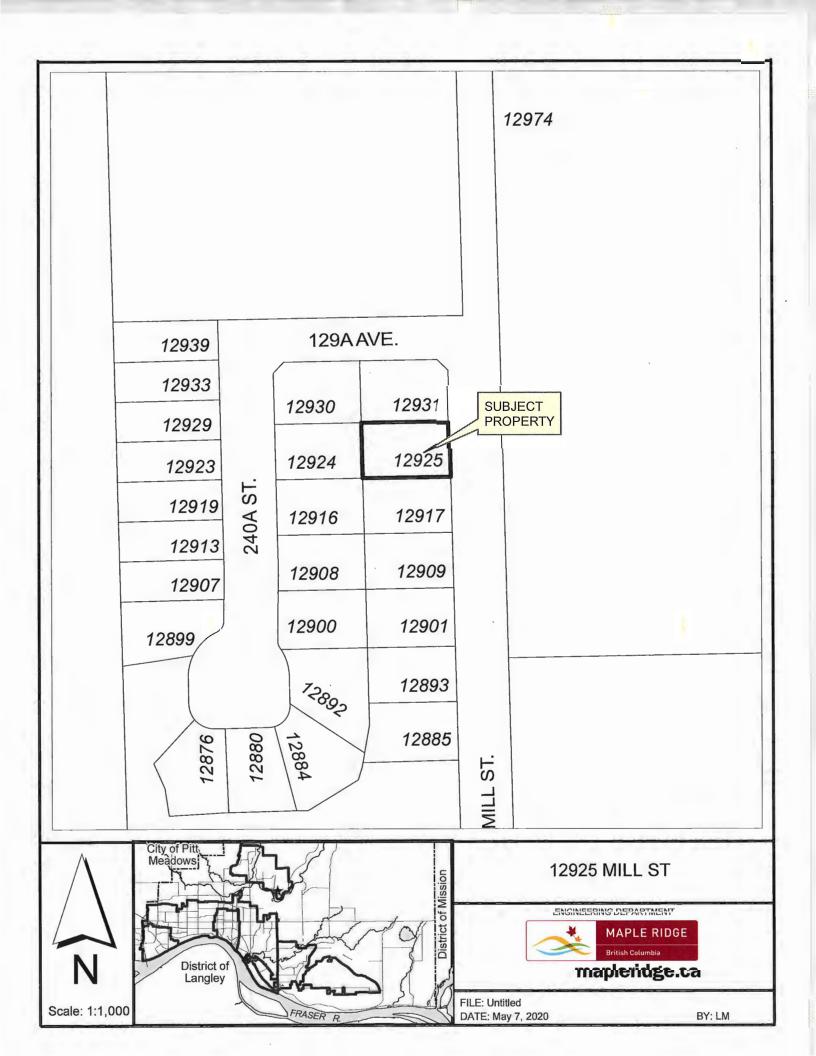
Michael Morden Mayor

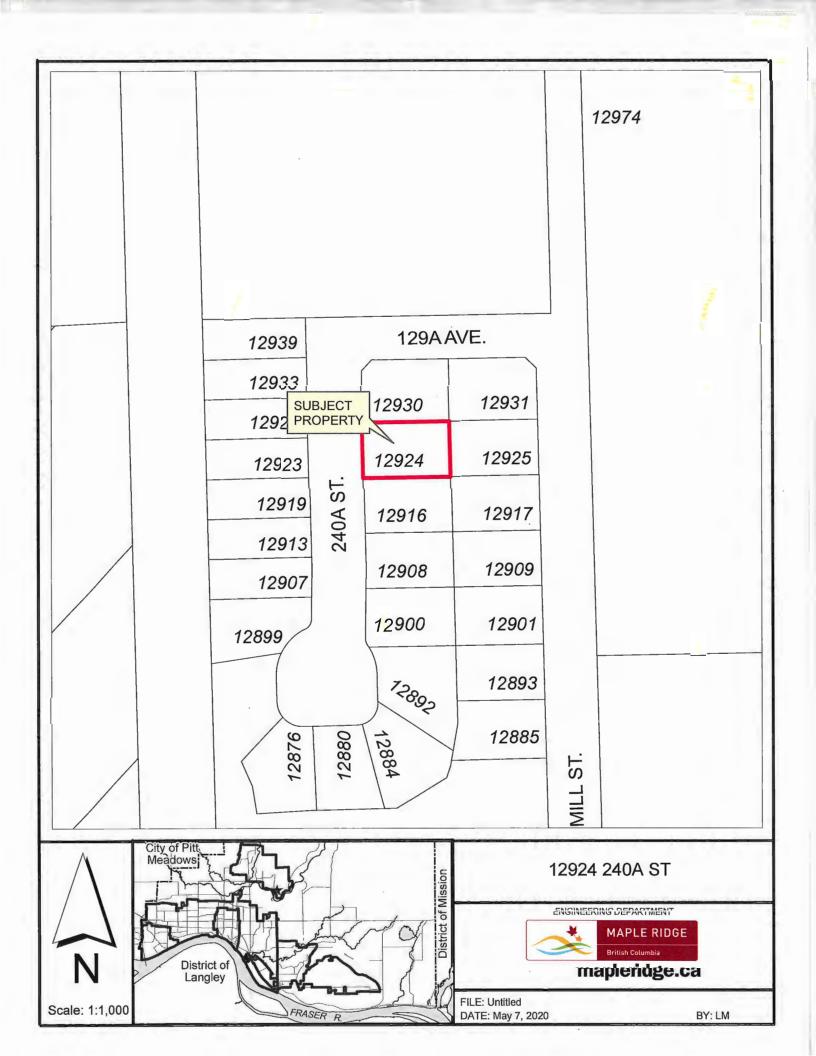
Chair

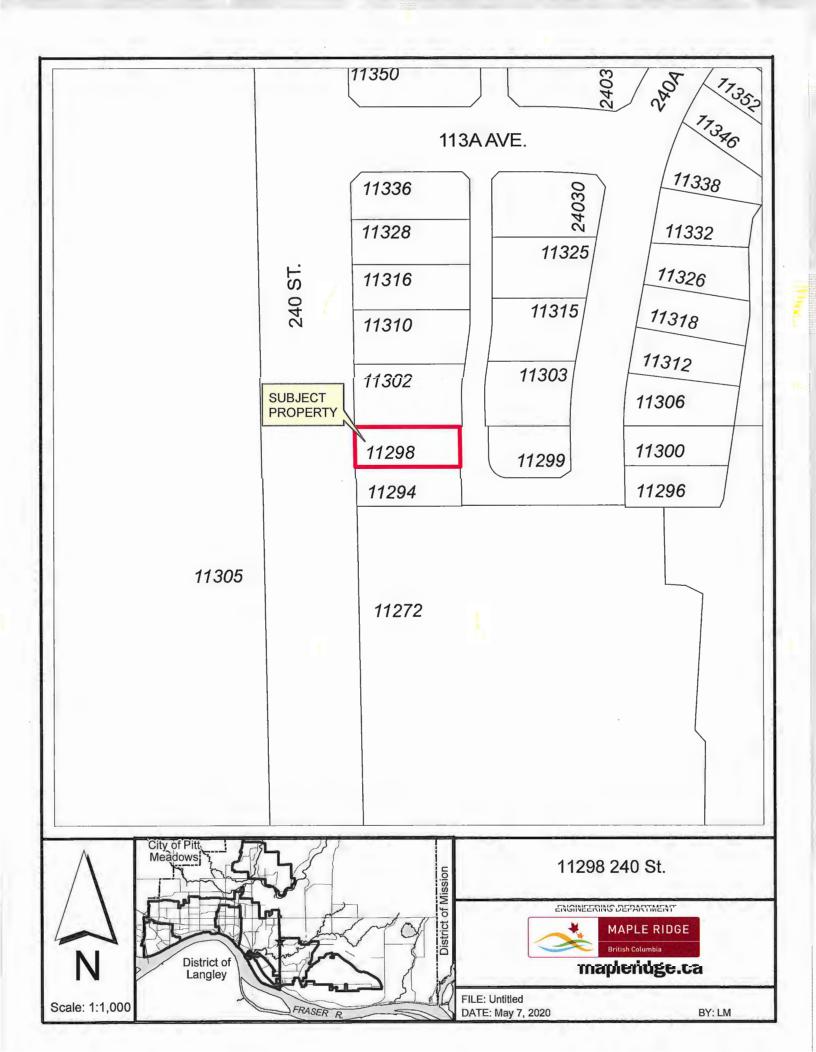
an, Chief Administrative Officer

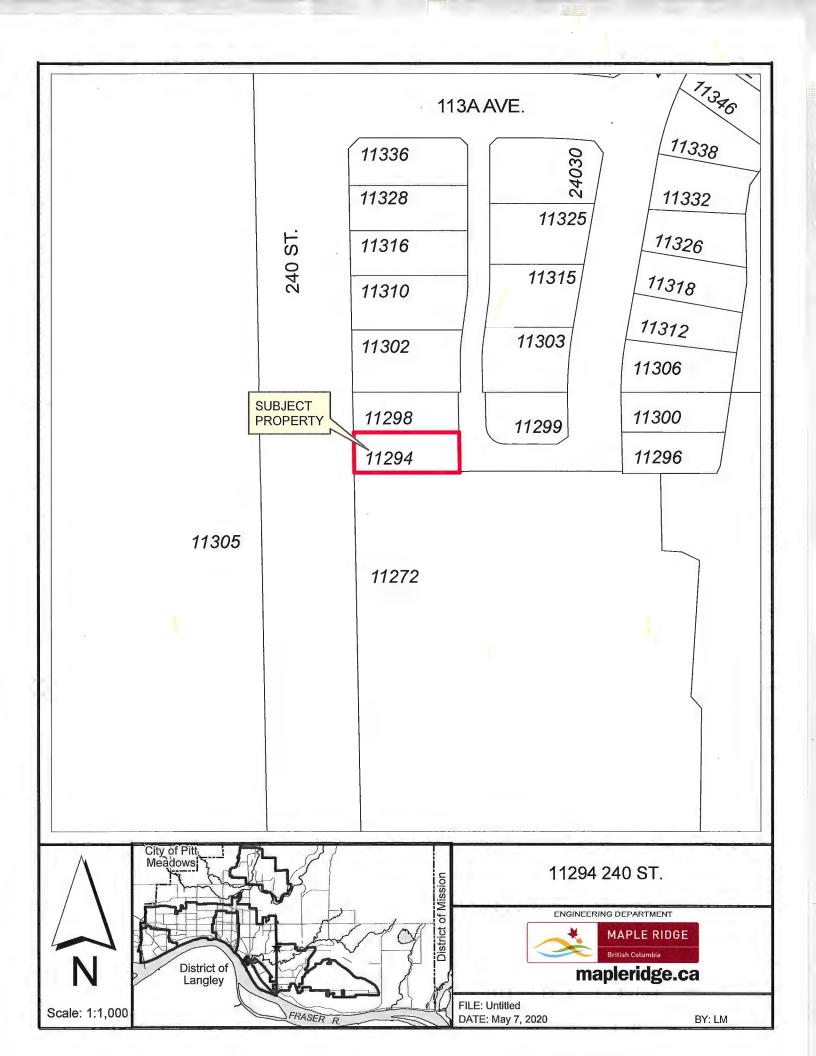


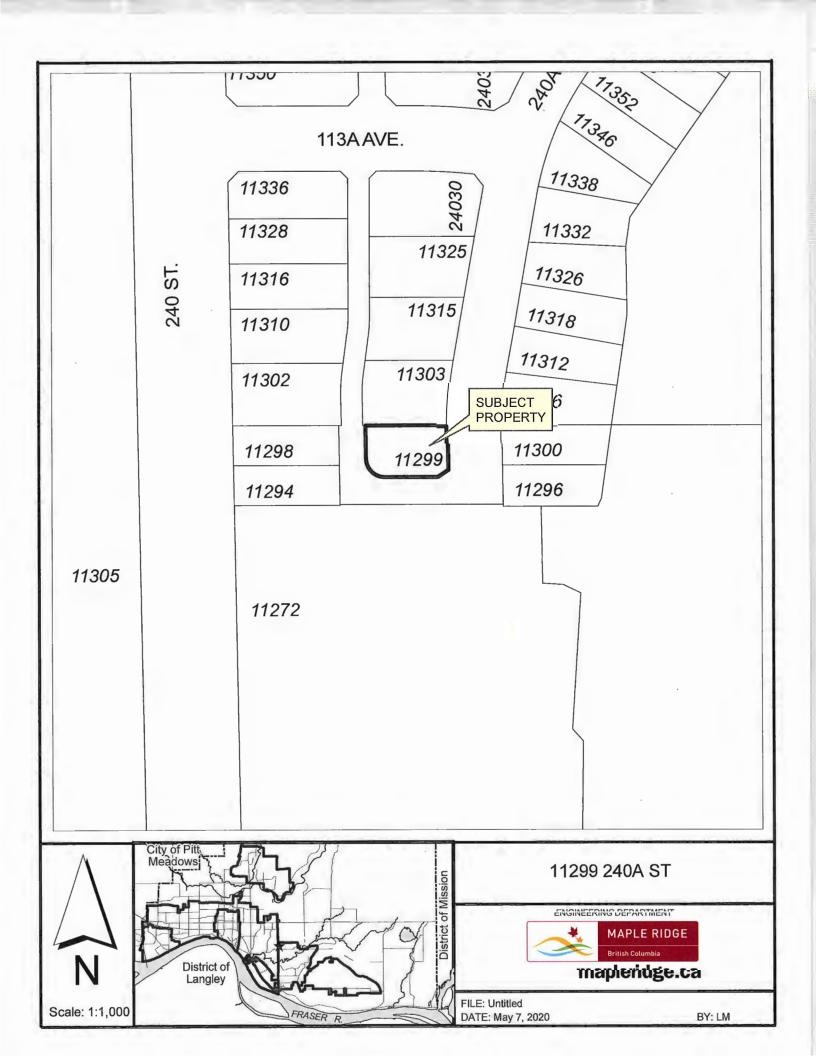


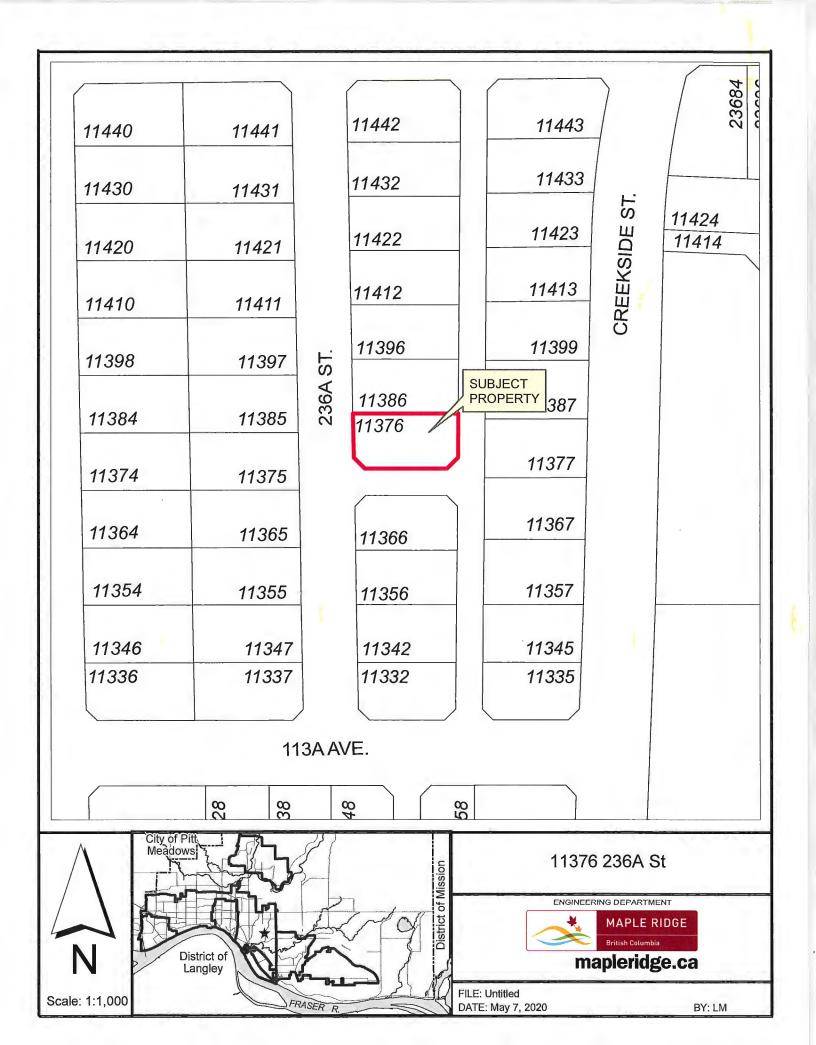


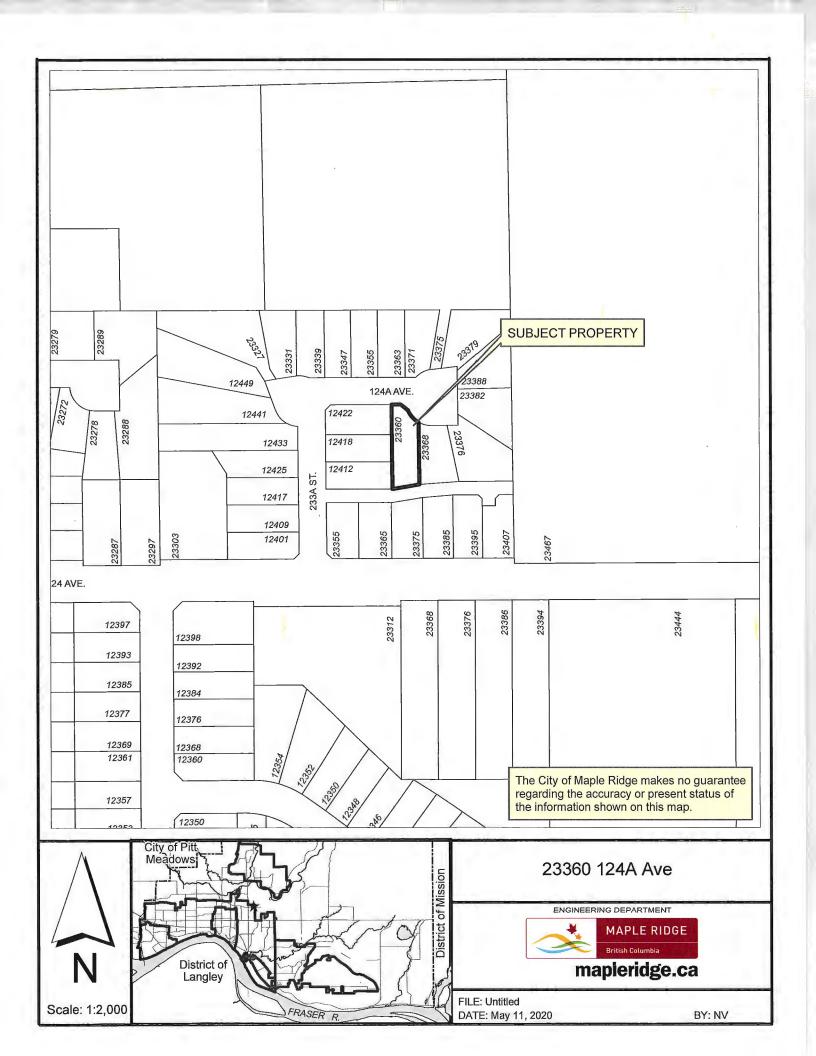


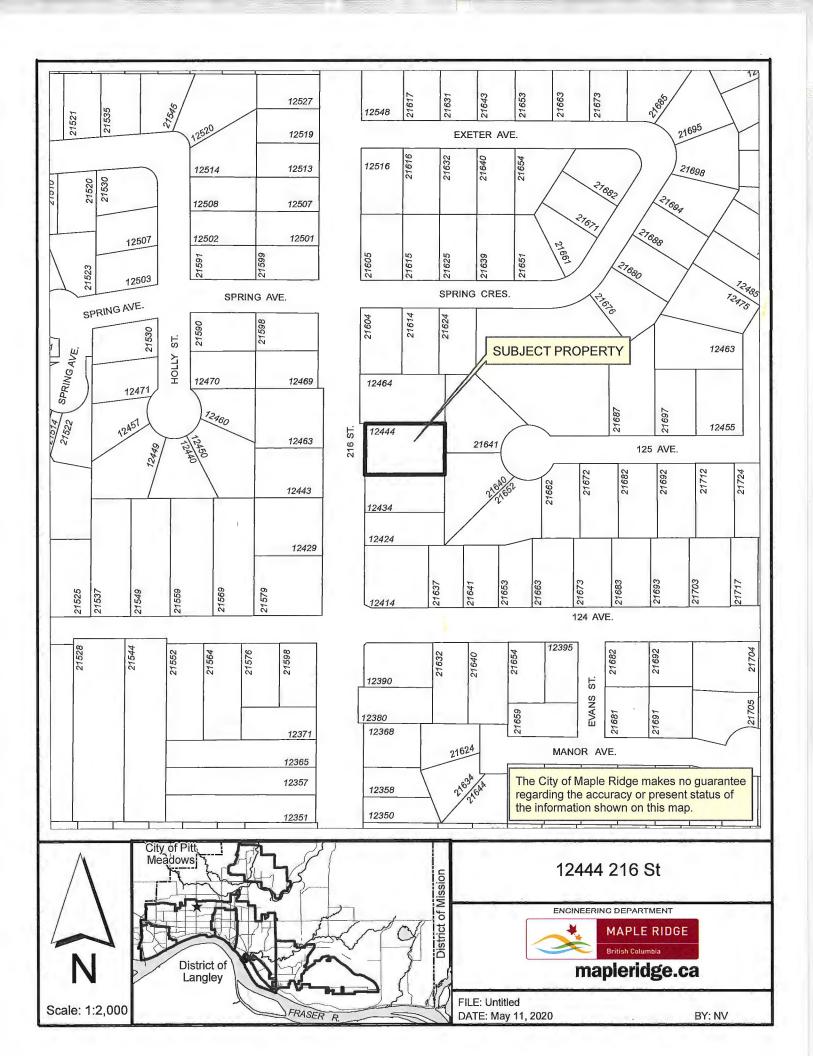












CITY OF MAPLE RIDGE DEVELOPMENT AGREEMENTS COMMITTEE

May 20, 2020 Mayor's Office

CIRCULATED TO:

Michael Morden, Mayor Chair

Al Horsman, Chief Administrative Officer

Member

Catherine Schmidt, Recording Secretary

1. 5245-20-B495

LEGAL:

Lot A District Lot 398 New Westminster District Plan EPP88989

PID:

030-758-734

LOCATION:

11703 Fraser Street

OWNER:

1122256 B.C. Ltd. (Trisha Firth)

REQUIRED AGREEMENTS:

Building Development Agreement

THAT THE MAYOR AND CORPORATE OFFICER BE AUTHORIZED TO SIGN AND SEAL THE PRECEDING DOCUMENT AS IT RELATES TO 5245-20-B495.

CARRIED

2. 20-108879 BG

LEGAL:

Lot 2 District Lot 245 Group 1 New Westminster District Plan

EPP79797

PID:

030-407-192

LOCATION:

12350 216 Street

OWNER:

Gurlal, Ravinder & Amit Rakhra

REQUIRED AGREEMENTS:

Secondary Suite Covenant

THAT THE MAYOR AND CORPORATE OFFICER BE AUTHORIZED TO SIGN AND SEAL THE PRECEDING DOCUMENT AS IT RELATES TO 20-108879 BG.

CARRIED

Development Agreements Committee May 20, 2020

3. 18-124999 BG

LEGAL:

Lot 5 Section 17 Township 12 New Westminster District Plan

EPP75839

PID:

030-435-889

LOCATION:

23056 Cliff Avenue

OWNER:

Butta Batth

REQUIRED AGREEMENTS:

Secondary Suite Covenant

THAT THE MAYOR AND CORPORATE OFFICER BE AUTHORIZED TO SIGN AND SEAL THE PRECEDING DOCUMENT AS IT RELATES TO 18-124999 BG.

CARRIED

4. 2018-301-RZ

LEGAL:

Lot 2 District Lot 248 Group 1 New Westminster District Plan 14302

PID:

009-934-014

LOCATION:

12294 Laity Street

OWNER:

Igbal and Amanjit Rai

REQUIRED AGREEMENTS:

Stormwater Management Covenant

THAT THE MAYOR AND CORPORATE OFFICER BE AUTHORIZED TO SIGN AND SEAL THE PRECEDING DOCUMENT AS IT RELATES TO 2018-301-RZ.

CARRIED

5. 18-110936 BG

LEGAL:

Lot 3 Section 16 Township 12 New Westminster District Plan

EPP62576

PID:

030-144-868

LOCATION:

11217 238 Street

OWNER:

No Complaint Construction Ltd.

REQUIRED AGREEMENTS:

Secondary Suite Covenant

THAT THE MAYOR AND CORPORATE OFFICER BE AUTHORIZED TO SIGN AND SEAL THE PRECEDING DOCUMENT AS IT RELATES TO 18-110936 BG.

CARRIED

6. 18-110829 BG

LEGAL:

Lot 8 Section 16 Township 12 New Westminster District Plan

EPP62576

PID:

030-144-914

LOCATION:

11247 238 Street

OWNER:

No Complaint Construction Ltd.

REQUIRED AGREEMENTS:

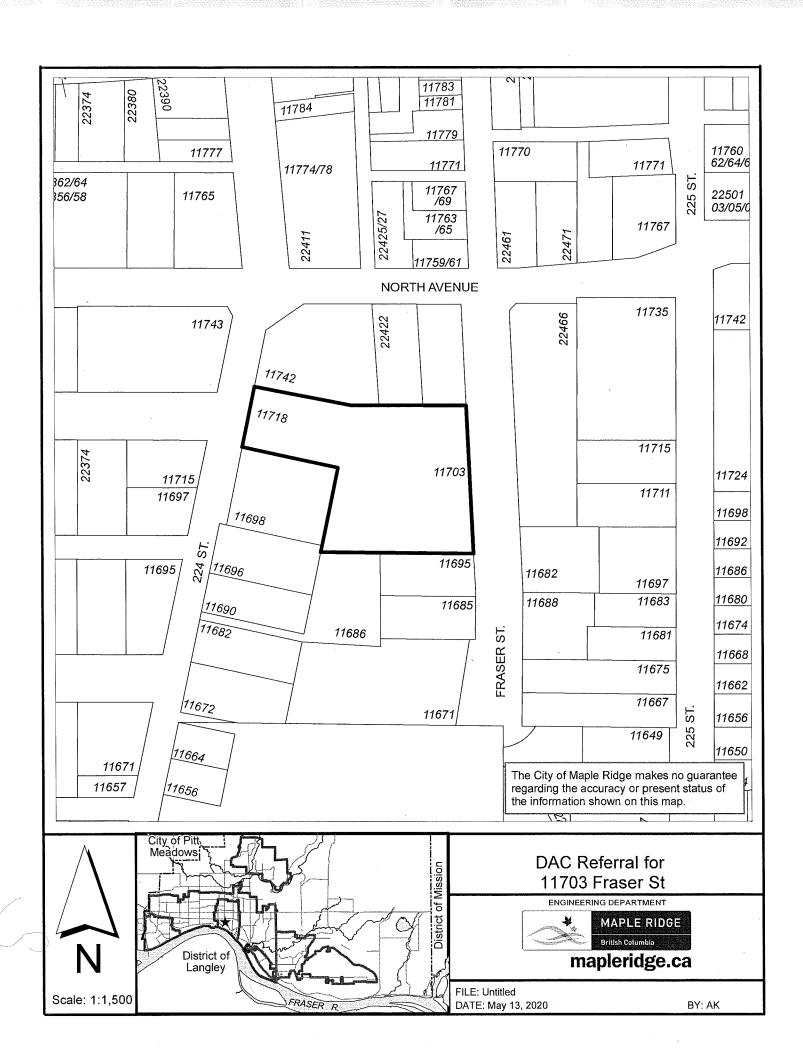
Secondary Suite Covenant

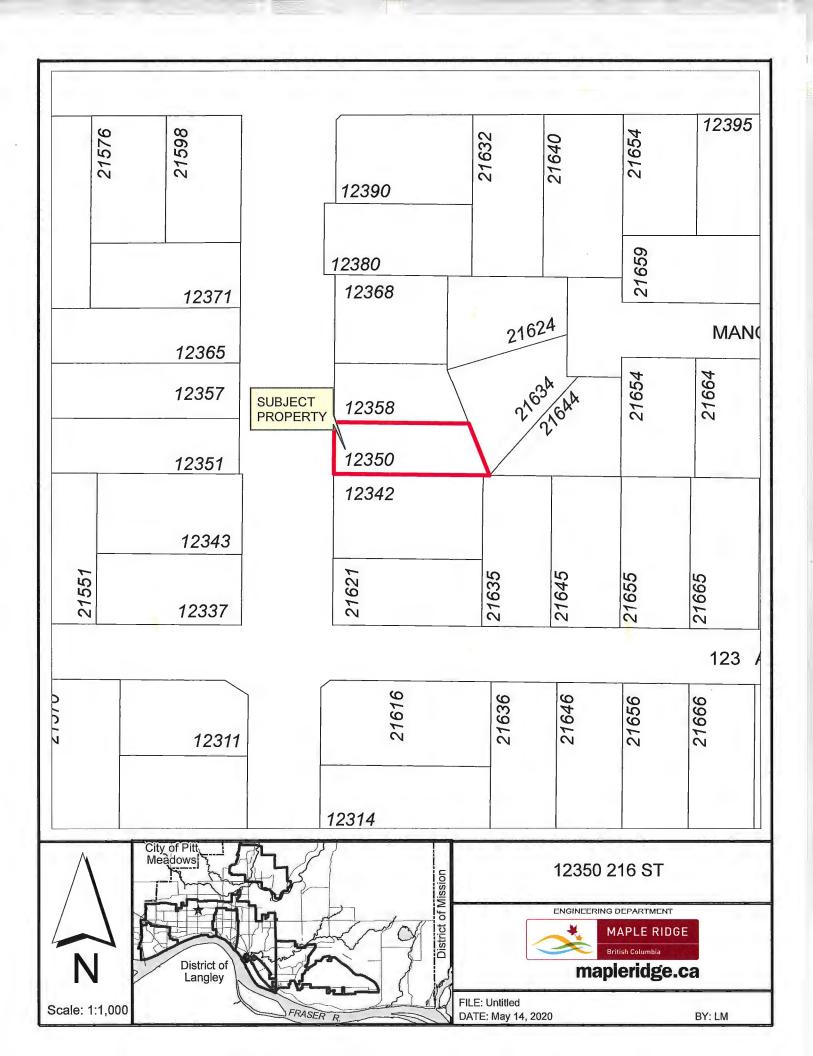
THAT THE MAYOR AND CORPORATE OFFICER BE AUTHORIZED TO SIGN AND SEAL THE PRECEDING DOCUMENT AS IT RELATES TO 18-110829 BG.

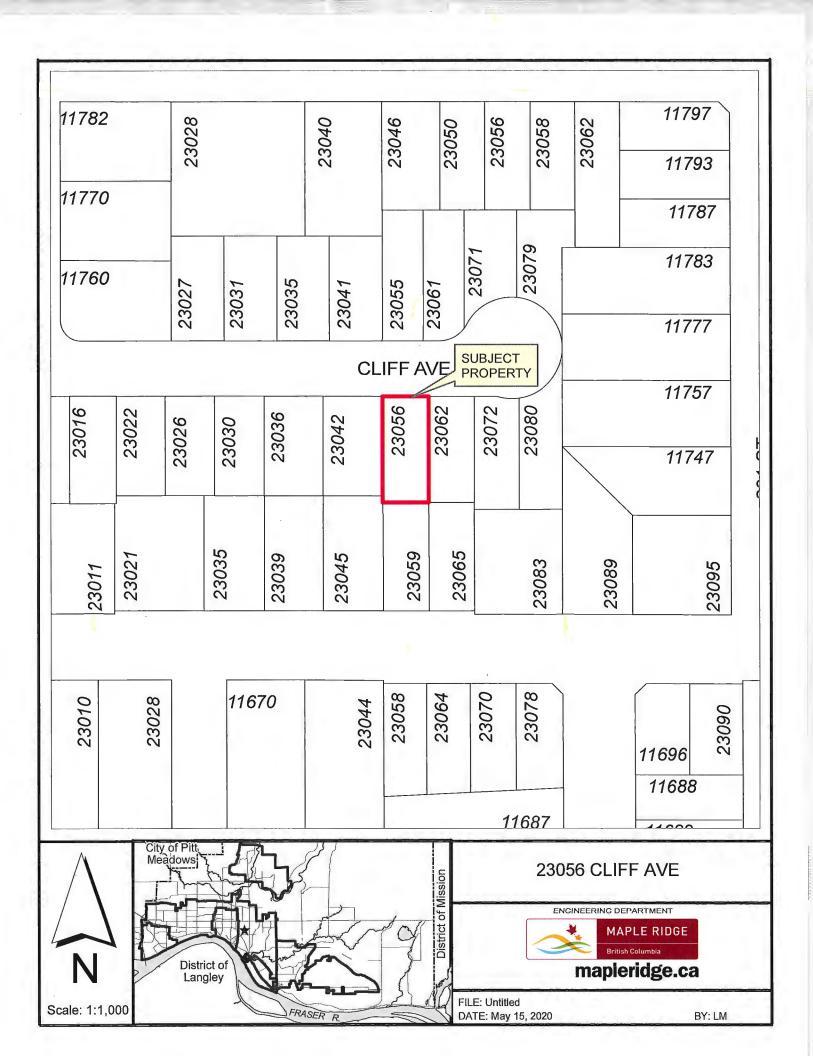
CARRIED

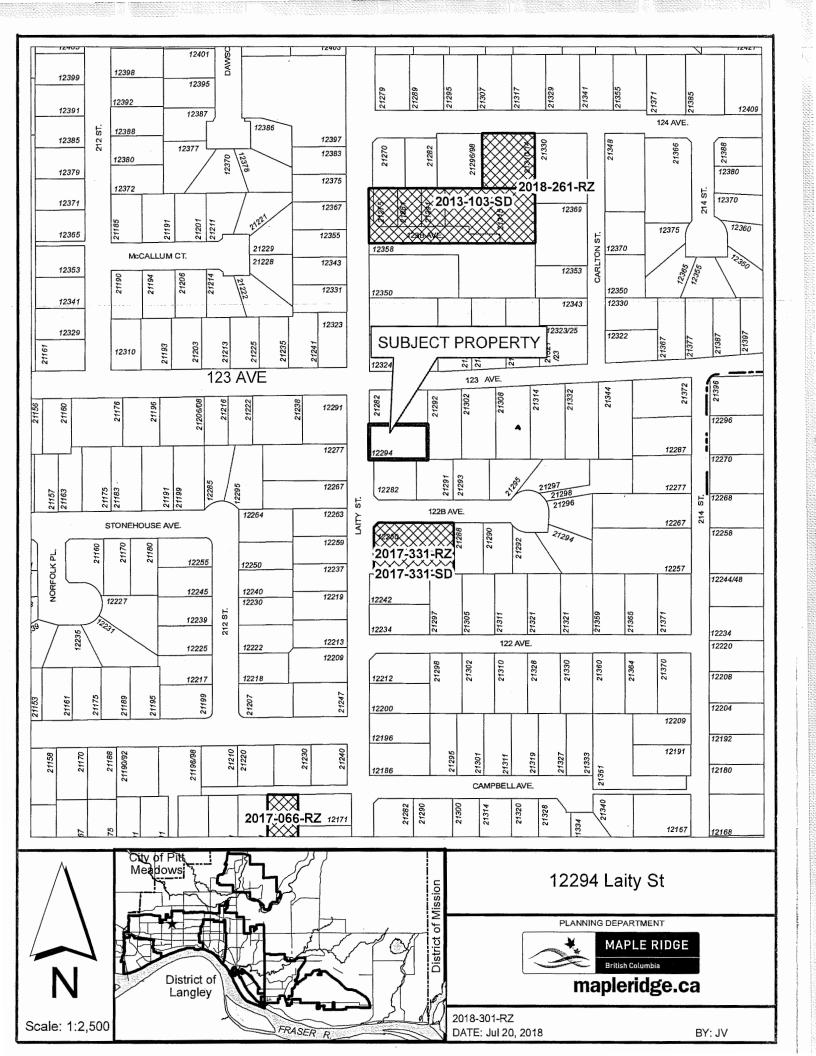
Michael Marden, Mayor Chair Al Horsman, Chief Administrative Officer

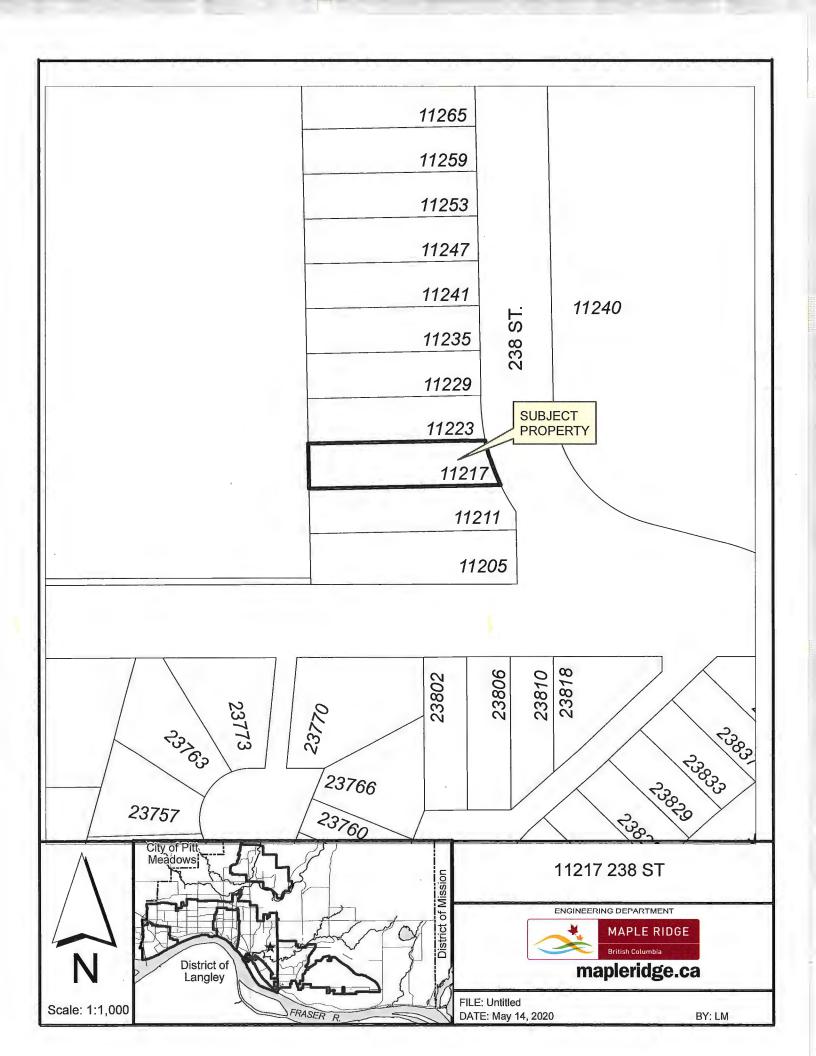
Member

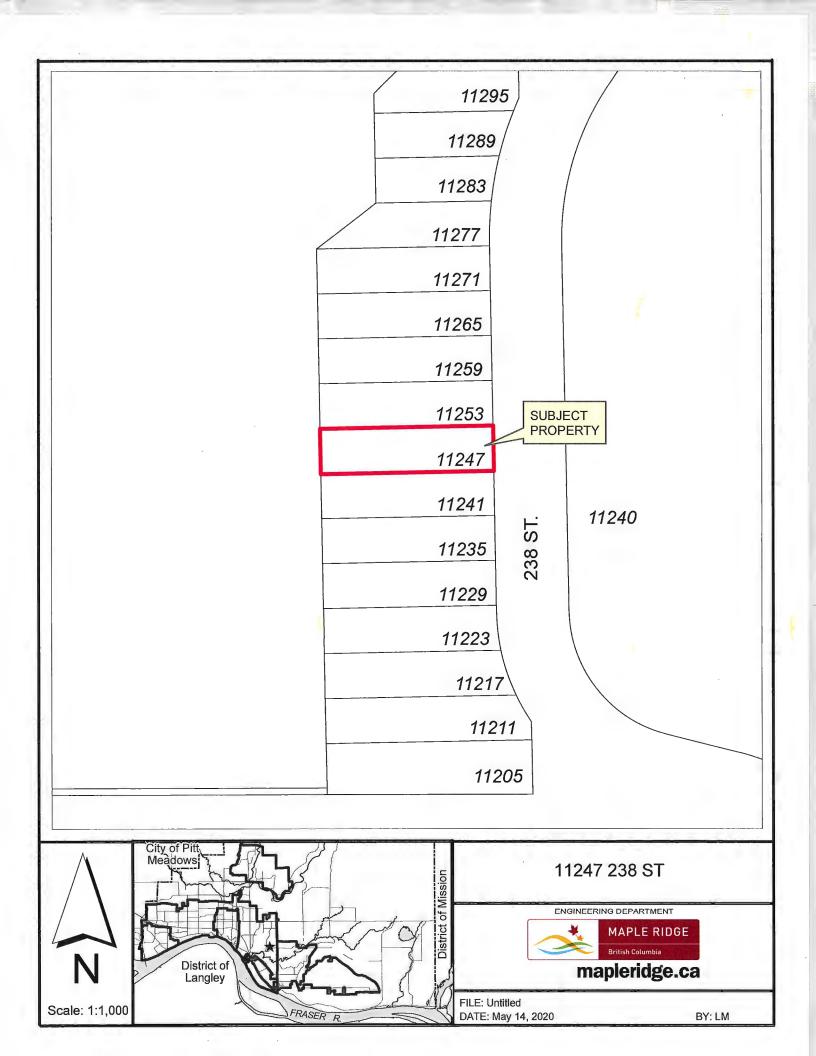












701.2 Minutes of Meetings of Committees and Commissions of Council



City of Maple Ridge Environmental Advisory Committee MEETING MINUTES

mapleridge.ca

The Minutes of the Regular Meeting of the Environmental Advisory Committee, held in the Blaney Room at Maple Ridge City Hall on March 11, 2020 at 7:00pm.

COMMITTEE MEMBERS PRESENT

Councillor Judy Dueck

Council Liaison

Bill Hardy, Chair

Member at Large

Dennis Kinsey

Member at Large

Gary Letts

Environmental Professional

Janice Jarvis

Environmental Professional

Jessie Lees, Vice Chair

Member at Large

Ross Davies

Member at Large

Simon Matthews

Member at Large

STAFF MEMBERS PRESENT

Rodney Stott

Staff Liaison / Environmental Planner

Erin Mark

Committee Clerk

1. CALL TO ORDER

APPROVAL OF THE AGENDA

R/2020-009

It was moved and seconded

That the March 11, 2020 Environmental Advisory Committee agenda be approved as circulated.

CARRIED

ADOPTION OF THE MINUTES

R/2020-010

It was moved and seconded

That the minutes of the Maple Ridge Environmental Advisory Committee meeting dated February 12, 2020 be adopted as circulated.

CARRIED

- 4. DELEGATIONS Nil
- QUESTION PERIOD Nil
- 6. NEW AND UNFINISHED BUSINESS Nil

7. LIAISON UPDATES

7.1. Staff Liaison

The staff liaison provided a verbal update regarding several ongoing items:

- The responses from the Tree Bylaw Survey will be going to Council at the end of March. The purpose of the survey was to look for efficiencies in the permitting process.
- The RFP for Green Infrastructure will be issued soon.

7.2. Council Liaison

Councillor Dueck provided a verbal update on Council's activities and answered questions from members.

8. SUBCOMMITTEE & TASK FORCE UPDATES

8.1. Green Infrastructure Subcommittee Overview

The Chair and staff liaison presented an overview of the Green Infrastructure Subcommittee and answered questions from the Committee. The Committee requested that further discussion on the Green Infrastructure deliverables occur at the next EAC meeting.

ROUNDTABLE

Members provided updates and reports on related environmental activities and events and asked questions to the staff and Council liaisons.

10. ADJOURNMENT - 8:46 PM

dy, Chair



City of Maple Ridge

TO:

His Worship Mayor Michael Morden

MEETING DATE:

May 26, 2020

and Members of Council

FILE NO:

2458100

FROM:

Chief Administrative Officer

MEETING:

Council

SUBJECT:

Disbursements for the month ended April 30, 2020

EXECUTIVE SUMMARY:

The disbursements summary for the past period is attached for information. All voucher payments are approved by the Chief Financial Officer or Corporate Controller. Expenditure details are available by request through the Finance Department.

RECOMMENDATION:

That the disbursements as listed below for the month ended April 30, 2020 be received for information only.

GENERAL \$ 15,785,095
PAYROLL \$ 1,794,129
PURCHASE CARD \$ 91,564

\$ 17,670,788

DISCUSSION:

a) Background Context:

The adoption of the Five Year Consolidated Financial Plan has appropriated funds and provided authorization for expenditures to deliver municipal services.

The disbursements are for expenditures that are provided in the Financial Plan Bylaw or subsequently approved through Council Resolution.

b) Citizen/Customer Implications:

The citizens of Maple Ridge are informed on a routine monthly basis of financial disbursements.

c) Business Plan/Financial Implications:

Highlights of larger items included in Financial Plan or Council Resolution

| • | Chandos Construction Ltd- Maple Ridge Leisure Centre upgrades | \$ 1,615,398 |
|---|--|-----------------|
| • | Double V Construction Ltd - Albion Community Centre | \$ 563,689 |
| • | Emergency Communications – Dispatch levy (2nd quarter) | \$ 288,686 |
| • | Lindsay Kenney Llp "In Trust" - Land acquisition | \$ 3,099,316 |
| • | Ridge Meadows Recycling Society - Monthly contract for recycling | \$ 243,286 |
| • | Turning Point - City server replacement | \$ 1,007,629 |
| • | Yellowridge Construction Ltd - Maple Ridge Fire Hall #4 | \$ 616,075 |

d) Policy Implications:

Corporate governance practice includes reporting the disbursements to Council monthly.

CONCLUSIONS:

The disbursements for the month ended April 30, 2020 have been reviewed and are in order.

Prepared by:

Trevor Hansvall Accounting Clerk 2

Reviewed by:

Trevor Thompson, BBA, CPA, CGA

Chief Financial Officer

Approved by:

Christina Crabtree

Acting General Manager Corporate Services

Concurrence: Al Horsman

Chief Administrative Officer

CITY OF MAPLE RIDGE MONTHLY DISBURSEMENTS - April 2020

| VENDOR NAME | DESCRIPTION OF PAYMENT | | AMOUNT |
|-------------------------------------|--|--------|-----------|
| Aecom Canada Ltd | National benchmarking initiative | | 19,656 |
| Aplin & Martin Consultants Ltd | 117 Ave corridor improvements | 1,833 | |
| | 132 Ave connector concept | 14,903 | 16,736 |
| Associated Engineering (BC) Ltd | 225 St forcemain upgrade | | 33,793 |
| Badger Daylighting Lp | Hydro-excavation - multiple locations | | 23,380 |
| BC Hydro | Electricity | | 171,892 |
| BC SPCA | Contract payment | | 33,924 |
| BD0 Canada Llp | 2019 financial statement audit | | 26,250 |
| Bell Mobility Inc | Bell cellphones & tablets (Feb & Mar) | | 22,050 |
| Braun Geotechnical Ltd | Maple Ridge Fire Hall #4 | 14,114 | |
| | Maple Ridge Secondary bleachers | 3,181 | 17,295 |
| Brenco Industries Ltd | Telosky Stadium & Fieldhouse | | 33,421 |
| CUPE Local 622 | Dues - pay periods 20/08 & 20/09 | | 33,026 |
| Cedar Crest Lands (BC) Ltd | Merkley Park - hammer & discus throw facility | | 177,547 |
| Chandos Construction Ltd | Maple Ridge Leisure Centre upgrades (holdback release) | | 1,615,398 |
| Charter Telecom Inc | Network switch upgrades (Ops Centre & Municipal Hall) | | 15,075 |
| Cobing Building Solutions | Maintenance: | | |
| | City Hall | 18,037 | |
| | Fire Halls | 2,320 | |
| | Leisure Centre | 40,152 | |
| | Operations | 1,797 | |
| | RCMP | 1,409 | 63,715 |
| Double V Construction Ltd | Albion Community Centre | | 563,689 |
| Emergency Communications | Dispatch levy (2nd quarter) | | 288,656 |
| Fastsigns | Leisure Centre graphics (Phase 2) | | 19,986 |
| Fred Surridge Ltd | Waterworks supplies | | 20,083 |
| GHD Limited C/O Th1021 | Asset management study | | 21,264 |
| Golden Ears Alarm Systems | Security maintenance | | 16,158 |
| Greater Vancouver Water District | Water consumption Jan 1 - Mar 3/20 | | 1,213,691 |
| Greater Vancouver Regional District | MFA debt payments | | 2,426,682 |
| Hallmark Facility Services Inc | Janitorial services & supplies: | | |
| | City Hall | 3,773 | |
| | Fire Halls | 4,890 | |
| | Library | 5,867 | |
| | Operations | 4,400 | |
| | Randy Herman Building | 5,138 | |
| | RCMP | 4,373 | |
| | Whonnock lake | 788 | 29,228 |
| Imprest Account Leisure Centre | Refunded programs - Leisure Centre | | 15,381 |
| Island Key Computer | Mobile inspection equipment | | 26,527 |
| Kerr Wood Leidal Associates | Storm water runoff review | | 15,916 |
| Lafarge Canada Inc | Roadworks material | | 22,973 |
| Lindsay Kenney Llp "In Trust" | Land acquisition | | 3,099,316 |
| Maclean Homes (Edge) Ltd | Security refund | | 100,000 |
| Manulife Financial | Employer/employee remittance | | 172,199 |
| | | | |

| VENDOR NAME | DESCRIPTION OF PAYMENT | | <u>AMOUNT</u> |
|--|---|---------|-----------------------|
| Maple Industries Ltd | Security refund | | 31,820 |
| Maple Ridge & PM Arts Council | Arts Centre contract | 57,493 | |
| | Program revenue (Feb & Mar) | 39,430 | 96,923 |
| Marathon Surfaces Inc | Synthetic lawn bowling surface replacement (holdback release) | | 27,174 |
| Microserve | Software licensing (Veeam & VMware VSphere) | | 44,574 |
| Ministry of Transportation | Haney Bypass improvements | | 80,713 |
| Municipal Pension Plan BC | Employer/employee remittance | | 488,298 |
| Paladin Technologies | Teleworker licenses & hardware | | 15,118 |
| Prime Traffic Solutions Ltd | Traffic control | | 17,151 |
| Ranger Construction | Renovations (front counter) | | 23,705 |
| Receiver General For Canada | Employer/employee remittance | | 913,415 |
| RG Arenas (Maple Ridge) Ltd | Additional ice rental | 54,230 | , |
| 1 (1 333) | Curling rink operating expenses (Feb & Mar) | 9,803 | |
| | Ice rental (Feb) | 63,471 | 127,503 |
| Ridge Meadows Seniors Society | Quarterly operating grant | | 54,330 |
| Ridge Meadows Recycling Society | Litter pick up | 2,299 | 04,000 |
| mage meadone hosyoning decicty | Monthly contract for recycling (Jan & Feb) | 243,286 | |
| | Toilet rebate program | 131 | |
| | Weekly bin rental | 524 | 246,239 |
| Sanscorp Products Ltd | Roadworks material | 524 | |
| Schoolhouse Products Inc | Leisure Centre lobby furniture | | 17,739 |
| Standard Electric BC Ltd | - | | 22,765 |
| | MRSS track lighting | | 45,778 |
| Stantec Consulting Ltd | 263 St water pump station replacement | | 37,268 |
| Stellar Power & Control Solutions | McNutt PRV electrical kiosk package | | 30,190 |
| Strata Plan LMS Commercial | Panorama strata fees | 04.070 | 17,749 |
| Streamline Fencing Ltd | Supply & install baseball dugouts (Albion) | 21,379 | |
| O | Supply & install player's shelters (Westview) | 27,615 | 48,994 |
| Streetwise Traffic Controllers | Traffic control | | 24,682 |
| Suncor Energy Products | Gasoline & diesel fuel | | 77,013 |
| The Get Go Inc | Video detection system | | 24,384 |
| Triahn Enterprises (2018) Ltd | McNutt PRV chamber replacement | | 78,578 |
| Turning Point | City server replacement | | 1,007,629 |
| Warrington PCI Management | Tower common costs | | 72,897 |
| Westridge Security Ltd | Community patrols | 1,693 | |
| | Static guard service | 15,453 | 17,146 |
| Willis Developments Inc | Security refund | | 192,708 |
| Workers Compensation Board BC | Employer/Employee remittance | | 229,289 |
| WSP Canada Inc | Royal Cr manhole overbuild | 13,653 | |
| | Silver Valley reservoir | 5,250 | 18,903 |
| Yellowridge Construction Ltd | Maple Ridge Fire Hall #4 | | 616,075 |
| Workers Compensation Board BC WSP Canada Inc | Employer/Employee remittance Royal Cr manhole overbuild Silver Valley reservoir | | |
| Disbursements In Excess \$15,000 Disbursements Under \$15,000 | | | 15,101,659 683,430 |
| Total Payee Disbursements | | | 15,785,095 |
| Payroll | PP20/08 & PP20/09 | | 1,794,129 |
| Purchase Cards - Payment | | | 91,564 |
| Total Disbursements April 2020 | | | 17,670,788 |

Bylaws

CITY OF MAPLE RIDGE BYLAW NO. 7430-2018

A Bylaw to amend the Official Community Plan Bylaw No. 7060-2014

WHEREAS, Section 477 of the Local Government Act provides that the Council may revise the Official Community Plan;

AND WHEREAS, it is deemed expedient to amend Schedule "A" to the Official Community Plan;

NOW THEREFORE, the Municipal Council of the City of Maple Ridge enacts as follows:

- This Bylaw may be cited for all purposes as "Maple Ridge Official Community Plan Amending Bylaw No. 7430-2018."
- Schedule "A", Chapter 10.3, Part VI, A Silver Valley, Figure 2 Land Use Plan and Figure 3A
 Blaney Hamlet are hereby amended for the parcel or tract of land and premises known and described as:

South Part Lot 9 Except: Parcel "A" (Reference Plan 10274), Block "A" Section 33 Township 12 New Westminster District Plan 2409 Being All That Portion Of Said Lot Lying To The South Of A Straight Line Drawn Parallel To And Perpendicularly Distant 200 Feet South From The North Boundary; and

Parcel "A" (Reference Plan 10274) South Part Lot 9, Block "A" Section 33, Township 12, New Westminster District Plan 2409

and outlined in heavy black line on Map No. 971, a copy of which is attached hereto and forms part of this bylaw, is hereby designated as shown.

3. Schedule "A", Chapter 10.3, Part VI, A – Silver Valley, Figure 4 – Trails / Open Space is hereby amended for the parcel or tract of land and premises known and described as:

South Part Lot 9 Except: Parcel "A" (Reference Plan 10274), Block "A" Section 33 Township 12 New Westminster District Plan 2409 Being All That Portion Of Said Lot Lying To The South Of A Straight Line Drawn Parallel To And Perpendicularly Distant 200 Feet South From The North Boundary; and

Parcel "A" (Reference Plan 10274) South Part Lot 9, Block "A" Section 33, Township 12, New Westminster District Plan 2409

and outlined in heavy black line on Map No. 972, a copy of which is attached hereto and forms part of this bylaw, is hereby designated as shown.

| 4. | Maple Ridge Official Community Plan amended accordingly. | Bylaw No.7060-2014, as amended, is he | ereb | | | |
|----|---|---------------------------------------|------|--|--|--|
| | READ a first time the 14 th day of April, 2020. READ a second time the 14 th day of April, 2020. | | | | | |
| | | | | | | |
| | PUBLIC HEARING held the 19th day of May, 2020. | | | | | |
| | READ a third time the day of | , 20 | | | | |
| | ADOPTED, the day of , 20 |) . | | | | |
| | | | | | | |
| | • | | | | | |
| | PRESIDING MEMBER | CORPORATE OFFICER | | | | |
| | | | | | | |

•

.



MAPLE RIDGE OFFICIAL COMMUNITY PLAN AMENDING

Bylaw No. 7430-2018

Map No. 971

Purpose: To Amend Figure 2 and Figure 3A of the Silver Valley Area Plan

From: Open Space, Medium Density Residential,

Low Density Residential and Eco Cluster

To: Medium/High Density Residential

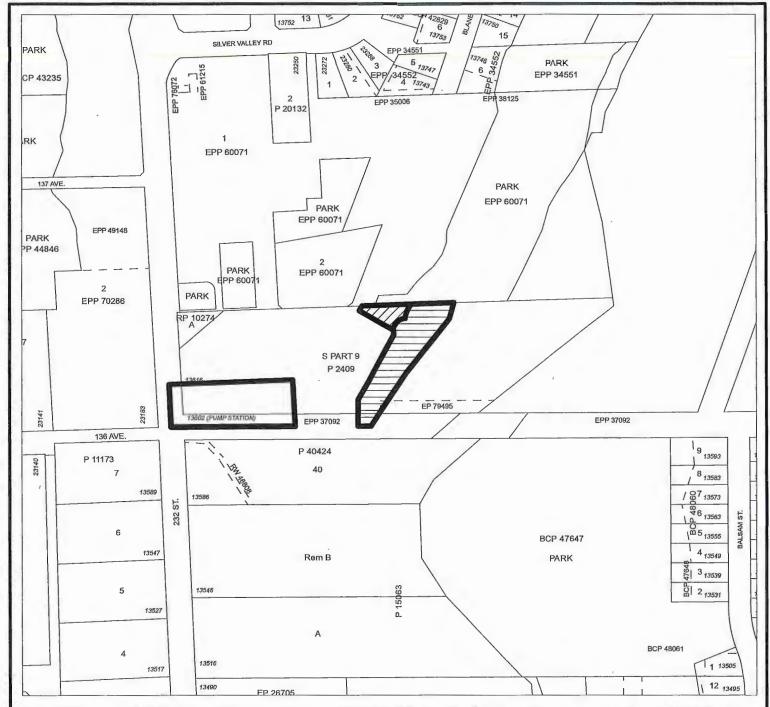
Medium Density Residential

Open Space









MAPLE RIDGE OFFICIAL COMMUNITY PLAN AMENDING

Bylaw No. 7430-2018

Map No. 972

Purpose: To Amend Figure 4 Trails/Open Space as shown

To Remove from Open Space
To Add To Open Space







CITY OF MAPLE RIDGE

BYLAW NO. 7431-2018

A Bylaw to amend Map "A" forming part of Zoning Bylaw No. 3510 - 1985 as amended

WHEREAS, it is deemed expedient to amend Maple Ridge Zoning Bylaw No. 3510 - 1985 as amended;

NOW THEREFORE, the Municipal Council of the City of Maple Ridge enacts as follows:

- 1. This Bylaw may be cited as "Maple Ridge Zone Amending Bylaw No. 7431-2018."
- 2. That parcels or tracts of land and premises known and described as:

South Part Lot 9 Except: Parcel "A" (Reference Plan 10274), Block "A" Section 33 Township 12 New Westminster District Plan 2409 Being All That Portion Of Said Lot Lying To The South Of A Straight Line Drawn Parallel To And Perpendicularly Distant 200 Feet South From The North Boundary; and

Parcel "A" (Reference Plan 10274) South Part Lot 9, Block "A" Section 33, Township 12, New Westminster District Plan 2409

and outlined in heavy black line on Map No. 1749 a copy of which is attached hereto and forms part of this Bylaw, are hereby rezoned to RST-SV (Street Townhouse – Silver Valley), R-2 (Urban Residential District), R-1 (Residential District), RS-1b (One Family Urban (Medium Density) Residential) and RS-1 (One Family Urban Residential).

3. Maple Ridge Zoning Bylaw No. 3510 - 1985 as amended and Map "A" attached thereto are hereby amended accordingly.

READ a first time the 27th day of February, 2018.

READ a second time the 14th day of April, 2020.

PUBLIC HEARING held the 19th day of May, 2020.

READ a third time the

day of

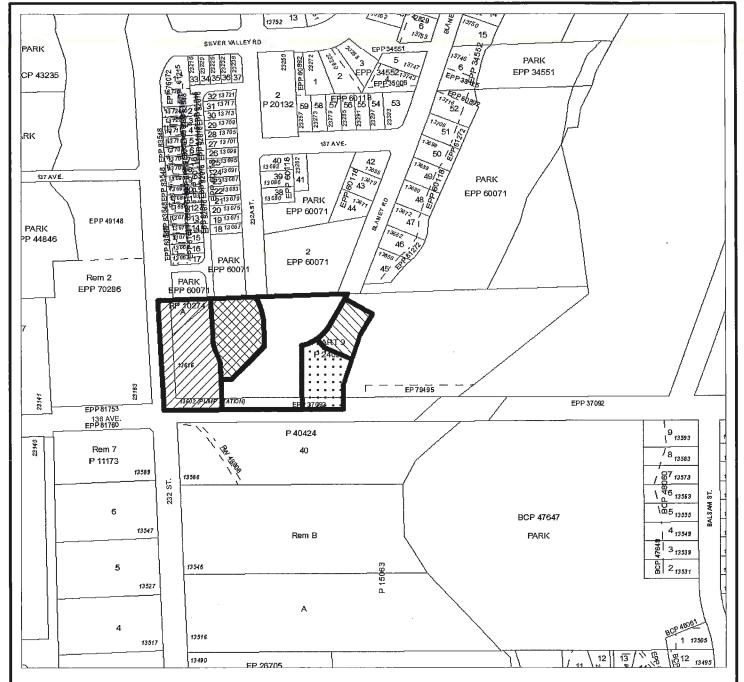
, 20

ADOPTED, the

day of

, 20

| PRESIDING MEMBER | CORPORATE OFFICER |
|------------------|-------------------|



MAPLE RIDGE ZONE AMENDING

Bylaw No. 7431-2018

Map No. 1749

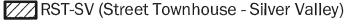
From:

RS-3 (One Family Rural Residential) To:

RS-1b (One Family Urban (Medium Density) Residential)

RS-1 (One Family Urban Residential) R-2 (Urban Residential District)

R-1 (Residential District)







CITY OF MAPLE RIDGE

BYLAW NO. 7631-2020

A Bylaw to amend the Official Community Plan

| WHEREAS, the Local Government Act empowers a local government to adopt or amend a | n |
|---|---|
| Official Community Plan; | |

AND WHEREAS, it is deemed desirable to amend Schedule "A" to the Official Community Plan;

NOW THEREFORE, the Municipal Council of the City of Maple Ridge, enacts as follows:

- 1. This Bylaw may be cited for all purposes as "Maple Ridge Official Community Plan Amending Bylaw No. 7631-2020".
- 2. That Section 10.4 Town Centre Area Plan, 3.3 Land Use Designations, Low-Rise Apartment policies be amended by adding to the existing policy 3-22 the following sentence:

In instances where it is demonstrated that shadowing, neighbourhood character, view obstruction, and other negative impacts are sufficiently mitigated, the height may be increased to six (6) storeys.

3. Maple Ridge Official Community Plan Bylaw No. 7060-2014 as amended is hereby amended accordingly.

READ A FIRST TIME the 14th day of April, 2020.

READ A SECOND TIME the 14th day of April, 2020.

PUBLIC HEARING HELD the 19th day of May, 2020.

READ A THIRD TIME the

day of

, 200.

ADOPTED, the

day of

, 200.

| PRESIDING MEMBER | CORPORATE OFFICER |
|------------------|-------------------|

BYLAW NO. 7563-2019

A Bylaw to amend Map "A" forming part of Zoning Bylaw No. 3510 - 1985 as amended

| WHEREAS, it is deemed expedient to amend | l Maple Ridge Z | Coning Bylaw No. 3 | 3510 - 19 | 985 as |
|--|-----------------|--------------------|-----------|--------|
| amended; | | | | |

NOW THEREFORE, the Municipal Council of the City of Maple Ridge enacts as follows:

- 1. This Bylaw may be cited as "Maple Ridge Zone Amending Bylaw No. 7563-2019."
- 2. That parcel or tract of land and premises known and described as:

Lot 4 District Lot 398 Group 1 New Westminster District Plan 8380

and outlined in heavy black line on Map No. 1803 a copy of which is attached hereto and forms part of this Bylaw, is hereby rezoned to RM-2 (Medium Density Apartment Residential District).

3. Maple Ridge Zoning Bylaw No. 3510 - 1985 as amended and Map "A" attached thereto are hereby amended accordingly.

READ a first time the 9th day of July, 2019.

READ a second time the 14th day of April, 2020.

PUBLIC HEARING held the 19th day of May, 2020.

READ a third time the

day of

, 20

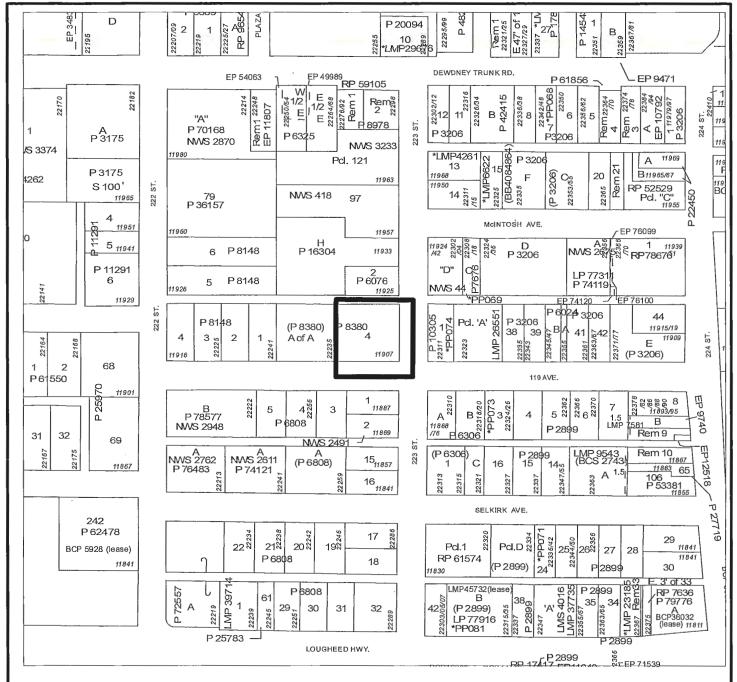
APPROVED by the Ministry of Transportation and Infrastructure this day of , 20

ADOPTED, the

day of

, 20

| PRESIDING MEMBER | CORPORATE OFFICER |
|------------------|-------------------|



MAPLE RIDGE ZONE AMENDING

Bylaw No. 7563-2019

Map No. 1803

From: RM-3 (High Density Apartment Residential District)

To: RM-2 (Medium Density Apartment Residential District)





BYLAW NO. 7505-2018

A Bylaw to amend Map "A" forming part of Zoning Bylaw No. 3510 - 1985 as amended

| WHEREAS, it is deemed expedient to amend Maple Ridge Zoning Bylaw No. 3510 - 198 | 5 as |
|--|------|
| amended; | |

NOW THEREFORE, the Municipal Council of the City of Maple Ridge enacts as follows:

- 1. This Bylaw may be cited as "Maple Ridge Zone Amending Bylaw No. 7505-2018."
- 2. That parcel or tract of land and premises known and described as:

Lot 119 District Lot 242 Group 1 New Westminster District Plan 47383

and outlined in heavy black line on Map No. 1779 a copy of which is attached hereto and forms part of this Bylaw, is hereby rezoned to R-4 (Single Detached (Infill) Urban Residential).

3. Maple Ridge Zoning Bylaw No. 3510 - 1985 as amended and Map "A" attached thereto are hereby amended accordingly.

READ a first time the 11th day of December, 2018.

READ a second time the 14th day of April, 2020.

PUBLIC HEARING held the 19th day of May, 2020.

READ a third time the

day of

.20

APPROVED by the Ministry of Transportation and Infrastructure this day of

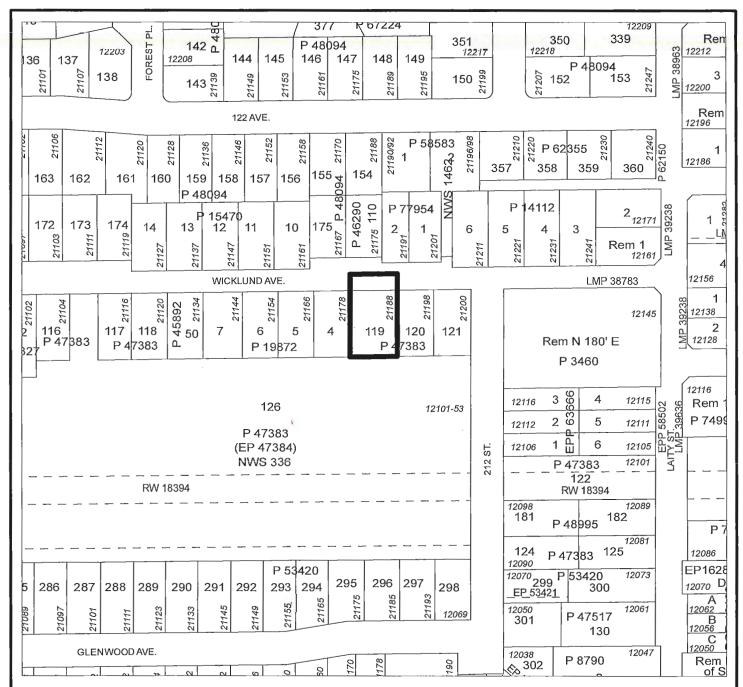
, 20

ADOPTED, the

day of

, 20

| PRESIDING MEMBER | CORPORATE OFFICER |
|------------------|-------------------|



MAPLE RIDGE ZONE AMENDING

Bylaw No.

7505-2018

Map No.

1779

From:

RS-1 (One Family Urban Residential)

To:

R-4 (Single Detached (Infill) Urban Residential)





BYLAW NO. 7445-2018

A Bylaw to amend Map "A" forming part of Zoning Bylaw No. 3510 - 1985 as amended

WHEREAS, it is deemed expedient to amend Maple Ridge Zoning Bylaw No. 3510 - 1985 as amended;

NOW THEREFORE, the Municipal Council of the City of Maple Ridge enacts as follows:

- 1. This Bylaw may be cited as "Maple Ridge Zone Amending Bylaw No. 7445-2018."
- 2. Those parcels or tracts of land and premises known and described as:

Lot 7 Section 20 Township 12 New Westminster District Plan 8081

Lot 6 Section 20 Township 12 New Westminster District Plan 8843

Lot 5 Section 20 Township 12 New Westminster District Plan 8843

and outlined in heavy black line on Map No. 1755 a copy of which is attached hereto and forms part of this Bylaw, are hereby rezoned to RM-2 (Medium Density Apartment Residential).

3. Maple Ridge Zoning Bylaw No. 3510 - 1985 as amended and Map "A" attached thereto are hereby amended accordingly.

READ a first time the 27th day of March, 2018.

READ a second time the 14th day of April, 2020.

PUBLIC HEARING held the 19th day of May, 2020.

READ a third time the

day of

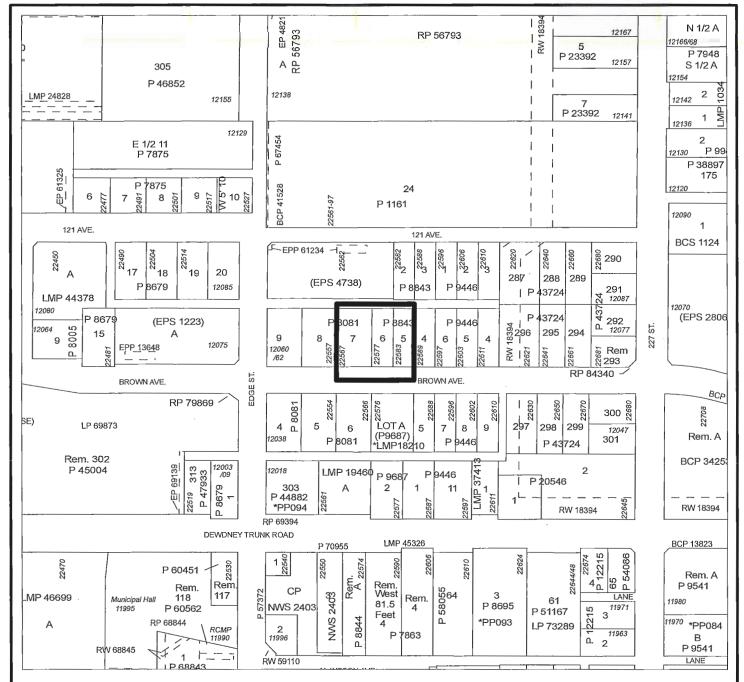
, 20

ADOPTED, the

day of

, 20

| PRESIDING MEMBER | CORPORATE OFFICER |
|------------------|-------------------|



MAPLE RIDGE ZONE AMENDING

Bylaw No. 7445-2018

Map No. 1755

From: RS-1 (One Family Urban Residential)

To: RM-2 (Medium Density Apartment Residential)





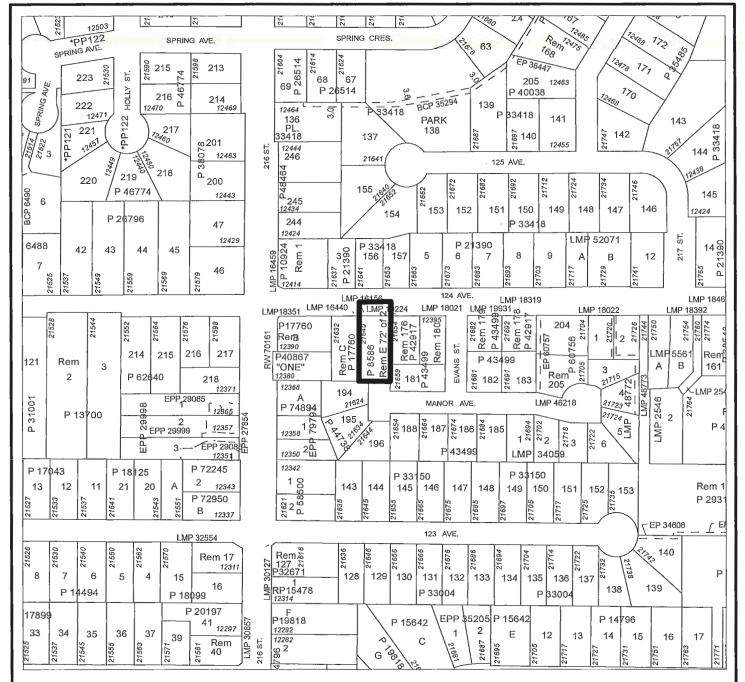
BYLAW NO. 7533-2019

A Bylaw to amend Map "A" forming part of Zoning Bylaw No. 3510 - 1985 as amended

| WHERI amend | EAS, it is deemed expedient to amend Maple Ridge Zoning Bylaw No. 3510 - 1985 as led; | | | |
|----------------|---|--|--|--|
| NOW T | NOW THEREFORE, the Municipal Council of the City of Maple Ridge enacts as follows: | | | |
| 1. | This Bylaw may be cited as "Maple Ridge Zone Amending Bylaw No. 7533-2019." | | | |
| 2. | That parcel or tract of land and premises known and described as: | | | |
| | East 72 feet Lot 2, Except Part in Plan LMP16156, District Lot 245 Group 1 New Westminster District Plan 8586 | | | |
| | and outlined in heavy black line on Map No. 1791 a copy of which is attached hereto and forms part of this Bylaw, is hereby rezoned to RT-2 (Ground Oriented Residential Infill). | | | |
| 3. | Maple Ridge Zoning Bylaw No. 3510 - 1985 as amended and Map "A" attached thereto are hereby amended accordingly. | | | |
| | READ a first time the 19 th day of March, 2019. | | | |
| | READ a second time the 14 th day of April, 2020. | | | |
| | PUBLIC HEARING held the 19th day of May, 2020. | | | |
| | READ a third time the day of , 20 | | | |
| | ADOPTED, the day of , 20 | | | |
| | | | | |

PRESIDING MEMBER

CORPORATE OFFICER



MAPLE RIDGE ZONE AMENDING

Bylaw No. 7533-2019

Map No. 1791

From: RS-1 (One Family Urban Residential

To: RT-2 (Ground Oriented Residential Infill)







City of Maple Ridge

TO:

His Worship Mayor Michael Morden

MEETING DATE:

May 26, 2020

and Members of Council

FILE NO:

2016-219-RZ

FROM:

Chief Administrative Officer

MEETING:

COUNCIL

SUBJECT:

Final Reading:

Zone Amending Bylaw No. 7261-2016

12258 228 Street

EXECUTIVE SUMMARY:

Zone Amending Bylaw No. 7261-2016 has been considered by Council and at Public Hearing and subsequently was granted third reading. The applicant has requested that final reading be granted. The purpose of the rezoning is to permit the subdivision into three single-family lots not less than 264 m² under the R-3 (Special Amenity Residential District) zone.

Council granted first reading for Zone Amending Bylaw No. 7261-2016 on July 26, 2016 and second reading on June 13, 2017. This application was presented at Public Hearing on July 18, 2017, and Council granted third reading on July 25, 2017. Council granted a six-month extension valid until July 25, 2019. Due to economic influences outside of the owner's control, the owner was not able to secure financing of the subdivision securities with a new appraisal. The owner also experienced delays due to the Covid-19 pandemic. As the application is now complete, staff recommend the rezoning application proceed to final reading so the subdivision can be finished.

RECOMMENDATION:

That Zone Amending Bylaw No. 7261-2016 be adopted.

DISCUSSION:

a) Background Context:

Council considered this rezoning application at a Public Hearing held on July 18, 2017. On July 25, 2017 Council granted Third Reading to Zone Amending Bylaw No. 7261-2016 with the stipulation that the following conditions be addressed:

Registration of a Rezoning Servicing Agreement as a Restrictive Covenant and receipt of the deposit of a security, as outlined in the Agreement;

The servicing conditions were revised. Requirements can therefore be fulfilled under a Subdivision Servicing Agreement, which will be covenanted and registered as a requirement for subdivision. A Rezoning Servicing Agreement is no longer required.

ii) In addition to the site profile, a disclosure statement must be submitted by a Professional Engineer advising whether there is any evidence of underground fuel storage tanks on the subject property. If so, a Stage 1 Site Investigation Report is required to ensure that the subject property is not a contaminated site.

A disclosure statement was received from the project's engineer. No evidence was found to require further investigation.

b) Additional Information:

A six-month extension was granted, with no additional conditions.

There is an accompanying Intensive Residential Development Permit 2016-219-DP for which a separate report for approval was presented at the Committee of the Whole meeting of May 19, 2020. There is also a Subdivision 2016-219-SD, for which a Preliminary Review Letter (PRL) was issued on October 10, 2018. A request was submitted and granted, to extend PRL requirements with another six months, valid until October 10, 2019.

Due to economic influences outside of the owner's control, however, the owner was not able to secure financial support towards the subdivision requirements and securities, until only a recent new appraisal was accepted.

It should be noted that certain timelines of development applications are bounded by the Development Procedures Bylaw No. 5879-1999, when the application is deemed inactive, as follows:

- Clause 11 states that a zone amending application will be closed 18 months following the date after third reading of the Zone Amending Bylaw, except where the applicant has applied for a bylaw extension and has received an extension in accordance with Clause 15.
- Clause 15 states that where an extension request and fees are submitted, a one-time six months extension may be granted at the discretion of the Director of Planning, or in that person's absence, the Manager of Development & Environmental Services.

The owner was forthcoming with information and feedback especially during the challenges of the current Covid-19 pandemic, and staff therefore does not consider the applications inactive. Staff is supportive of working with the owner by facilitating discretionary support of this development and adopting final reading.

2019-216-RZ Page 2 of 3

CONCLUSION:

As the applicant has met Council's conditions, it is recommended that Final Reading be given to Zone Amending Bylaw No. 7261-2016.

"Original signed by Mark McMullen"

for

Prepared by:

Therese Melser Planning Technician

"Original signed by Chuck Goddard"

Reviewed by:

Charles R. Goddard, BA, MA **Director of Planning**

"Original signed by Christine Carter"

Approved by:

Christine Carter, M.PL, MCIP, RPP **GM Planning & Development Services**

"Original signed by Al Horsman"

Concurrence: Al Horsman

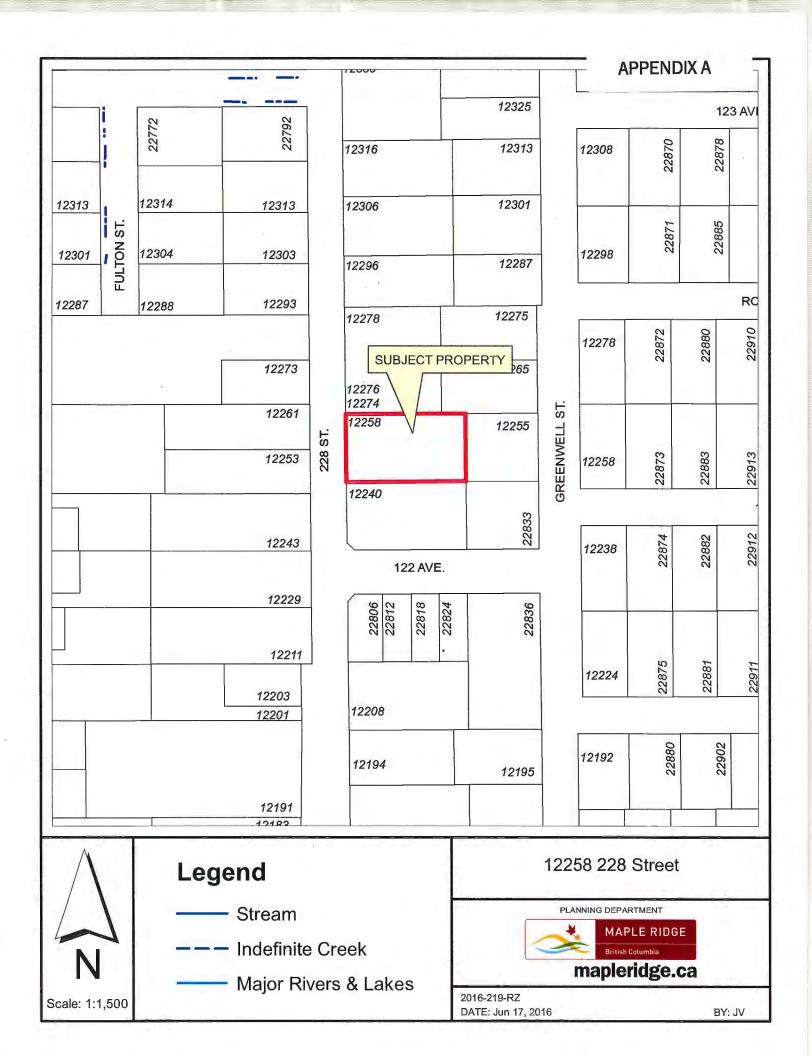
Chief Administrative Officer

The following appendices are attached hereto:

Appendix A - Subject Map

Appendix B - Bylaw No. 7261-2016

Appendix C – Subdivision Plan



BYLAW NO. 7261-2016

A Bylaw to amend Map "A" forming part of Zoning Bylaw No. 3510 - 1985 as amended

WHEREAS, it is deemed expedient to amend Maple Ridge Zoning Bylaw No. 3510 - 1985 as amended;

NOW THEREFORE, the Municipal Council of the City of Maple Ridge enacts as follows:

- 1. This Bylaw may be cited as "Maple Ridge Zone Amending Bylaw No. 7261-2016."
- 2. That parcel or tract of land and premises known and described as:
 - Lot 4 Section 20 Township 12 New Westminster District Plan 13667
 - and outlined in heavy black line on Map No. 1684 a copy of which is attached hereto and forms part of this Bylaw, is hereby rezoned to R-3 (Special Amenity Residential District).
- 3. Maple Ridge Zoning Bylaw No. 3510 1985 as amended and Map "A" attached thereto are hereby amended accordingly.

READ a first time the 26th day of July, 2016.

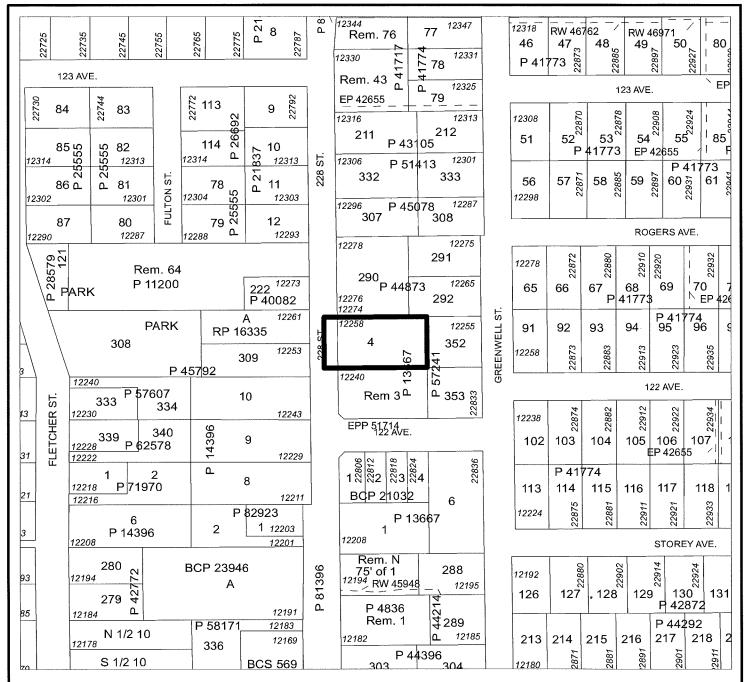
READ a second time the 13th day of June, 2017.

PUBLIC HEARING held the 18th day of July, 2017.

READ a third time the 25th day of July, 2017.

ADOPTED the day of , 20

| PRESIDING MEMBER | CORPORATE OFFICER |
|------------------|-------------------|



MAPLE RIDGE ZONE AMENDING

Bylaw No. 7261-2016

Map No. 1684

From: RS-1 (One Family Urban Residential)

To: R-3 (Special Amenity Residential District)





Terra Pacific Land Surveying Ltd



mapleridge.ca

City of Maple Ridge

TO:

His Worship Mayor Michael Morden

MEETING DATE:

May 26, 2020

FROM:

and Members of Council

FILE NO:

2018-301-RZ

Chief Administrative Officer

MEETING:

COUNCIL

SUBJECT:

Final Reading

Zone Amending Bylaw No. 7486-2018

12294 Laity Street

EXECUTIVE SUMMARY:

Zone Amending Bylaw No. 7486-2018 for the subject property, located at 12294 Laity Street (see Appendix A), has been considered by Council. Public Hearing was held and subsequently the Zone Amending Bylaw was granted third reading. The applicant has requested that final reading be granted.

Council granted first reading for Zone Amending Bylaw No. 7486-2018 on September 18, 2018 and second reading on April 23, 2019. This application was presented at Public Hearing on May 21, 2019, and Council granted third reading on May 28, 2019 (see Appendix B).

The purpose of the rezoning to the R-1 (Residential District) zone is to permit subdivision into two single family residential lots not less than 371 m² (3,993 ft²) (see Appendix C).

RECOMMENDATION:

That Zone Amending Bylaw No. 7486-2018 be adopted.

DISCUSSION:

a) Background Context:

Council considered this rezoning application at a Public Hearing held on May 21, 2019. On May 28, 2019, Council granted third reading to Zone Amending Bylaw No. 7486-2018 with the stipulation that the following conditions be addressed:

- Road dedication on Laity Street as required;
 Road dedication on Laity Street has been provided.
- ii) Registration of a Restrictive Covenant for Stormwater Management; A Restrictive Covenant for Stormwater Management has been submitted for registration on title, as per the 'Letter of Undertaking'.
- iii) Removal of existing buildings; The building has been removed.
- iv) In addition to the site profile, a disclosure statement must be submitted by a Professional Engineer advising whether there is any evidence of underground fuel storage tanks on the

<u>1007</u>

subject property. If so, a Stage 1 Site Investigation Report is required to ensure that the subject property is not a contaminated site;

A disclosure statement has been provided and indicates that no underground fuel storage tanks exist on the subject property.

That a voluntary contribution, in the amount of \$5,100.00 be provided in keeping with the V) Council Policy with regard to Community Amenity Contributions; A voluntary contribution, in the amount of \$5,100.00, has been provided.

CONCLUSION:

As the applicant has met Council's conditions, it is recommended that final reading be given to Zone Amending Bylaw No. 7486-2018.

"Original signed by Mark McMullen"

for

Prepared by:

Adam Rieu Planner 1

"Original signed by Chuck Goddard"

Reviewed by:

Charles R. Goddard, BA, MA

Director of Planning

"Original signed by Christine Carter"

Approved by:

Christine Carter, M.PL, MCIP, RPP GM Planning & Development Services

"Original signed by Al Horsman"

Concurrence: Al Horsman

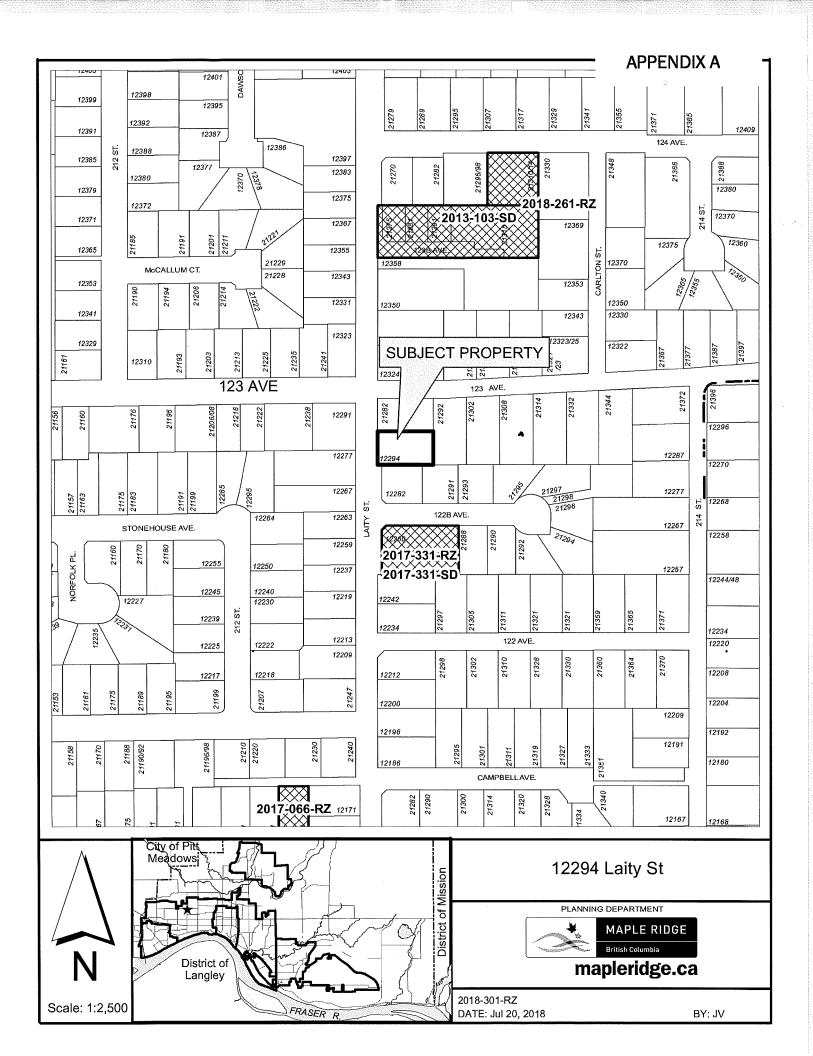
Chief Administrative Officer

The following appendices are attached hereto:

Appendix A - Subject Map

Appendix B - Zone Amending Bylaw No. 7486-2018

Appendix C - Subdivision Plan



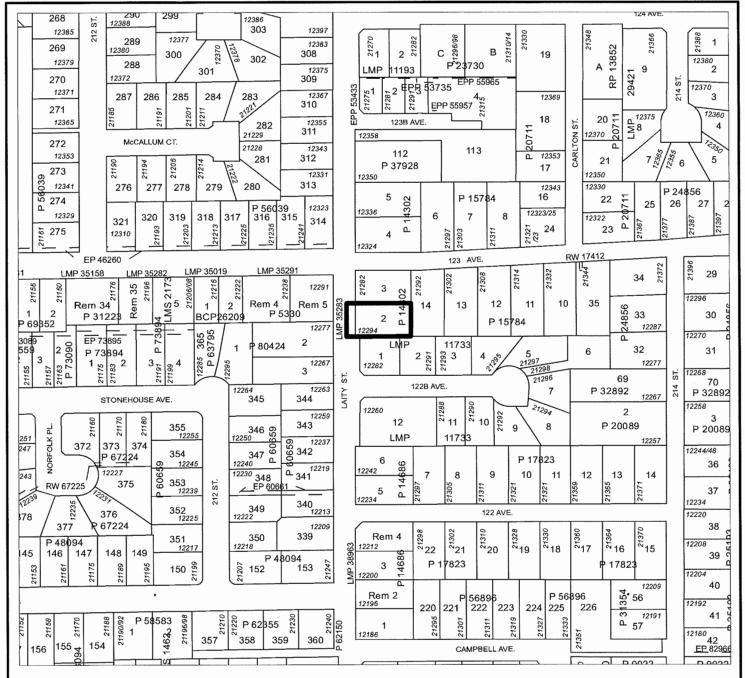
CITY OF MAPLE RIDGE BYLAW NO. 7486-2018

A Bylaw to amend Map "A" forming part of Zoning Bylaw No. 3510 - 1985 as amended

| WHER amend | EAS, it is deemed expedient to amend Maple Ridge Zoning Bylaw No. 3510 - 1985 as led; | | |
|--|--|--|--|
| NOW THEREFORE, the Municipal Council of the City of Maple Ridge enacts as follows: | | | |
| 1. | This Bylaw may be cited as "Maple Ridge Zone Amending Bylaw No. 7486-2018." | | |
| 2. | That parcel or tract of land and premises known and described as: | | |
| | Lot 2 District Lot 248 Group 1 New Westminster District Plan 14302 | | |
| | and outlined in heavy black line on Map No. 1770 a copy of which is attached hereto and forms part of this Bylaw, is hereby rezoned to R-1 (Residential District). | | |
| 3. | Maple Ridge Zoning Bylaw No. 3510 – 1985, as amended and Map "A" attached thereto are hereby amended accordingly. | | |
| | READ a first time the 18 th day of September, 2018. | | |
| | READ a second time the 23 rd day of April, 2019. | | |
| | PUBLIC HEARING held the 21st day of May, 2019. | | |
| | READ a third time the 28 th day of May, 2019. | | |
| | ADOPTED, the day of , 20 | | |

PRESIDING MEMBER

CORPORATE OFFICER



MAPLE RIDGE ZONE AMENDING

Bylaw No. 7486-2018

Map No. 1770

From: RS-1 (One Family Urban Residential)

To: R-1 (Residential District)





BYLAW NO.7643-2020

A bylaw to impose rates for the payment of dyke maintenance costs in Albion Dyking District

WHEREAS, the Council of the City of Maple Ridge, acting as Receiver for the Albion Dyking District, must by bylaw establish a tax rate bylaw for the Albion Dyking District to impose rates for the payment of dyke maintenance, improvements, equipment repair and related costs;

NOW THEREFORE, the Council of the City of Maple Ridge enacts as follows:

- 1. This Bylaw may be cited for all purposes as "Maple Ridge 2020 Albion Dyking District Tax Rates Bylaw No. 7643-2020".
- 2. The following rates are hereby imposed and levied for those lands within the boundaries of Albion Dyking District:
 - (a) a rate of \$1.4957 per \$1,000 of assessment of land and improvements in all categories.
- 3. If any section, subsection, clause or other part of this Bylaw is for any reason held to be invalid by the decision of a court of competent jurisdiction, such decision will not affect the validity of the remaining portions of this Bylaw.

| PRESIDING MEMBER | CORPORATE OFFICER | | |
|--|--|--|--|
| | | | |
| ADOPTED, the day of, 2020. | | | |
| READ a third time the 12 th day of May, 2020. | | | |
| READ a second time the 12 th day of May, 2020. | READ a second time the 12 th day of May, 2020. | | |
| READ a first time the 12 th day of May, 2020. | | | |

BYLAW NO. 7644-2020

A bylaw to impose rates for the payment of dyke maintenance costs in Maple Ridge Road 13 Dyking

District

WHEREAS, the Council of the City of Maple Ridge, acting on behalf of the Trustees for Maple Ridge Road 13 Dyking District, must establish a tax rate bylaw for the Road 13 Dyking District, to impose rates for the payment of dyke maintenance, improvements, equipment repair and related costs;

NOW THEREFORE, the Council of the City of Maple Ridge enacts as follows:

- This Bylaw may be cited for all purposes as "Maple Ridge 2020 Road 13 Dyking District Tax Rates Bylaw No. 7644-2020."
- 2. The following rates are hereby imposed and levied for those lands within the boundaries of Maple Ridge Road 13 Dyking District:

For purposes of dyke maintenance and improvements and equipment repair and maintenance:

- (a) a rate of \$0.3189 per \$1,000 of assessment of land and improvements in all categories
- (b) a rate of \$12.00 per acre of land with a minimum charge of \$5.00.
- 3. If any section, subsection, clause or other part of this Bylaw is for any reason held to be invalid by the decision of a court of competent jurisdiction, such decision will not affect the validity of the remaining portions of this Bylaw.

| PRESIDING MEMBER | CORPORATE OFFICER |
|--|-------------------|
| | |
| | |
| ADOPTED, the day of, 2020. | |
| READ a third time the 12 th day of May, 2020. | |
| READ a second time the 12 th day of May, 2020. | |
| READ a first time the 12^{th} day of May, 2020. | |



mapleridge.ca

City of Maple Ridge

TO:

His Worship Mayor Michael Morden

MEETING DATE:

May 19, 2020

and Members of Council

FILE NO:

2020-017-AL

FROM:

Chief Administrative Officer

MEETING:

CoW

SUBJECT:

Non-Farm Use Application

12224 240 Street

EXECUTIVE SUMMARY:

This Non-Farm Use Application (ALC ID 60220) is to permit a temporary structure to be located on the existing Meadowridge School site, to allow for a covered outdoor play space until funds can be raised to construct a permanent gymnasium. The school site is 89% within the Agricultural Land Reserve. As the proposed structure is not included in the Master Plan previously approved by the Agricultural Land Commission (under ALC Resolution #262/2013), the Non-Farm Use Application is required.

RECOMMENDATION:

That Application 2020-017-AL be forwarded to the Agricultural Land Commission for their review and consideration.

DISCUSSION:

a) Background Context:

Applicant:

Meadowridge School Society

Legal Description:

Parcel A, Section 22, Township 12, New Westminster

District Plan EPP46410

OCP:

Existing:

89% Agricultural and 11% Institutional

Zoning:

Existing:

P-1 (Park and School)

Surrounding Uses:

North:

Use: Zone: Farm and Single Family Residential RS-3 (One Family Rural Residential)

Designation:

Agricultural

South:

Use:

Single Family Residential and Public Utility

Zone:

RS-3 (One Family Rural Residential)

Designation:

Agricultural and Estate Suburban Residential

East:

Use:

Farm and Single Family Residential

Zone:

RS-3 (One Family Rural Residential)

Designation:

Agricultural

West

Use:

240 Street and Single Family Residential

Zone:

RS-3 (One Family Rural Residential) and RS-1b (One

Family Urban (Medium Density) Residential)

Designation:

Urban Residential

Existing Use of Property: Proposed Use of Property: Meadowridge School Meadowridge School 7 ha (17.3 acres)

Site Area:

240 Street

Access:

Servicing:

Municipal Water and Sewer

b) Project Description:

The Meadowridge School site, located at 12224 240 Street (see Appendices A and B), has experienced significant incremental growth since it originated and has been the subject of several previous applications for Non-Farm Use to the Agricultural Land Commission (see Appendix C).

This proposal is to construct a temporary structure, approximately 24 m (80 ft.) by 43 m (140 ft.), on the south-east portion of the property to allow for a covered outdoor play space until funds can be raised to construct a permanent gymnasium.

c) Planning Analysis:

Meadowridge School has been supported in its previous proposals for incremental growth by both the Agricultural Land Commission and by Council. However, the staff report in application AL/106/05 stated the following:

the applicant should also be given a clear message that future intentions to expand the School beyond the scope of this application, if any, may require more detailed analysis of community impacts, especially with regards to traffic effects and agricultural potential.

The temporary structure is not expected to have a significant community impact or traffic impacts, as it would serve the existing school population for recreational activities and not increase the capacity of the school. The structure will have a pervious asphalt playing surface, which will be removed once the structure is no longer required.

d) Interdepartmental Implications:

The Engineering Department has indicated that the structure would not trigger any frontage improvements along 240 Street. Services to the building will need to be underground and a Stormwater Management Plan will need to be submitted with the Building Permit application to indicate how the Stormwater Management 3-tier requirements from the Design Criteria Manual within the Subdivision and Development Servicing Bylaw No. 4800 - 1993 will be achieved. This will be confirmed at the Building Permit stage.

The Fire Department has indicated that if the temporary structure is constructed with a rated material that would limit flame spread, then a sprinklering system is not required.

e) Alternative:

The recommendation is to forward the application to the Agricultural Land Commission for consideration. Should Council not support the temporary structure, Council may elect to deny forwarding this application to the Agricultural Land Commission, in which case it will be considered closed and the application will not proceed further. In this case, the Building Department will not accept the Building Permit application.

CONCLUSION:

The temporary structure is not expected to have a significant community impact or traffic impacts, as it would serve the existing school population for recreational activities and not increase the capacity of the school. Based on these considerations, the recommendation is to forward this application to the Agricultural Land Commission.

"Original signed by Michelle Baski"

Prepared by: Michelle Baski, AScT, MA

Planner

"Original signed by Chuck Goddard"

Reviewed by: Charles R. Goddard, BA, MA

Director of Planning

"Original signed by Christine Carter"

Approved by: Christine Carter, M.PL, MCIP, RPP

GM Planning & Development Services

"Original signed by Al Horsman"

Concurrence: Al Horsman

Chief Administrative Officer

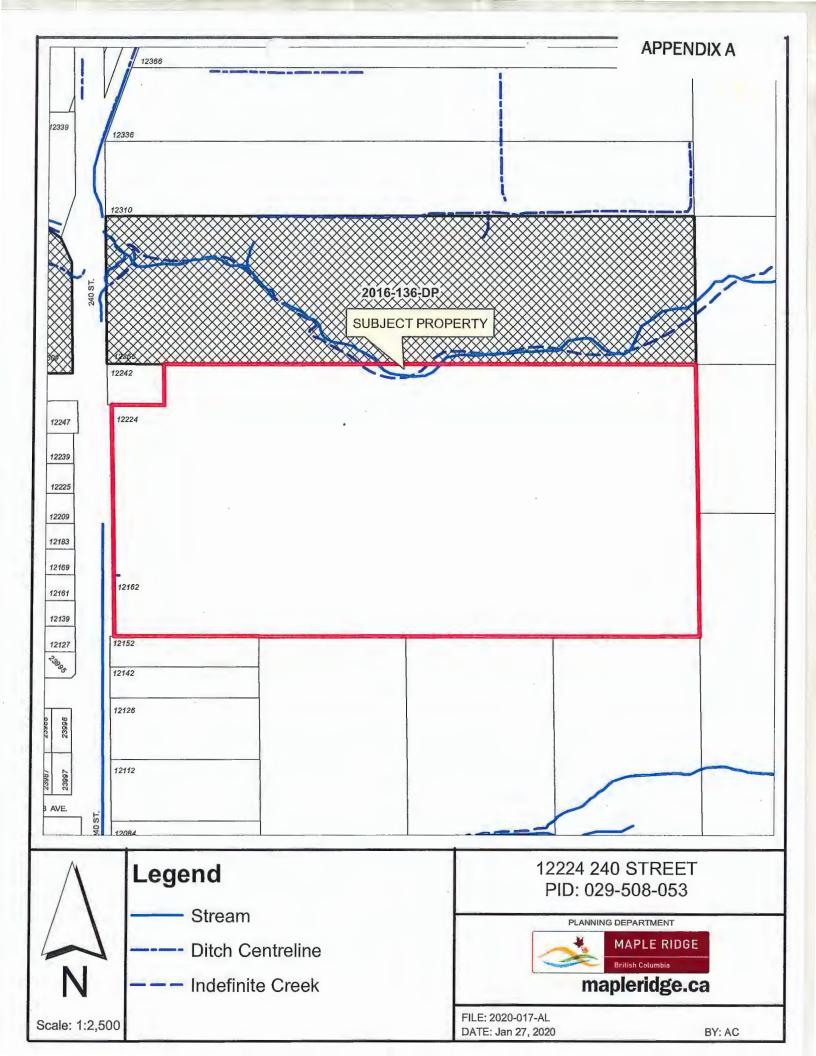
The following appendices are attached hereto:

Appendix A – Subject Map

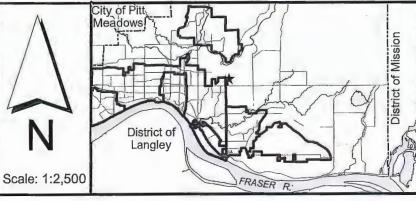
Appendix B - Ortho Map

Appendix C – Previous Non-Farm Use Application Report dated January 7, 2013

Appendix D - Proposed Site Plan with Temporary Structure Location and Details







12224 240 STREET PID: 029-508-053

PLANNING DEPARTMENT



mapleridge.ca

FILE: 2020-017-AL DATE: Jan 27, 2020

BY: AC



District of Maple Ridge

TO:

His Worship Mayor Ernie Daykin

MEETING DATE:

January 7, 2013

FROM:

and Members of Council

FILE NO:

2012-085-AL

Chief Administrative Officer

MEETING:

C of W

SUBJECT:

Non Farm Use Application

12224 240 Street

EXECUTIVE SUMMARY:

This non-farm use application is to expand the existing Meadowridge School. The school site is situated on a 6.6 hectare (16.3 acres) site that is 94% within the Agricultural Land Reserve. The proposal is to increase enrollment to 800 students and to construct new buildings on the existing P-1 (Park and School) Zoned site. The facility has been limited by a restrictive covenant which caps enrollment at 600 students and establishes a development plan that cannot be altered without the Commission's consent. If this application is successful, Council will be subsequently requested to consent to amending the covenant in order to allow for this expansion proposal to increase the maximum permitted enrollment to 800 students.

This facility has a history of applications and successive growth. Should the application be forwarded to and subsequently approved by the Agricultural Land Commission then the impacts of additional growth need to be determined and addressed. Prior to realizing this expansion proposal, professional assurances from qualified specialists must be provided, such as:

- A traffic study
- stormwater management plan
- agricultural impact assessment

In addition, previous conditions established by the Commission, such as the installation and maintenance of an agricultural buffer to their specifications, must be either upheld or amended with the consent of the Commission. With these considerations, the recommendation is to forward the application to the Agricultural Land Commission.

RECOMMENDATION:

That Application 2012-085-AL be forwarded to the Agricultural Land Commission; and

That Agricultural Land Commission approval, if any, include a review of the existing Restrictive Covenant including the agricultural buffer requirements.

DISCUSSION:

a) Background Context:

Applicant:

Meadowridge School Society

Owner:

Meadowridge School Society

Legal Description:

Lot 1, Section 22, Township 12, Plan BCP29123

OCP:

Existing:

94 % Agricultural & 6% Institutional

Zoning:

Existing:

P-1 (Park and School)

Surrounding Uses:

North:

Use:

Farm and Rural Residential

Zone:

RS-3 (One Family Rural Residential)

Designation

Agricultural, 100 % within the Agricultural Land

Reserve

South:

Use:

Suburban Residential, Rural residential and Public

Utility (BC Hydro)

7one:

RS-3 (One Family Rural Residential)

Designation:

Agricultural

East: Use: 2 properties, rural residential use

Zone:

RS-3 (Rural Residential)

Designation:

Agricultural, 100 % within the Agricultural Land

Reserve

West

Use:

(Across 240th Street) 6 properties, urban

residential use.

Zone:

RS-1b (One Family Urban Residential)

School (ALC approved non-farm use)

Designation:

Urban Residential.

Existing Use of Property:

Proposed Use of Property:

School Site Area:

6.6 hectares (16.3 acres)

Access:

240th Street

Servicing:

Municipal Water and Sewer

Previous Applications:

The Meadowridge School site has experienced significant incremental growth since it originated and has been the subject of several previous applications for non-farm use to the Agricultural Land Commission. The original school site was approved under application AL/005/89. The school has since made 3 applications for non farm use and consolidation of adjacent properties (also within the Agricultural Land Reserve):

- Non-farm use application AL/052/00 was approved by the Commission for school use and site consolidation of 1.6 hectares (4 acres) from portions of the two properties to the south of the original school site.
- Application AL/012/05 was also approved by the Commission for non-farm use and consolidation of a 0.8 hectare (2 acre) portion of the property at 24169 Dewdney Trunk Road with the original school site. This application proposed a revised development plan that placed structures where playing fields had been indicated earlier. This plan included a cafeteria, theatre, science labs, 4 classrooms, and administrative offices. The Commission approved the lot consolidation, which allowed the applicant to acquire the 0.8 hectare (2)

acre) portion from the property at 24169 Dewdney Trunk Road. However, the Commission did not approve the revised development plan.

- Application AL/106/05 proposed a development plan that was consistent with the plan shown in application AL/012/05. Under Resolution #39/2006 the Commission approved Application AL/106/05 subject to the following conditions:
 - maximum enrollment of 600 students
 - adherence to submitted development plan
 - construction of fence and vegetative buffer adjacent to ALR lands based on ALC landscape buffer guidelines
 - compliance with local authority with respect to zoning and other bylaws

To meet local government requirements, the newly acquired 0.8 hectare (2 acre) property was rezoned from RS-3 One Family Rural Residential to P-1 Park and School to allow this use. The conditions of Rezoning Application RZ/106/05 included the following:

- Registration of a Rezoning Development Agreement including the deposit of security as outlined in the Agreement;
- ii) Registration of a Section 219 Covenant limiting the enrollment to no more than 600 students and adhering to the site plan as approved by the Agricultural Land Commission;
- iii) Consolidation of the development site;
- iv) A landscape plan prepared by a Landscape Architect including the security to do the works.

The requirement for a landscape buffer was included in the restrictive covenant registered as part of this application. Further discussion of the landscape buffer is included further in this report.

b) Project Description:

This proposal is to expand the enrollment and the development plan of an existing private school facility. The property is within the Agricultural Land Reserve and has been given a non-farm use approval limited to 600 students with a prescribed development plan. This application is to increase enrollment to 800 students. Additional school buildings are also proposed within the existing development site on portions of the site that currently accommodate parking.

If this application is approved by the Commission, the applicant proposes to replace this lost parking by extending parking onto the adjacent site at 12162 240th Street, a property that is owned by the Meadowridge School Society, but is not within the Agricultural Land Reserve. The use of this property would therefore not require Commission approval. However, to meet municipal requirements, the use of the property for parking would require consolidation with the parent parcel, rezoning to an institutional use, and an Official Community Plan amendment to Institutional (this property is currently designated Estate Suburban Residential). This application does not propose further incursions into the Agricultural Land Reserve as part of their development plan.

As noted, the previous conditions of approval as set out by the Commission have resulted in the registration of a restrictive covenant on title, naming the District of Maple Ridge as a party. The

covenant limits student enrolment to 600 students, and requires the installation of an agricultural buffer in accordance with Commission specifications.

Should this application be successful, each aspect of this covenant will require consideration by the Commission and by Council. Expanding enrollment will require an amendment of the existing covenant beyond the current limit of 600 students. In addition, if the Commission reviews and finds the existing landscape provision to be sufficient, then the buffer requirements as set out in the covenant must be amended to reflect this lesser standard. If the Commission finds the existing buffer provisions to be deficient, then the applicant will be responsible for redress, and the existing language of the covenant for the landscape provision will remain intact.

c) Planning Analysis:

Meadowridge School has been supported in its previous proposals for incremental growth by both the Commission and by Council. However, the staff report in application AL/106/05 stated the following:

the applicant should also be given a clear message that future intentions to expand the School beyond the scope of this application, if any, may require more detailed analysis of community impacts, especially with regards to traffic effects and agricultural potential.

The referral to the Engineering Department in support of Rezoning Application RZ/106/05 noted the following potential servicing deficiencies:

- The development is occurring in an area designated as **A**gricultural within the Official Community Plan.
- An increase in impermeable surface on the subject site could have storm water impacts that would necessitate the construction of an on-site drainage detention system.
- The ditch on the east side of 240th Street is noted in the District's stream inventory information.
- A recreational trail is indicated along 240th Street on Figure 5 of the Official Community Plan.

It is not clear at this time that the Engineering Requirements established under Rezoning Application RZ/106/05 anticipated further expansion of this school facility.

Required Landscape Buffer: Figure 1 is an excerpt from the Agricultural Land Commission publication "Landscape Buffer Specifications". The 3 metre buffer as indicated represents the minimum specifications that would generally be approved by the Commission.

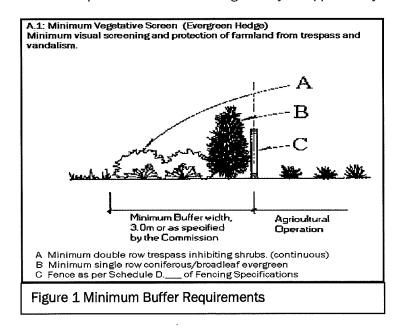


Figure 2 indicates the actual landscape treatment that was provided by the applicant. Although a chain link fence has been installed, the low density of this planting does not meet the minimum specifications as indicated in Figure 1. However, correspondence from the Commission to the applicant dated September 10, 2009 suggests that in this context, this reduced planting is acceptable to the Commission.



The planting at Meadowridge School is a row of red Maples that are planted about 7 meters apart along the south and east sides of the property. In addition, a chain link fence has been installed on the property line.

Figure 2 (Picture taken Nov 8, 2012)

If this application is forwarded, the Commission will be given an opportunity to again comment on the buffer planting. If it is acceptable to the Commission, the covenant should be amended accordingly.

Development Considerations:

The incremental nature of the development of this school site within a rural area requires review. This higher density of use, with greater impermeable surfaces is occurring at a site that has not been planned to a standard of full urban services. A rezoning application could provide a legal mechanism for requiring redress of servicing deficiencies through a rezoning servicing agreement. As noted earlier in this report, the revised development plan includes the use of the subject property at 12162 240th Street for parking. In order to allow this use, this property would have to be consolidated with the parent parcel, and rezoned. This process would provide the opportunity for redress of any outstanding servicing requirements.

This process is also consistent with the anticipated direction of the Agricultural Land Commission. Typically, the Commission reviews the development proposal and site plan as provided by the applicant. Any approvals are typically made conditional. In this case, it is expected that the Commission will require substantial compliance with the development proposal as submitted. If this is the case, the applicant will be required to undertake a rezoning and lot consolidation as described. However, there is no guarantee that the Commission will set such a condition in any approval.

If no such condition is established, it is important to consider that the proposed development plan could possibly be revised to be contained within the existing site, and no rezoning would be

necessary. Viewed in this light, any decision to amend the existing covenant (which currently limits development) should be considered in light of the potential implications of an expanded facility.

Amending the Covenant:

The registration of the covenant was conducted as a condition of rezoning. The amendment process will therefore require a formal request from the applicant, and the request will be processed as a regular application. The first step would be a review at Committee of the Whole, followed by a Council decision to forward to a Public Hearing, and approval at a regular Council meeting. The implications and potential impacts of an expanded facility have been noted in this report. From the District's perspective, it would be preferable if a request to amend the terms of the restrictive covenant was accompanied by a rezoning application that would provide an opportunity to review and require that deficiencies are addressed.

However, as noted, there is potential for an amendment to occur without rezoning, if the applicant is able to adjust the development plan to fit within the boundaries of the existing property. In order to assist Council with their decision, the application for amending the covenant must by supported with reports from qualified professionals. Required reports could include a traffic study, stormwater management assessment, agricultural impact assessment, and environmental assessment report.

d) Interdepartmental Implications:

Engineering Department

The request to amend the covenant along with pertinent reports will be referred to the Engineering Department for their review, as would a rezoning application. It should be noted that the property north of the school site may be considered as a possible link to an east west connector to improve access to 256 Street. This property is also owned by the Meadowridge School Society. The actual alignment of this required access has not yet been established, but the applicant should be made aware that this location may be considered.

Parks and Leisure Services

An equestrian trail is indicated along 240th Street in Figure 5 of the Official Community Plan. The impacts of this proposal and other developments should be considered for the future of the 240 corridor as an equestrian trail. A rezoning application could trigger a requirement for additional improvements along this corridor for a boulevard trail, if required.

e) Alternatives:

The current approach taken with this proposal seems to be desirable, as further incursions into the Agricultural Land Reserve are not requested, and as a legal mechanism for redress of possible servicing deficiencies will be provided through the required rezoning application. Other options Council may wish to consider include:

- Deny forwarding this application to the Agricultural Land Commission, in which case it will be considered denied.
- Recommend that the applicant revise the proposal to fit within the existing development site.

If Council denies this application, it will be considered closed and will not proceed further. If the applicant is required to revise their proposal to remain within the existing development site, the opportunity for redress of servicing deficiencies will be more limited.

CONCLUSION:

This non-farm use application for Meadow Ridge School pertains to a proposal to expand the existing facility from a current maximum of 600 students to 800, and the construction of additional buildings on the existing school site. No further incursions into the Agricultural Land Reserve are proposed at this time. The implications of this application, if successful, are that Council will be asked to amend the covenant that has been registered in support of the Commission's earlier conditions of approval. The physical capability of the site and surrounding infrastructure will need further review to determine whether the proposed expansion is supportable. In addition, a property fronting 240 Street is proposed to be used for parking, which would requirement consolidation with the parent parcel, rezoning, and an Official Community Plan amendment.

Based on these considerations, the recommendation is to forward this application to the Commission.

"Original signed by Diana Hall"

Prepared by: Diana Hall

Planner

"Original signed by Chuck Goddard" for

Approved by: Christine Carter, M.PL, MCIP, RPP

Director of Planning

"Original signed by Frank Quinn"

Approved by: Frank Quinn, MBA, P. Eng

GM: Public Works & Development Services

"Original signed by Jim Rule"

Concurrence: J. L. (Jim) Rule

Chief Administrative Officer

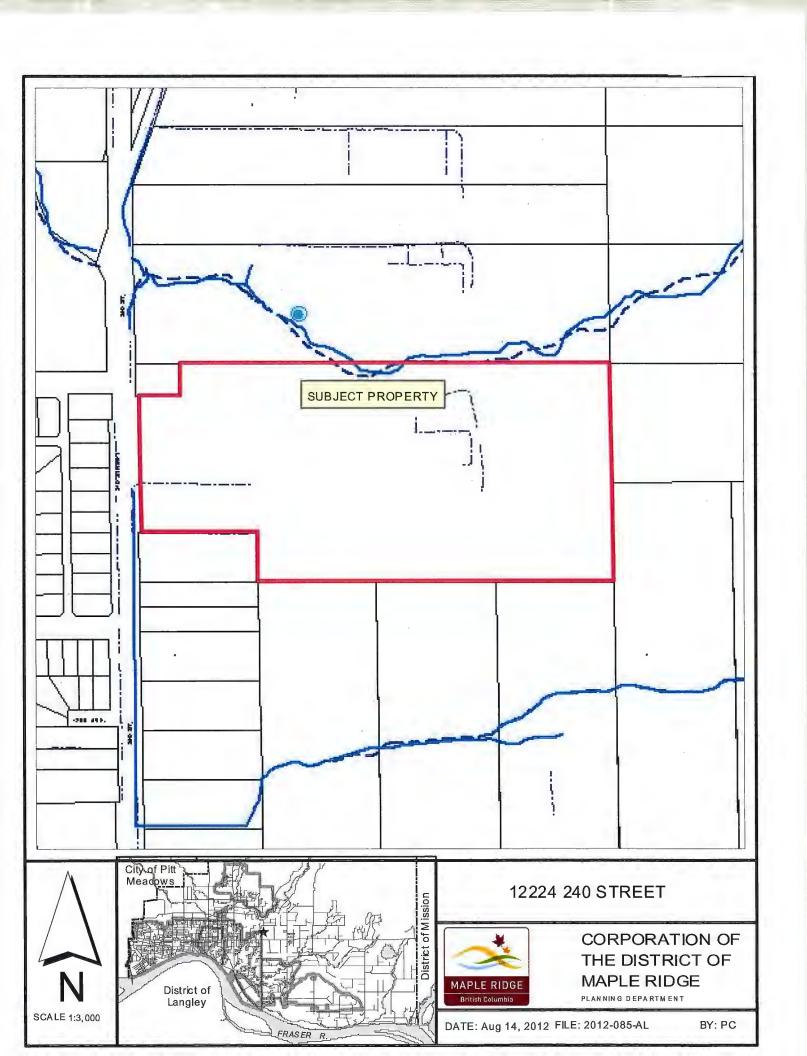
The following appendices are attached hereto:

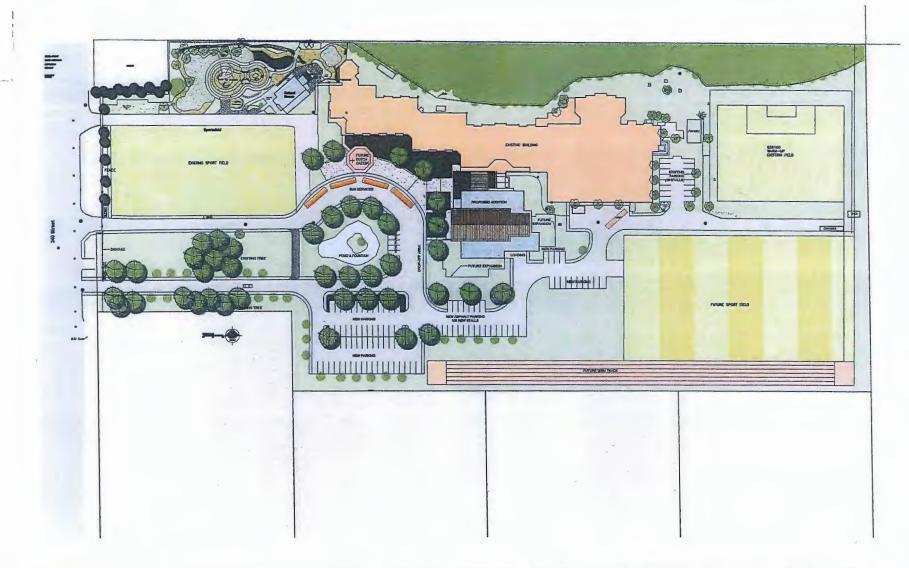
Appendix A - Subject Map

Appendix B - Approved Development Plan (2005)

Appendix C - Proposed Development Plan

Appendix D - Excerpts from Restrictive Covenant.





MEADOWRIDGE INDEPENDENT SCHOOL MAPIE RIDGE, B.C. AUGUST 2005

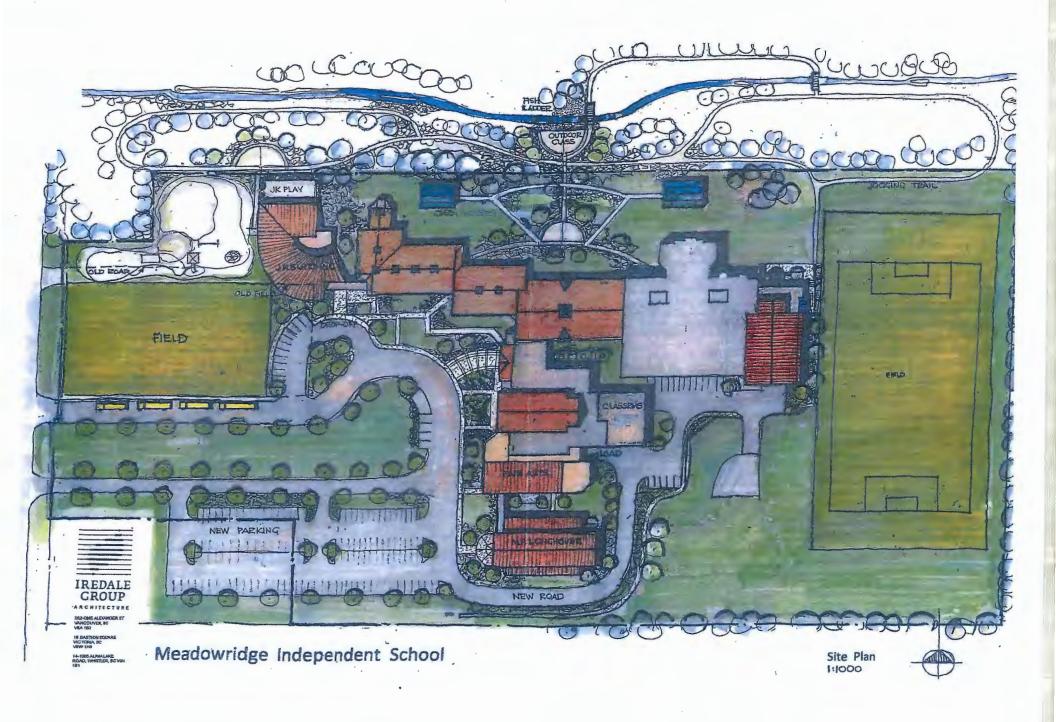
PROPOSED SITE PLAN

Scale: 1500

PLANS ISSUED SEPT. 6, 2005 FOR FACILITIES COMMITTEE REVIEW







| Officer Signature(s) | Execution Date | | | Transferor/Borrower/Party Signature(s) |
|---|----------------|----|----|--|
| RONALD DAVID RIACH Commissioner for taking Affidavits in the Province of B.C. 1 1995 Haney Place Maple Ridge, B.C. V2X 6A9 Phone: 463-5221 (as to both signatures) | 9 07 | М | D | THE CORPORATION OF THE DISTRICT OF MAPLE RIDGE by its authorized signatories Mayor GORDON W. ROBSON MAYOR Clerk Clerk CERI E. MARLO CORPORATE OFFICER |
| Claire P. Richter A Commissioner for Taking Affidavits for British Columbia Vancouver City Savings Credit Union 810 - 815 West Hastings Street Vancouver, B.C. V6C 1B4 Tel: 604-877-6568 (as to both signatures) | 06 | 12 | 14 | VANCOUVER CITY SAVINGS CREDIT UNION by its authorized signatories Felicity Ronaghan Senior Risk Manager Business Credit Departm Bruce Richter Risk Manager Name Business Credit and Administration |

OFFICER CERTIFICATION:

Your signature constitutes a representation that you are a solicitor, notary public or other person authorized by the Evidence Act, R.S.B.C. 1996, c 124 to take affidavits for use in British Columbia and certifies the matters set out in Part 5 of the Land Title Act as they pertain to the execution of this instrument.

TERMS OF INSTRUMENT - PART 2

BETWEEN:

MEADOWRIDGE SCHOOL SOCIETY, a society incorporated under the laws of British Columbia and having an office at, of 12224 240th Street, in the Municipality of Maple Ridge, in the Province of British Columbia, V4R 1N1 (Incorporation No. S-20191)

(hereinafter called the "Covenantor")

OF THE FIRST PART

AND:

THE CORPORATION OF THE DISTRICT OF MAPLE RIDGE, a Municipal Corporation under the "Local Government Act", and having offices at 11995 Haney Place, Maple Ridge, British Columbia V2X 6A9

(hereinafter called the "District")

OF THE SECOND PART

AND:

VANCOUVER CITY SAVINGS CREDIT UNION

(hereinafter called the "Lender")

OF THE THIRD PART

WHEREAS:

A. The Covenantor is the registered owner in fee simple of the following lands and premises situate in the District of Maple Ridge and described as:

PID: Not Available

Lot 1 Sec 22 Tp 12 NWD Plan BCP 29/23

(the "Lands");

B. The Lands or certain portions of the lands are within the Agricultural Land Reserve and have received approval from the Agricultural Land Commission by Resolution #39/2006 for a non-farm use for school

- (i) by limiting student enrollment to 600 students; and
- (ii) the Covenant adhering to the site plan as approved by the Agricultural Land Commission and attached as Schedule "A" (the "Amenity Survey") to this Covenant.

NOW THEREFORE THIS AGREEMENT WITNESSES that in consideration of the sum of Ten Dollars (\$10.00) of lawful money of Canada now by the District to the Covenantor (the receipt and sufficiency whereof is hereby by the Covenantor acknowledged) the Covenantor covenants and agrees as follows:

Restrictions

- 1. The Covenantor covenants and agrees that:
 - (a) student enrolment on the Lands shall be limited to not more than 600 students;
 - (b) it shall adhere to the Amenity Survey in accordance with recommendations approved by the Agricultural Land Commission in its letter dated February 23, 2006, which letter is attached hereto as Schedule "B".

District Approvals

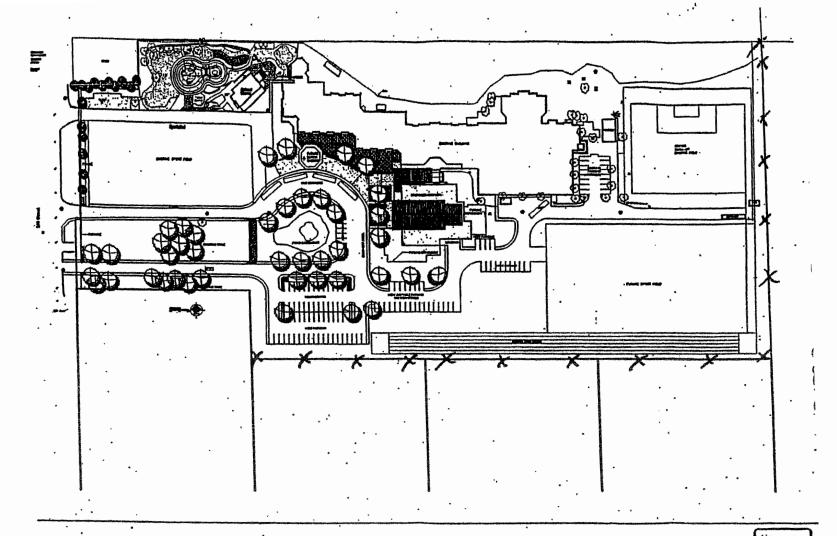
2. Wherever in this Covenant the approval of the District is required such approval shall be at the sole discretion of the Council of the District and the District shall not be required to consider any request for approval until such plans, specifications, and information as are satisfactory to the Director of Planning are provided to the District detailing the nature, scope and timing of all things desired to be done by the Covenantor and requiring the approval of the District. In granting any approval the District may grant the same subject to terms and conditions.

Construction and Maintenance of Works

3. Wherever in this Covenant the Covenantor is required to, or receives the District's approval to construct or maintain works to protect or conserve an amenity or is required to construct or maintain works as a condition of any approval of the District granted pursuant to this Covenant, such works shall be constructed at the Covenantor's sole expense strictly in accordance with plans and specifications approved by the District, and shall be diligently and continuously maintained in good repair and efficient operating condition by the Covenantor at the Covenantor's sole expense in accordance with good engineering practice.

No Public Law Duty

4. Wherever in this Covenant the District is required or entitled by the terms hereof to exercise any discretion in the granting of consent or approval, or is entitled to make any determination, take any action or exercise any contractual right or remedy, including without limitation the termination of this Agreement, the District may do so in accordance with the provisions of this Covenant and no public law duty whether arising from the principles of



EADOWRDCE NOEPENDENT SCHOOL

PROPOSED SITE PLAN

Provincial Agricultural Land Commission

Application: O-36437 Resolution # 39/2006

Approved development plan

Location of buffer vegetation and fencing

February 23, 2006

Reply to the attention of Gordon Bednard

Meadow Ridge School Society 12224 - 240th Street Maple Ridge, BC V4R 1N1 Schedule "B"

Dear Sir/Madam:

Re: Application # O-36437

Lot A, Section 22, Township 12, New Westminster District, Plan BCP580

The Provincial Agricultural Land Commission (the "Commission") has now concluded its review of your application to use the subject property, and other properties owned by the school, for expansion of the existing school by the addition of a high school (grades 11 and 12), with new classrooms, parking, driveways and a sports field. The application was submitted pursuant to section 20(3) of the *Agricultural Land Commission Act* (the "ALCA").

The Commission wishes to thank Hugh Burke and other school representatives for taking the time to meet with the Commission on February 1, 2006 at the property. The Commission found the meeting and site visit informative.

The Commission writes to advise that it approved your application and would allow the expansion of school facilities as presented for enrollment of up to 600 students subject to:

- the use being restricted to the development plan as attached;
- the construction of a fence, and the planting of a vegetative buffer, along the boundaries of the school properties where they abut other ALR lands. This construction must be prior or concurrent with construction of the school expansion and the form and design of the fence and vegetative buffer must be approved by the Commission prior to the commencement of construction. Please access the Commission's website under the heading "publications" for suggested landscape buffer quidelines.
- a clear understanding by the school that any expansion or change in use beyond what
 has been approved would require review and approval by the Commission by way of a
 new application;
- compliance with applicable Acts, regulations, bylaws of the local government, and decisions and orders of any person or body having jurisdiction over the land under an enactment. The Commission suggests you contact the District of Maple Ridge at your earliest convenience.

application number in any future correspondence.

Yours truly,

. PROVINCIAL APRIOULTURAL LAND COMMISSION

Per.

Erik Karlsen, Chair


CC:

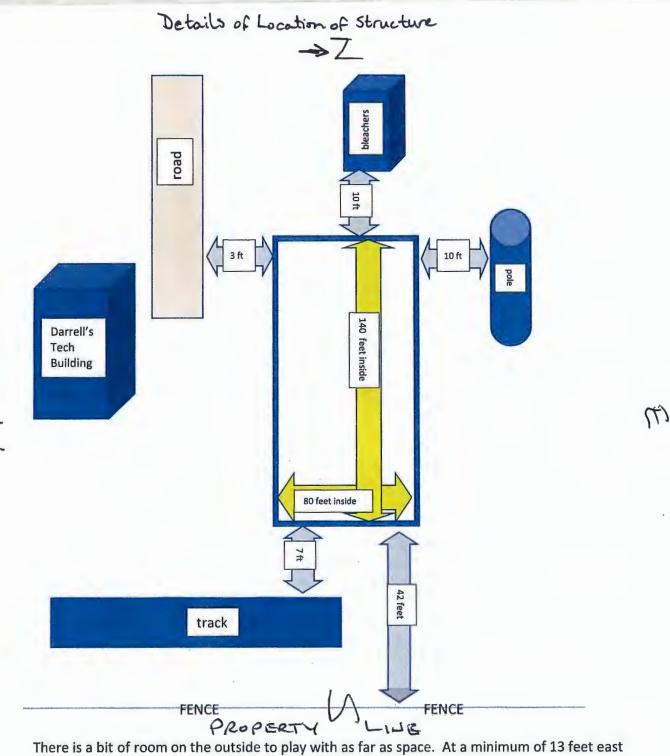
District of Maple Ridge - Attn: Diana Hall (# 3060-20/ALRA-1)

GB/lv/Encl. 36437d1

Location of Structure on Site.

APPENDIX D





There is a bit of room on the outside to play with as far as space. At a minimum of 13 feet east and west and 17 feet on the north south. Charles and Scott measured this together on Dec.10th as a double check on dimensions.



mapleridge.ca

City of Maple Ridge

TO:

His Worship Mayor Michael Morden

MEETING DATE: FILE NO:

May 19, 2020

FROM:

and Members of Council Chief Administrative Officer

MEETING:

2020-035-AL C o W

SUBJECT:

Non-Adhering Residential Use in the Agricultural Land Reserve

25309 Hilland Avenue

EXECUTIVE SUMMARY:

An application has been received for a Non-Adhering Residential Use in the Agricultural Land Reserve (ALC Application 60406), for the property located at 25309 Hilland Avenue, to construct a new house on the property while living in an existing house on the same property. The applicant will need to demolish the existing house prior to receiving an Occupancy Permit for the new house.

This application is in compliance with revised regulations of the Agricultural Land Commission. Previously, the retention of an existing dwelling for the period of construction was permitted conditionally, with a Temporary Second Dwelling Agreement and the posting of securities with the City to cover the cost of demolition through the Building Department. These recent changes require that formal permission from the Agricultural Land Commission is received prior to issuance of a Building Permit. For this reason, the recommendation is that this application be forwarded to the Agricultural Land Commission for their review and approval.

RECOMMENDATION:

That Application 2020-035-AL, respecting property located at 25309 Hilland Avenue, be forwarded to the Agricultural Land Commission for their review and consideration.

DISCUSSION:

a) Background Context:

Applicant:

S. Pirs

Legal Description:

Lot 17, Section 23, Township 12, New Westminster

District Plan 28321

OCP:

Existing:

Agricultural

Zoning:

Existing:

RS-3 (One Family Rural Residential)

Surrounding Uses

North:

Use:

Single Family Residential

Zone:

RS-3 (One Family Rural Residential)

Designation:

Agricultural

South:

Use:

Single Family Residential

Zone:

RS-3 (One Family Rural Residential)

Designation:

Agricultural

East:

Use:

Single Family Residential

Zone:

RS-3 (One Family Rural Residential)

Designation:

Agricultural

1102

West:

Use:

Single Family Residential

Zone:

RS-1 (One Family Urban Residential) and

RS-3 (One Family Rural Residential)

Designation:

Agricultural

Existing Use of Property: Proposed Use of Property:

Single Family Residential Single Family Residential

Site Area: Access: 0.81 ha (2 acres)

Hilland Avenue

b) Project Description:

The subject property is located at 25309 Hilland Avenue (see Appendices A and B). This Non-Adhering Residential Use application is to replace an existing house but to retain it as a residence for the period of construction (see Appendix C). This process follows the new regulations of the Agricultural Land Commission (ALC) under Bill 52, which has placed greater limits on residential development within the Agricultural Land Reserve (ALR).

The size of the subject property is 0.81 hectares (2 acres). The existing house is in dire disrepair and will be replaced with a new home. The owner would like to reside in the existing home until the new home is constructed.

c) Planning Analysis:

The proposed residential use is permitted on the subject property and will comply with Zoning Bylaw regulations for Gross Floor Area and Farm Home Plate. The new home will also comply with the ALC regulations for Total Floor Area. Under these circumstances, the requirement for a Non-Adhering Residential Use application to the ALC is recent, resulting from the new regulations under Bill 52.

d) Intergovernmental Issues:

Under Bill 52, the Ministry of Agriculture has recently increased restrictions within the ALR for residential uses and for the placement of fill. The previous regulations restricted the placement of fill for residential purposes to 2,000 m² and did not regulate the placement of fill for farm structures. In addition, ALC provisions for replacing existing dwellings were consistent with the Maple Ridge practice of requiring a Second Dwelling Agreement and securities to cover the cost of demolition. These provisions allowed a second dwelling for the period of construction with the understanding that demolition would occur prior to issuance of an Occupancy Permit for the new dwelling.

Under Bill 52, an application is now required if the property owner wishes to keep the existing residence during the period of construction. A Notice of Intent is also required if the fill placement for the residential construction, including driveways, lawns, and landscaping, exceeds 1,000 m² in area. The Non-Adhering Residential Use application to the ALC takes precedence over the Notice of Intent, and covers the fill component. For this application, therefore, only the Non-Adhering Residential Use application is required, and it will also address the amount of fill proposed with this development proposal.

e) Interdepartmental Implications:

The applicant has not submitted a Building Permit application at this time. ALC approval for the proposed building must be obtained prior to submission for the Building Permit. The Building Department has indicated that a Second Dwelling Agreement and \$10,000.00 security posted with

the City will be required as a condition of the Building Permit to ensure the existing house is demolished once the new house has occupancy.

The Environment Section has indicated that a Watercourse Protection Development Permit review will be conducted with the Building Permit application review.

The Engineering Department has indicated that, as the property is outside of the Official Community Plan's Urban Area Boundary, it is therefore exempt from providing frontage upgrades. The secondary access can be retained for the proposed home, as the access complied with the regulation at the time it was installed, and the owner paid to have it installed by the City. Should a second dwelling unit be requested in the future, the secondary access will need to be removed. The existing water connections will need to be disconnected and a new 38mm water service connection and water meter will need to be installed by the City at the applicant's cost. The existing storm drainage system onsite will need to address the three-tier stormwater management requirements from the Design Criteria Manual within the Subdivision and Development Servicing Bylaw No. 4800 – 1993, which will be confirmed at the Building Permit stage.

f) Alternative:

The recommendation is to forward the application to the Agricultural Land Commission for consideration. Should Council not support the temporary retention of the second dwelling unit, Council may elect to deny forwarding this application to the Agricultural Land Commission, in which case it will be considered closed and the application will not proceed further. In this case, the Building Department will not be able to issue the Building Permit for the new home until the existing home is demolished.

CONCLUSION:

This application for a Non-Adhering Residential Use is to live in an existing house while a new house is constructed. This process follows the new requirements of the ALC. The recommendation is to forward this application to the ALC for their approval.

"Original signed by Michelle Baski"
Prepared by: Michelle Baski, AScT, MA
Planner

"Original signed by Chuck Goddard"
Reviewed by: Charles R. Goddard, BA, MA
Director of Planning

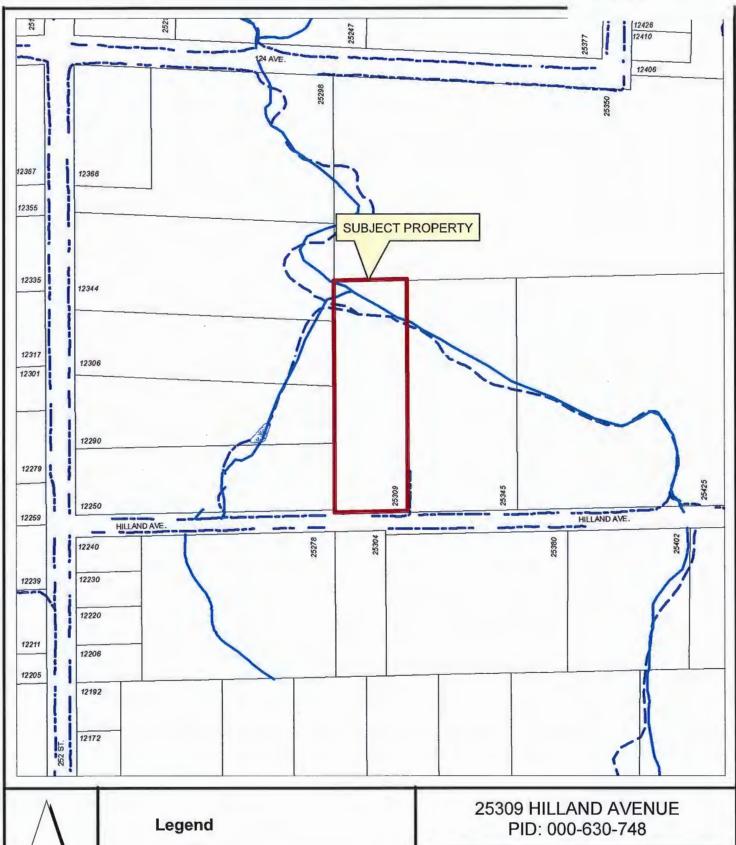
"Original signed by Christine Carter"
Approved by: Christine Carter, M.PL, MCIP, RPP
GM Planning & Development Services

"Original signed by Al Horsman"
Concurrence: Al Horsman
Chief Administrative Officer

The following appendices are attached hereto:

Appendix A - Subject Map Appendix B - Ortho Photo Appendix C - Proposed Site Plan

APPENDIX A





Stream

Ditch Centreline

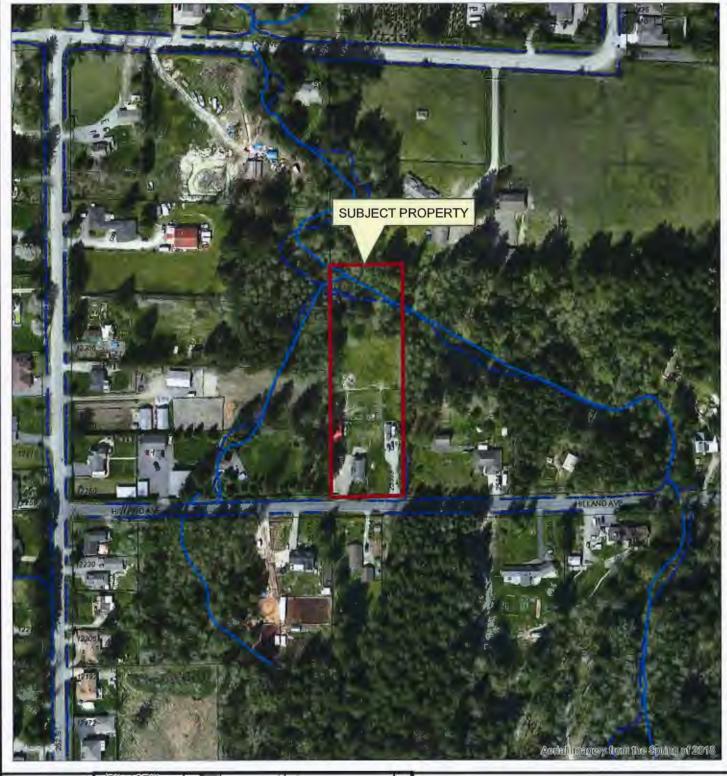
Edge of MarshIndefinite Creek

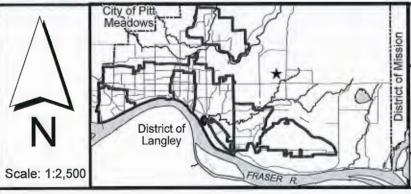
Marsh



FILE: 2020-035-AL DATE: Feb 13, 2020

BY: PC





25309 HILLAND AVENUE PID: 000-630-748

PLANNING DEPARTMENT



mapleridge.ca

FILE: 2020-035-AL DATE: Feb 13, 2020

BY: PC

SITE PLAN INFORMATION

SCALE: 1/32" = 1'-0"

LEGAL DESCRIPTION:

LOT 17, SECTION 23, TOWNSHIP 12, NWD PLAN 28321 P.I.D.: 000-630-748

CIVIC ADDRESS:

25309 HILLAND AVE., MAPLE RIDGE, B.C. LOT SIZE: .812 ha, (8120 sq m), (286753.5 sq ft) ZONING: RS-3

LOT COVERAGE:

LOT COVERAGE ALLOWED:
ALL BUILDINGS & STRUCTURES: 3248 sq m, (34962.3 sq ft)
DETACHED PARKING/ACCESSORY STRUCTURES: Lesser of 279 sq m, or 15%
LOT COVERAGE PROPOSED:
ALL BUILDING & STRUCTURES: 355.3 sq m, (3827.04 sq ft), (11%)
EXISTING DETACHED PARKING/ACCESSORY STRUCTURES: 9.9 sq m, (85 sqft), (0.24%)

PROPOSED ELEVATIONS:

CRAWL SPACE SLAB: 87.48m (287.0')
GARAGE SLAB @ O/H DOOR: 88.3m (289.7')
MAIN FLOOR: 88.86m (291.53')
MAIN FLOOR & T.R.U. CELLING: 91.63m (300.6')
RAISED CEILING FOYER THRU GREAT ROOM: 92.2m (302.53')
HIGHEST RIDGE ELEVATION PROPOSED: 94.82m (311.1')
HIGHEST RIDGE ELEVATION ALLOWED: 99.2m (325.45')

MAXIMUM BUILDING HEIGHT:

PROPOSED: 6.62m (21.7')
ALLOWED: 11.0m (36.0')
FRONT DATUM DETERMINATION POINT: 88.3m (289.7')
REAR DATUM DETERMINATION POINT:88.05m (288.9')
AVERAGE BUILDING GRADE: 88.2m (289.3')

HIGHEST BUILDING FACE:

PROPOSED: 3.9m (12.8') ALLOWED: 7.0m (22.9')

FLOOR AREAS:

MAIN HOUSE FLOOR: 1820 sq.ft. T.R.U. FLOOR: 709 sq.ft. GARAGE: 790 sq.ft. COVERED PORCHES & DECKS: 422 sq.ft.

WEST COAST DREAM HOMES

PROPOSED RESIDENCE: 25309 HILLAND AVE, MAPLE RIDGE B.C. SCALE: 1/32" = 1'-0*

DRAWN BY: MICHELLE HENRY DATE: MARCH 26, 2020 WEST COAST DREAM HOM

WEST COAST DREAM HOMES 102-20220 113B AVE, MAPLE RIDGE B.C. 604-459-6050





mapleridge.ca

City of Maple Ridge

TO:

His Worship Mayor Michael Morden

May 19, 2020

and Members of Council

FILE NO:

MEETING DATE:

2020-054-AL

FROM:

Chief Administrative Officer

MEETING:

CoW

SUBJECT:

Non-Farm Use Application

12406 254 Street

EXECUTIVE SUMMARY:

A Non-Farm Use Application (ALC Application 59464) has been received to allow a wedding/small event venue on the subject property, located at 12406 254 Street. The proposed frequency of activities does not comply with the Agricultural Land Commission's Policy L-22 on Gatherings for an Event in the Agricultural Land Reserve, therefore the Non-Farm Use Application is required. The policy also requires that the property have Farm status in order to allow gatherings for events, which the property does not have.

The subject property is zoned RS-3 (One Family Rural Residential) and is designated Agricultural in the Official Community Plan (OCP). The RS-3 (One Family Rural Residential) zone does not allow for an Assembly Use, which includes the assembly of persons for charitable, philanthropic, cultural, or entertainment uses. Because this property is within the Agricultural Land Reserve (ALR), the Agricultural Land Commission (ALC) has authority over permitted uses, therefore the Non-Farm Use Application would need to be approved by the ALC prior to considering a Rezoning Application to allow for the Assembly Use. Should the ALC approve the Non-Farm Use Application, a Rezoning Application would be required to allow the Assembly Use under the City's Zoning Bylaw. Should Council forward this application to the ALC, there would be an implicit assumption that they will also support a future Rezoning Application.

RECOMMENDATION:

That the Non-Farm Use Application 2020-054-AL, respecting the property located at 12406 254 Street, not be authorized to proceed to the Agricultural Land Commission.

DISCUSSION:

a) Background Context:

Applicant:

Zi Hong Zhu Ge

Legal Description:

Lot "1", Except: Firstly: Part Subdivided by Plan 21509; Secondly: Part Subdivided by Plan 28864; Section 23,

Township 12, New Westminster District Plan 3029

OCP:

Existing:

Agricultural

Zoning:

Existing:

RS-3 (One Family Rural Residential)

2020-054-AL

Surrounding Uses

North:

Use:

Single Family Residential

Zone:

RS-3 (One Family Rural Residential)

Designation:

Agricultural

South:

Use:

Single Family Residential

Zone:

RS-3 (One Family Rural Residential)

Designation:

Agricultural

East:

Use:

Single Family Residential

Zone:

RS-3 (One Family Rural Residential)

Designation:

Agricultural

West:

Use:

Single Family Residential

Zone:

RS-3 (One Family Rural Residential)

Designation:

Agricultural

Existing Use of Property:

Single Family Residential

Proposed Use of Property:

Single Family Residential and Small Event Venue

Site Area:

1.65 ha (4.0 acres)

Access:

254 Street

b) Project Description:

The applicant is proposing to operate the subject property, located at 12406 254 Street, as a small event venue, to accommodate small groups of 10 to 50 people per event, for weddings, corporate events, art shows, or other small social gatherings. The applicant is also proposing to have a pottery studio as an entertainment component to the venue use. The subject property is a panhandle in shape and approximately 4.0 acres in size, and is fairly covered in trees (see Appendices A and B).

As the subject property is located within the Agricultural Land Reserve (ALR), the Agricultural Land Reserve Use Regulations apply. Agricultural Land Commission (ALC) Policy L-22 on *Gatherings for an Event in the ALR* (see Appendix C) allows for gatherings of no more than 150 people, for less than 24 hours, with a maximum of 10 events per year. The applicant would like to host two to four events per month (or 24 to 48 events per year) (see Appendix D), therefore a Non-Farm Use Application is required. In addition, in order for ALC Policy L-22 to apply, the property would need to have Farm Status, which it currently does not have.

The applicant's proposal also includes a Pottery Studio as part of their application. This use could be considered a Home Occupation Use and does not require Farm Status to be allowed. The Home Occupation use must be accessory to the residential use and is limited to a maximum area of $100 \, \text{m}^2$ (1,076 ft²), as per ALC policy. This maximum area is consistent with the City's Type 3 Home Occupation requirements. Limitations to the number of client visits and group sessions for the homecraft use would apply. Although the Pottery Studio component could be supported under the ALC Policy L-07 for *Home Occupation Use in the ALR*, and the City's Zoning Bylaw, the applicant would not proceed with this use if the venue use is not approved.

c) Planning Analysis:

Official Community Plan:

The subject property is within the ALR and therefore is designated *Agricultural*. Appendix C of the Official Community Plan (OCP) allows for any zone in this designation, provided it is accompanied by a Non-Farm Use approval by the ALC. Therefore, should this Non-Farm Use Application be forwarded to, and subsequently approved by the ALC, a Rezoning Application would be required, as discussed below; however, an amendment to the OCP would not be required.

Under Sustainable Agriculture, OCP Policy 6-12 of the OCP states the following:

Maple Ridge will protect the productivity of its agricultural land by:

a) Adopting a guiding principle of "positive benefit to agriculture" when making land use decisions that could affect the agricultural land base, with favourable recognition of initiatives including but not limited to supportive non-farm uses,...

Under Additional Employment Generating Opportunities, Policy 6-68 states the following:

Maple ridge will promote agricultural tourism opportunities by:

- a) Aligning land use bylaws to permit supportive non-farm uses such as agri-tourism, bed and breakfasts, and on-farm sales;
- b) Assisting agricultural landowners to identify and develop agricultural opportunities (e.g. value added, agri-tourism, bed and breakfast, recreation).

One of the priorities of Maple Ridge's Five-Year Tourism Strategy is to support and promote festivals, special events and cultural activities, and developing natural and outdoor amenities. The Economic Development Department has indicated that expanding the depth of agri-tourism offerings in Maple Ridge and promoting all agri-tourism experiences with specific initiatives could include supporting ALR events (promoting the use of ALR land for farm-to-table events, such as farm weddings or socials, farm tour cycle events, barn dances, etc.). There has been a growing need for more creative outdoor wedding and event locations over recent years, which drove the creation and evolvement of the ALC's policy L-22 on *Gatherings for an Event in the ALR*. These events increase visitors to the community and as such have a positive economic impact.

Although there may be a need for meeting and gathering spaces, this application does not support farm use in any way and thus does not provide a demonstration of positive benefit to agriculture. On this basis, it is concluded that this proposal is not supportable based on the policies of the OCP. The applicant is encouraged to connect with our Economic Development and Tourism Department to help them explore other land options or existing premises that may be open, which may be able support the type of operations proposed.

Zoning Bylaw:

The subject property is zoned RS-3 (One Family Rural Residential) and is designated *Agricultural* in the Official Community Plan (OCP). The RS-3 (One Family Rural Residential) zone does not allow for an Assembly Use, which includes the assembly of persons for charitable, philanthropic, cultural, or entertainment uses. Typically, an Assembly Use is permitted within Commercial or Institutional zones. Because this property is within the ALR, the ALC has authority over permitted uses, therefore the Non-Farm Use Application would need to be approved by the ALC prior to considering a Rezoning Application to allow for the Assembly Use. Should the ALC approve the Non-Farm Use Application, a

Rezoning Application would be required to allow the Assembly Use under the City's Zoning Bylaw. A Rezoning Application would go through the Public Hearing process and Council would have the authority to approve the Rezoning application or not. However, should Council forward this application to the ALC, there would be an implicit assumption that they will also support a future Rezoning Application.

d) Interdepartmental Implications:

The Business Licensing Department has outlined several concerns with the proposed use. Firstly, the existing single family dwelling is currently rented out and there are concerns with absentee land owners and commercial activity on a property. The owner has indicated that they are flexible and have a good relationship with their tenant and should the Assembly Use be approved by the ALC, they will ask the tenant if they want to continue to live there or not.

There are at least four neighbours that would be impacted by the proposed commercial activity. The *Noise Control Bylaw No.* 5122-1994 stipulates that you cannot disturb the peace rest and enjoyment of the neighborhood at any time. There are no curfews in place for this type of activity, meaning noise disturbance at any time is a Bylaw violation.

The applicant has not provided their proposal for the intended catering requirements, which will need to meet Fraser Health requirements in order to obtain a Business License. Additionally, the property appears to have a swimming pool. If the pool is for public use and is associated with an approved business, the pool may need to meet the standards of a Public Pool. The City would need to verify their intentions for the pool and the Public Health requirements that may apply.

The Building Department has indicated that the building must meet BC Building Code requirements for Assembly occupancy. The ALC Policy L-22 states that permanent facilities must not be constructed for any event activity, and that conversion of existing buildings and the construction associated with bringing them up to public assembly Building Code requirements is also deemed as the construction or erection of a permanent facility.

The Engineering Department has indicated that if fire suppression sprinklers are required, then the existing water service connection will need to be either replaced with a new water service connection or a have a water tank installed for the existing building. The property is located outside of Metro Vancouver's Urban Containment Boundary, therefore the property will be serviced by a private septic system. The applicant will need to demonstrate that the septic system has the capacity for the proposed Assembly Use. Additionally, the existing storm drainage system onsite will need to address the three-tier stormwater management requirements from the Design Criteria Manual within the Subdivision and Development Servicing Bylaw No. 4800 – 1993, which will be confirmed at the Rezoning stage.

The Environmental Section has indicated that a tributary to Zirk Brook is located on the western portion of the property and an appropriate setback needs to be identified and protected (see Appendix E). A future Rezoning Application would also require a Watercourse Protection Development Permit.

2020-054-AL Page 4 of 5

e) Alternative:

The recommendation is not to forward the application to the ALC for consideration. Should Council support the proposed Assembly Use, Council may elect to forward this application to the ALC with a summary of Council's comments and the staff report. Council should be aware that by forwarding the application to the ALC, there would be the implicit assumption that Council will also support the future Rezoning Application. However, Council would reserve the right to consider all feedback received during a Public Hearing.

CONCLUSION:

This Non-Farm Use application is the first step in number of steps required in order to change the use of this property. The recommendation is not to forward this application to the ALC. Should Council allow the application to proceed to the ALC for consideration, and the ALC approves the use, then a Rezoning Application would be required, along with Building Permits to upgrade the buildings for the Assembly Use, and Business Licensing requirements, including meeting Fraser Health's requirements.

"Original signed by Michelle Baski"

Prepared by: Michelle Baski, AScT, MA Planner

"Original signed by Chuck Goddard"

Reviewed by: Charles R. Goddard, BA, MA
Director of Planning

"Original signed by Christine Carter"

Approved by: Christine Carter, M.PL, MCIP, RPP

GM Planning & Development Services

"Original signed by Al Horsman"

Concurrence: Al Horsman

Chief Administrative Officer

The following appendices are attached hereto:

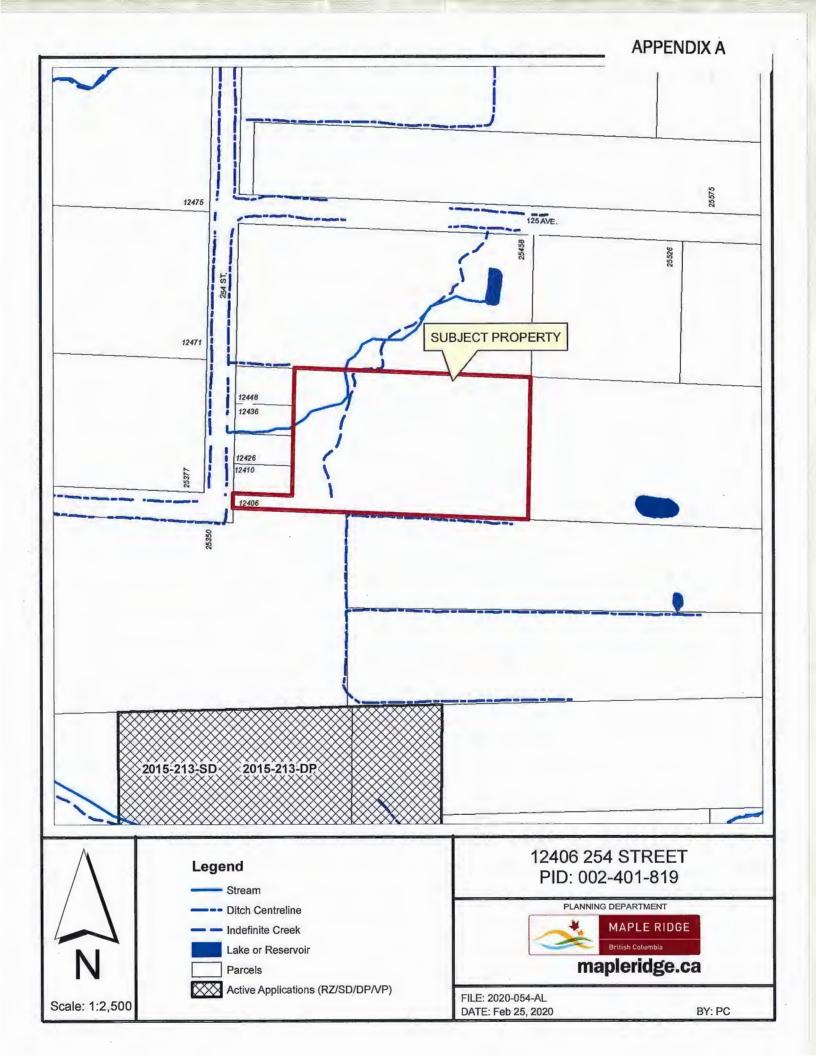
Appendix A - Subject Map

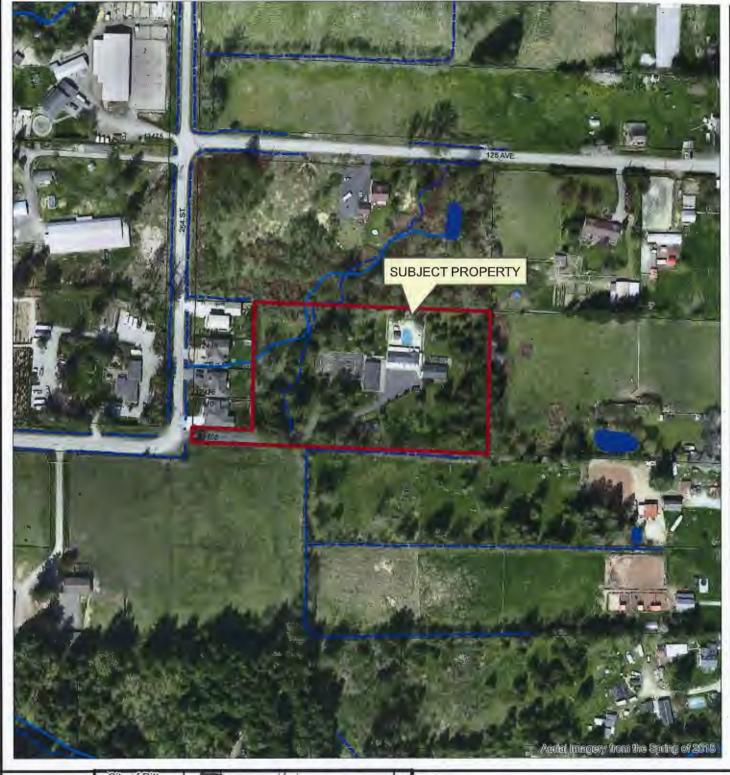
Appendix B - Ortho Map

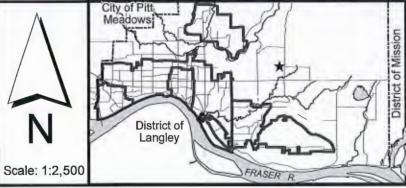
Appendix C - ALC Policy L-22 on Gatherings for an Event in the ALR

Appendix D - Proposed Business Plan and Site Plan

Appendix E - Environmental Context Map







12406 254 STREET PID: 002-401-819

PLANNING DEPARTMENT



mapleridge.ca

FILE: 2020-054-AL DATE: Feb 25, 2020

BY: PC



ACTIVITIES DESIGNATED AS A PERMITTED NON-FARM USE:

GATHERING FOR AN EVENT IN THE AGRICULTURAL LAND RESERVE

POLICY L-22

Amended April 2019 October 2016

This policy is intended to assist in the interpretation of the <u>Agricultural Land Commission Act</u>, 2002, (the "ALCA") and, BC Regulation 30/2019 <u>Agricultural Land Reserve Use Regulation</u>, (the "Use Regulation"). In case of ambiguity or inconsistency, the ALCA and Use Regulation will govern.

INTERPRETATION:

Gathering for an event is a permitted non-farm use in the Agricultural Land Reserve (ALR) and must not be prohibited by a local government bylaw as long as the event meets the conditions set out in the Use Regulation.

No more than 150 people may be in attendance and the event must be less than 24 hours in duration.

A maximum of 10 events of any type are permitted within a calendar year on a farm. For example, 5 weddings, 2 music concerts and 3 art shows. Where more than one farm business is being operated from a farm, the maximum 10 events applies. It is recommended that a record of events be maintained by the farmer including the type of event, date and number of attendees.

There is no requirement for these events to directly market or promote agricultural products grown on the farm and therefore are not considered agri-tourism events.

People hosting events must make every effort to avoid negative impacts to the use of agricultural land including but not limited to, damage to agricultural land and structures, noise that disturbs animals and livestock, trespass, vandalism, theft and blocking access to adjacent farm businesses.

Events may include weddings, private parties, corporate retreats, music concerts and concert series, music festivals, film and theatrical presentations, art shows, dance recitals, charitable and political fundraising events, dances, and sports events, so long as otherwise compliant with the Use Regulation. Any event that is not an agri-tourism event falls into this category.

The Use Regulation allows gathering for events in the ALR provided the land is assessed as "farm" under the <u>Assessment Act</u>. If the assessment changes, the use is no longer permitted. The farm may be comprised of one or several parcels of land owned or operated by a farmer as a farm business. The farm parcels should be contiguous or in the same general geographic area.

Permanent facilities must not be constructed or erected for any event activity. Permanent facilities include, but are not limited to: buildings or permanent structures, hard surface parking areas, concrete pads, structural foundations, retaining walls, permanent tents (erected for more than 90 days) and permanent alteration to the landscape (fill, gravel, berms, hills, dugouts, amphitheatres). The conversion of existing buildings and the construction associated with bringing them up to public assembly building code is also deemed as the construction or erection of a permanent facility. If permanent facilities are required, an application and approval of the Agricultural Land Commission (the "Commission") is necessary.

For the purposes of this policy, parking areas must not be permanent (asphalt, concrete, gravel, etc) and parking must not interfere with the farm's agricultural productivity. All vehicles visiting the farm for the event must be parked on site. To minimize impacting farm land, parking should be along field edges, adjacent to internal farm driveways and roads, and in farm yard areas or immediately adjacent to farm buildings and structures.

Personal family celebrations hosted by the farm owner where no fee is charged continue to be allowed.

This policy does not apply to agri-tourism activities. See Related Policies.

As per subsection 13(1)(e) of the Use Regulation, these conditions do not apply to alcohol production facilities (e.g. wineries, cideries, meaderies, breweries and distilleries) if the event(s) is held only in the ancillary food and beverage service lounge that has been developed in compliance with section 13(1)(b) of the Use Regulation or within the special event area under a special event area endorsement described in section 13(1)(c)(ii) of the Use Regulation. Section 17 of the Use Regulation and associated restrictions apply if the event(s) are held outside the lounge area or special event area. This means alcohol production facilities may host an unlimited number of events in their lounge area and special event area and an additional 10 events as per section 17 of the Use Regulation held outside the lounge area or special event area.

Local governments have the authority to regulate events with regard to structures and building occupancy (including determining if an existing farm building is appropriate for a gathering or requires upgrades for public assembly), parking, lighting, hours of operation, health and safety, noise, access for police, fire and emergency vehicles, etc. Local governments have the authority to require permits for events.

Events in excess of what is permitted under section 17 of the Use Regulation require an application pursuant to section 20(3) of the ALCA and approval of the Commission.

TERMS:

family event means an event attended by

- (a) family members, and
- (b) close personal friends or close business associates of family members

family member with respect to a person means

- (a) parents, grandparents and great grandparents,
- (b) spouse, parents of spouse and stepparents of spouse,
- (c) brothers and sisters,
- (d) children or stepchildren, grandchildren and great grandchildren, and
- (e)aunts, uncles, cousins, nephews and nieces

fee or other charge includes a gift in lieu of a fee or charge given in connection with the event

wedding means the ceremony of marriage or a marriage-like ceremony and/or the reception celebration

music festival means concert or concert series no more than 24 hours in duration

Unless defined in this policy, terms used herein will have the meanings given to them in the ALCA or the Use Regulation.

RELATED POLICY:

ALC Policy L-03 Activities Designated as Farm Use: Alcohol Production Facilities in the ALR

ALC Policy L-04 Activities Designated as a Farm Use: Agri-Tourism Activities in the ALR

REFERENCE:

Agricultural Land Reserve Use Regulation (BC Reg. 30/2019), Sections 1, 13, 14 and 17.

Definitions

Section 1 in this regulation:

"gathering for an event" means a gathering of people on agricultural land for the purpose of attending

- (a) a wedding, other than a wedding to which paragraph (c) (ii) applies,
- (b) a music festival, or
- (c) an event, other than
 - (i) an event held for the purpose of agri-tourism activity, or
 - (ii) the celebration, by residents of the agricultural land and those persons whom they invite, of a family event for which no fee or other charge is payable in connection with the event by invitees;

Alcohol Production

Section 13(1) In this section:

(e) gathering for an event, if the event is held only in the lounge referred to in paragraph (b) or the special event area under a special event area endorsement referred to in paragraph (c), and, for this purpose, section 17 [gathering for an event] does not apply;

Non-farm uses that may not be prohibited

Section 14 The non-farm uses referred under this Division may not be prohibited

- (a) by a local government enactment, or
- (b) by a first nation government law, if the activity is conducted on settlement lands.

Gathering for an event

Section 17 The use of agricultural land for the purpose of gathering for an event is permitted and may not be prohibited as described in section 14 if all of the following conditions are met:

- (a) the event is conducted on agricultural land that is classified as a farm under the Assessment Act;
- (b) no permanent facilities are constructed or erected in connection with the event;
- (c) parking for those attending the event
 - i. is available on that agricultural land,
 - ii. occurs only in connection with that event, and
 - iii. does not interfere with the productivity of that agricultural land;
- (d) no more than 150 people, excluding residents of the agricultural land and employees of the farm operation conducted on that agricultural land, are gathered on that agricultural land at one time for the purpose of attending the event;
- (e) the event is of no more than 24 hours in duration;
- (f) no more than 10 gatherings for an event of any type occur on that agricultural land within a single calendar year.

Agricultural Land Commission Act, S.B.C. 2002, c. 36, Section 1.

Definitions

Section 1(1)

"agricultural land" means land that

- (a) is included in the agricultural land reserve under section 15 (1.1), 17(3.1) or 45(1) of this Act, or
- (b) was included under a former Act as agricultural land or land in an agricultural land reserve,

Unless the land has been excluded from the agricultural land reserve under this Act of from an agricultural land reserve under a former Act;

PERIDOT GARDEN

Business Plan

TABLE OF CONTENTS

About the property

Proposed Business Plan

Event Type

Number of Attendants and Frequency of


Events

The reason for our application

ABOUT THE PROPERTY

Our farm is located at 12406 254

Street, Maple Ridge, the property is surrounded by trees providing both privacy and beautiful landscape.







Proposed Business Plan

We are proposing to operate the following non-farm use businesses

- Boutique Event Venues
- Pottery Studio







Proposed Event Types

The event type will be weddings, company
gatherings, art shows, and
other small social
gatherings etc.



Proposed Number of Attendants and Frequency of Events

As a small boutique event venue, we are proposing to accept

- 10 to 50 people per event, and
- 2 to 4 events per month

Why we apply



No farming land currently

Our property is more like a hobby farm instead of a real farm, the soil is not very suitable for growing vegetables or fruits



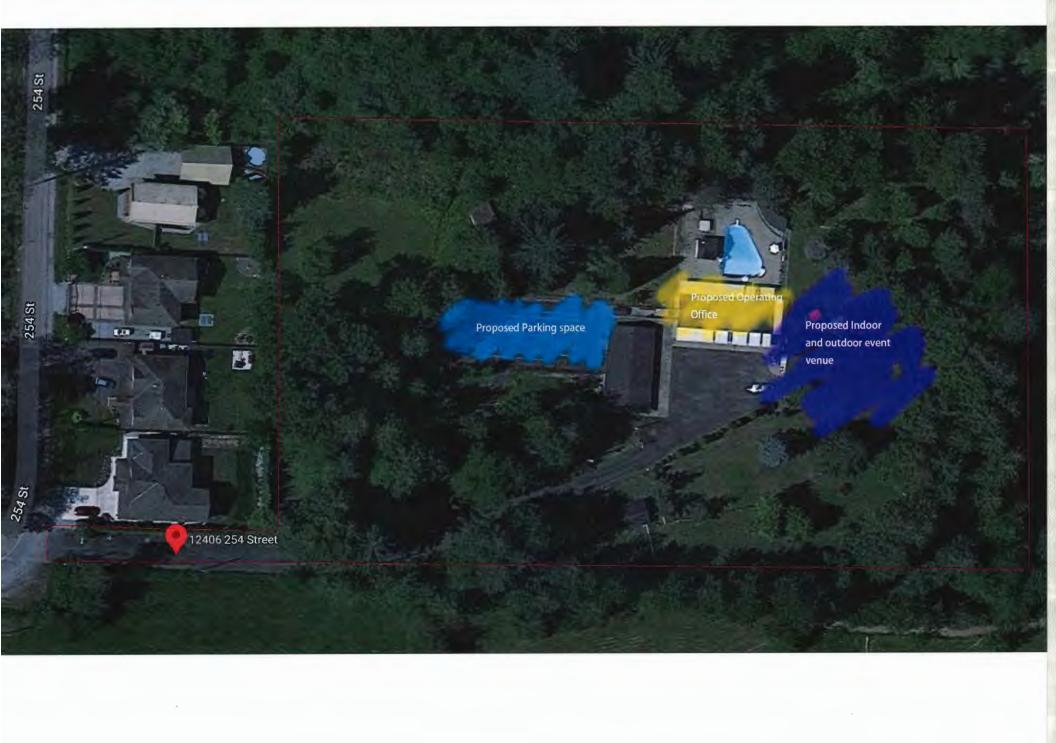
Private and away from neighbors

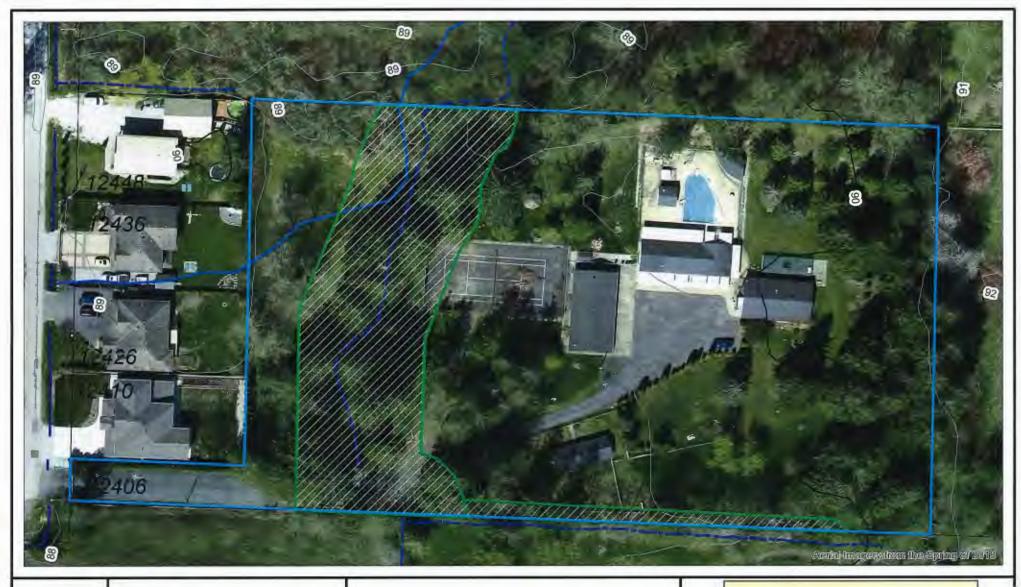
Our property is very private, surrounded by trees and away from neighbors' dwellings



Not so many small venue in our city

We don't really have any small venues in our city which can accommodate a tight event budget, we would like to create a cozy and comfort but also professional environment for small gatherings







Scale: 1:900

Preliminary Env. Context view of 12406 254 St.

The City of Maple Ridge makes no guarantee regarding the accuracy or present status of the information shown on this map.

PLANNING DEPARTMENT



mapleridge.ca

FILE: Subject Map 2018 DATE: Mar 31, 2020

BY: MP



mapleridge.ca

City of Maple Ridge

TO:

His Worship Mayor Michael Morden

MEETING DATE: May 19, 2020

and Members of Council

2019-421-RZ

FROM: Chie

Chief Administrative Officer

MEETING: CoW

FILE NO:

SUBJECT:

First Reading

Zone Amending Bylaw No. 7641-2020;

21197 Cook Avenue

EXECUTIVE SUMMARY:

An application has been received to rezone the subject property, located at 21197 Cook Avenue, from RS-1 (One Family Urban Residential) to RS-1b (One Family Urban (Medium Density) Residential), to permit a future subdivision of two lots of approximately 624.6m² in area. To proceed further with this application additional information is required as outlined below.

Pursuant to the Community Amenity Contribution (CAC) Program policy, this application is subject to contributing to the program in the amount of \$5,100.00 for the additional lot, as the original lot is exempt when a subdivision is proposing fewer than three lots.

RECOMMENDATIONS:

- 1. That Zone Amending Bylaw No. 7641-2020 be given first reading; and
- 2. That the applicant provide further information as described on Schedules B of the Development Procedures Bylaw No. 5879–1999, along with the information required for a Subdivision application.

DISCUSSION:

a) Background Context:

Applicant:

Hatef Amoli

Owner:

Morteza Amoli

Legal Description:

Lot 383, District Lot 249, Group 1, New Westminster District

Plan 55642

OCP:

Existing:

Urban Residential

Proposed:

Urban Residential

Zoning:

Existing:

RS-1 (One Family Urban Residential)

Proposed:

RS-1b (One Family Urban (Medium Density) Residential)

Surrounding Uses:

North:

Use:

One Family Residential

Zone:

RS-1b (One Family Urban (Medium Density) Residential)

Designation:

Urban Residential

South:

Use:

One Family Residential

Zone:

RS-1 (One Family Urban Residential)

Designation:

Urban Residential

East:

Use:

One Family Residential

Zone:

RS-1 (One Family Urban Residential)

Designation:

Urban Residential

West:

Use: One Family Residential

Zone:

RS-1 (One Family Urban Residential)

Designation:

Urban Residential

Existing Use of Property: Proposed Use of Property:

One Family Residential use One Family Residential use

Site Area:

1250 m2 (0.3 acres)

Access:

Cook Avenue

Servicing requirement:

Urban Standard

b) Site Characteristics:

The subject property is located on Cook Avenue, an infill location which is generally flat and approximately $1250~\text{m}^2$ (0.3 acres) in size. The subject property is bounded by single family residential lots close to Laity Street and Dewdney Trunk Road. There are no other development applications in the vicinity. The subject property is landscaped with shrubs in the front yard and trees in the back yard.

c) Project Description:

The applicant has requested to rezone the subject property from RS-1 (One Family Urban Residential) to RS-1b (One Family Urban (Medium Density) Residential), to permit a future subdivision of two lots of approximately 624.6m² in area (See Appendices A and B).

Pursuant to the Community Amenity Contribution (CAC) Program policy, this application is subject to contributing to the program in the amount of \$5,100.00 for the additional lot, as the original lot is exempt when a proposed subdivision is fewer than three lots.

At this time, the current application has been assessed to determine its compliance with the Official Community Plan (OCP) and requires only a land use assessment. Detailed review and comments will be sought once full application packages have been received. A more detailed analysis and further reports will be required prior to second reading. Such assessment may impact proposed lot boundaries and yields, OCP designations and Bylaw particulars, and may also require application for further development permits.

d) Planning Analysis:

Official Community Plan:

The development site is currently designated *Urban Residential*, and an OCP amendment will not be required to allow the proposed RS-1b (One Family Urban (Medium Density) Residential) zoning.

Zoning Bylaw:

The current application proposes to rezone the property located at 21197 Cook Avenue from RS-1 (One Family Urban Residential) to RS-1b (One Family Urban (Medium Density) Residential) (see Appendix C) to permit a future subdivision into two residential lots (see Appendix D). The current lot size is 1250 m², and the minimum lot size for the proposed RS-1b (One Family Urban (Medium Density) Residential) zone is 557 m². Any variations from the requirements of the proposed zone will require a Development Variance Permit application, although none is anticipated at this time.

The existing RS-1 (One Family Urban Residential) zoning in the area and the proposed RS-1b (One Family Urban (Medium Density) Residential) zoning both have a maximum building height of 11.0 m 36.0 ft.). However, the existing homes on the surrounding lots are typically under 9.5 m (31.2 ft.) in height. Thus, Council may wish to consider imposing a height restriction of 9.5 m (31.2 ft.) on the subject site through regisration of a restrictive covenant as a condition of zoning adoption.

Development Permits:

No Development Permits are required for the subject proposal.

Advisory Design Panel:

The Advisory Design Panel is not required to review the subject proposal prior to second reading.

Development Information Meeting:

Due to the number of proposed single family residential lots, a Development Information Meeting is not required for this application.

e) Interdepartmental Implications:

In order to advance the current application after first reading, comments and input will be sought from the various internal departments and external agencies listed below:

- a) Engineering Department;
- b) Operations Department;
- c) Fire Department;
- d) Building Department;
- e) Ministry of Transportation and Infrastructure; and
- f) Canada Post.

The above list is intended to be indicative only and it may become necessary, as the application progresses, to liaise with agencies and/or departments not listed above.

This application has not been forwarded to the Engineering Department for comments at this time; therefore, an evaluation of servicing and site access requirements has not been undertaken. It is anticipated that this evaluation will take place between first and second reading.

2019-421-RZ Page 3 of 4

f) Development Applications:

In order for this application to proceed the following information must be provided, as required by *Development Procedures Bylaw No.* 5879–1999 as amended:

- 1. A complete Rezoning Application (Schedule B); and
- 2. A Subdivision Application.

The above list is intended to be indicative only, other applications may be necessary as the assessment of the proposal progresses.

CONCLUSION:

The development proposal is in compliance with the OCP, therefore, it is recommended that Council grant first reading subject to additional information being provided and assessed prior to second reading.

It is recommended that Council not require any further additional OCP consultation.

The proposed layout has not been reviewed in relation to the relevant bylaws and regulations governing subdivision applications. Any subdivision layout provided is strictly preliminary and must be approved by the Approving Officer.

"Original signed by Mark McMullen" for

Prepared by: Therese Melser
Planning Technician

"Original signed by Chuck Goddard"

Reviewed by: Charles R. Goddard, BA, MA
Director of Planning

"Original signed by Christine Carter"

Approved by: Christine Carter, M.PL, MCIP, RPP
GM Planning & Development Services

"Original signed by Al Horsman"

Concurrence: Al Horsman

Chief Administrative Officer

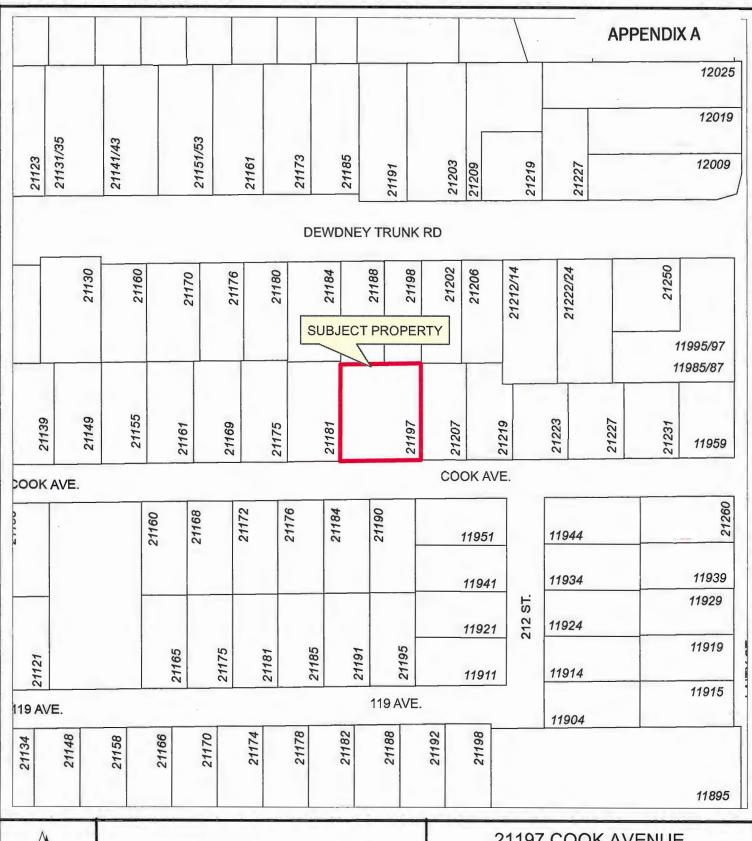
The following appendices are attached hereto:

Appendix A – Subject Map

Appendix B - Ortho Map

Appendix C - Zone Amending Bylaw No. 7641-2020

Appendix D - Proposed Site Plan





Scale: 1:1,500

21197 COOK AVENUE PID: 004-802-951

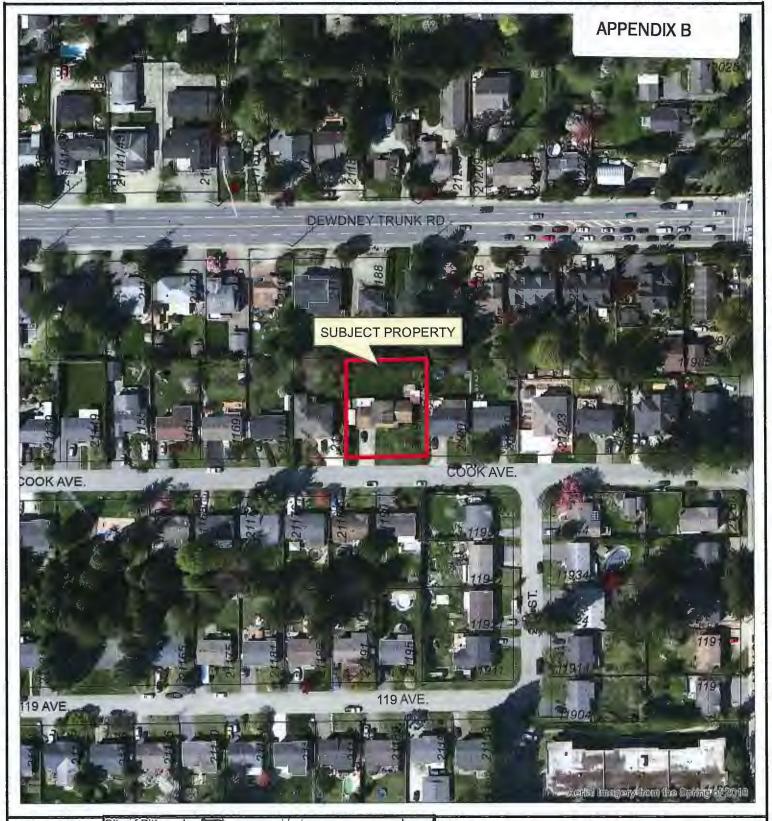
PLANNING DEPARTMENT

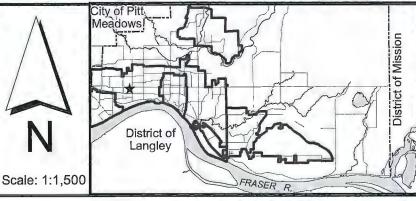


mapleridge.ca

FILE: 2019-421-RZ DATE: Dec 18, 2019

BY: AC





21197 COOK AVENUE PID: 004-802-951

PLANNING DEPARTMENT



mapleridge.ca

FILE: 2019-421-RZ DATE: Dec 18, 2019

BY: AC

CITY OF MAPLE RIDGE BYLAW NO. 7641-2020

A Bylaw to amend Map "A" forming part of Zoning Bylaw No. 3510 - 1985 as amended

| WHEREAS, it is deemed expedient to | amend Maple Ridge | Zoning Bylaw No. | 3510 - 1985 as |
|------------------------------------|-------------------|------------------|----------------|
| amended; | | | |

NOW THEREFORE, the Municipal Council of the City of Maple Ridge enacts as follows:

| 1. | This Bylaw may | be cited as "I | Maple Ridge Z | one Amending B | ylaw No. 7641-2020. |
|----|----------------|----------------|---------------|----------------|---------------------|
| | | | | | |

| That parcel or tract of land and premises known and described as: |
|---|
|---|

Lot 383 District Lot 249 Group 1 New Westminster District Plan 55642

and outlined in heavy black line on Map No. 1836 a copy of which is attached hereto and forms part of this Bylaw, is hereby rezoned to RS-1b (One Family Urban (Medium Density) Residential).

3. Maple Ridge Zoning Bylaw No. 3510 - 1985 as amended and Map "A" attached thereto are hereby amended accordingly.

| READ a first time the d | ay of | , 20 |
|----------------------------------|--------------|--------------------------------------|
| READ a second time the | day of | , 20 |
| PUBLIC HEARING held the | day of | , 20 |
| READ a third time the | day of | , 20 |
| APPROVED by the Ministry or , 20 | f Transporta | ation and Infrastructure this day of |
| ADOPTED, the day of | | , 20 |
| | | |
| PRESIDING MEMBER | | CORPORATE OFFICER |

| | LIVIP | 11124 | 621 | 63 | | P 534 | 20 | | | | , P | 15078 | | E |
|-----------------------------|--------------------------------|----------------------|-----------|--|------------------|-----------|-------|--------------|-------------|-------------------|------------|--|------------|--|
| 327 | 21131/35 | 21141/43 | NWS 16029 | 62 3 | | 332 | 333 | B 1 | P 10831 | | | P 1852 | | J 12019 J 063 12009 |
| 21123 | 2113 | 2114 | m Z | 2116 | 21161 | 21173 | 21185 | 21191 | P 21203 | 21209 | O 21219 | 21227 | | em 1 |
| DEWDNEY TRUNK ROAD RW 76801 | | | | | | | | | | | | | | |
| LMS 3982 LMP 41282 | Rem [?] E 1/2 B | 25 c 8 c 21160 | P 69334 | 1 | 2 | 20181 | 1 | 2 2 4 4 3 0 | 1 | 21206 | 21212/14 | 42222224 42222224 42222224 42222224 | 354 45 | 4 59 5752 59 21220 60 11995797 |
| | Ţ —— | 46825 | | | 2236 | LMP 2 | | 74430 | | 506 | 457 | 458 | 46 | 60 ^{11995/97} _{11985/87} |
| 285 285 | 286 67117 | д 357 357122 | 287 | 4565 288 | 289 | 2 | | 55642 383 | 348 | 349 | 350 | P 46 351 27272 | 134 34 | 52 353 11959 |
| соок | | | | | 1 (| N | 2 | | LMP 2 | | | RW 44 | 250 | COOK AVE. |
| 303 | | | 09112 | 21168 | 27172 | 9/1/307 | 808 | 27309 | P 470 36 | 008 2 11951 | | P 47008 363 ₁₁₉₄₄ | 3 | P 43658 9 212 212 |
| 9 | PAR | :K | P | 45659 |) | | P 45 | 659 | 8 36 | 1 11941 | | 364 11934 | 47008 | 18213 11939 187 11929 |
| 246 | 273 | 3 | 247 | 248 | 249 ² | 30 250 | 251 | 252 | ₽ 36 | 0 11921 | 212 ST. | 365 11924 | Д 4 | 214 ¹¹⁹²⁹ |
| 21121 | | | 21165 | 21175 | 21181 | 21185 | 21191 | 21195 | 35 | 9 | | 366 11914 | | 11919 |
| 119 AV | E. | | | | - | | 119 | AVE. | | | _ | P 4565 318 11904 | 9 | 1 11915 1 216 |
| 1134 | 1148 | 1158 | 1166 | 21170 | 21174 | 21178 | 21182 | 21188 | 21192 | 21198 | | Α | | RW 44250 |

MAPLE RIDGE ZONE AMENDING

Bylaw No. 7641-2020

Map No. 1836

From: RS-1 (One Family Urban Residential)


To: RS-1b (One Family Urban (Medium Density) Residential)



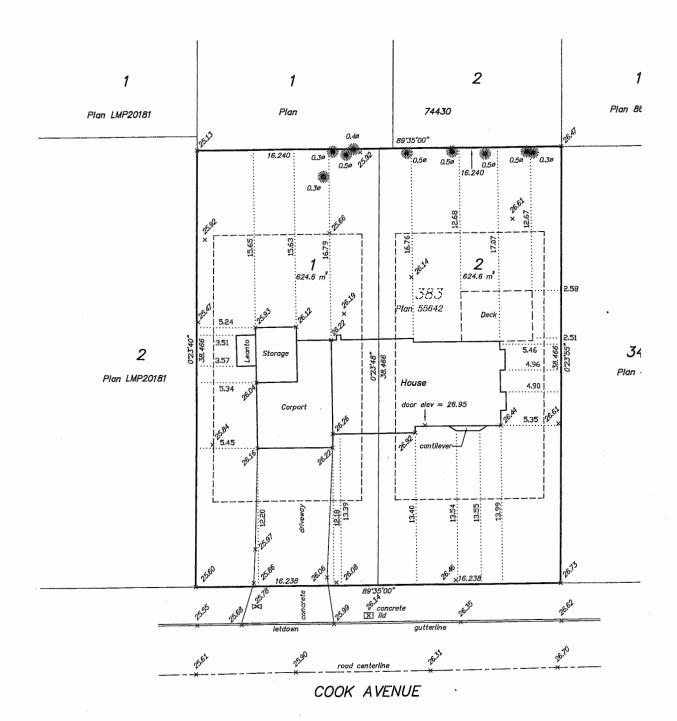


APPENDIX D

TOPOGRAPHICAL AND PROPOSED SUBDIVISION PLAN OF LOT 383, DISTRICT LOT 249, GROUP 1, NEW WESTMINSTER DISTRICT, PLAN 55642



PARCEL IDI CIMC ADDI



307 308 309 362 45659 Plan 47008



City of Maple Ridge

TO: His Worship Mayor Michael Morden MEETING DATE: May 19, 2020

and Members of Council

FILE NO:

2020-065-RZ

FROM:

Chief Administrative Officer

MEETING:

CoW

SUBJECT:

First Reading

Zone Amending Bylaw No. 7645-2020

22323, 22335, and 22345 Callaghan Avenue

EXECUTIVE SUMMARY:

An application has been received to rezone the subject properties, located at 22323, 22335, and 22345 Callaghan Avenue, from RS-1 (One Family Urban Residential) to CD-3-20 (Comprehensive Development), to permit the future construction of a six-storey, market-oriented, apartment building with approximately 59 residential units and approximately 651 m² (7,008 ft²) of ground floor commercial space. The subject application is proposing a six-storey structure, which exceeds the height policy for the Port Haney Multi-Family, Commercial and Mixed-Use designation within the Town Centre Area Plan in the Official Community Plan and as such, the applicant is requesting a text amendment to the OCP for the increase in height.

The three subject properties are identified on the 2018 Heritage Inventory (see Appendix F) wherein it is noted that together these properties comprise "a group of contiguous houses on Callaghan Avenue that recall the early appearance of the residential areas of Port Haney". The applicant is proposing to remove the three heritage houses (move or demolish) to accommodate the six-storey structure and underground parking and is offering compensation to the City in the amount of \$500,000 towards restoration work on a City-owned heritage site.

Pursuant to Council policy, this application is subject to the Community Amenity Contribution Program at a rate of \$3,100.00 per apartment dwelling unit, for an estimated amount of \$182,900.00. The cash contribution total for the additional density, from 1.8 FSR to 3.15 FSR, which equates to 3,570 m² (38,427 ft²) of added floor area, would be approximately \$576,412.00. To proceed further with this application additional information is required as outlined below.

RECOMMENDATIONS:

- 1. In respect of Section 475 of the Local Government Act, requirement for consultation during the development or amendment of an Official Community Plan, Council must consider whether consultation is required with specifically:
 - The Board of the Regional District in which the area covered by the plan is located, in the case of a Municipal Official Community Plan;
 - The Board of any Regional District that is adjacent to the area covered by the plan; ii.
 - The Council of any municipality that is adjacent to the area covered by the plan;
 - iv.
 - Boards of Education, Greater Boards and Improvements District Boards; and ٧.
 - The Provincial and Federal Governments and their agencies.

and in that regard it is recommended that no additional consultation be required in respect of this matter beyond the early posting of the proposed Official Community Plan amendments on the City's website, together with an invitation to the public to comment, and:

- That Zone Amending Bylaw No. 7645-2020 be given first reading; and
- 3. That the applicant provide further information as described on Schedules A, C and D and of the Development Procedures Bylaw No. 5879-1999.

DISCUSSION:

Background Context: a)

Applicant:

Studio One Architecture Inc.

Legal Descriptions:

Lot 11 Block 6 District Lot 398 Group 1 New Westminster

District Plan 155

Lot 12 Block 6 District Lot 398 Group 1 New Westminster

District Plan 155

Parcel A District Lot 398 Group 1 New Westminster District Plan

82887 Except Part in Plan EPP85876

OCP:

Existing:

Proposed:

Port Haney Multi-Family, Commercial and Mixed-Use

Port Haney Multi-Family, Commercial and Mixed-Use

Zoning:

Existing:

Proposed:

RS-1 (One Family Urban Residential) CD-3-20 (Comprehensive Development)

Surrounding Uses:

North:

Use:

Single Family Residential

Zone:

RS-1 (One Family Urban Residential); currently under

application 2019-268-RZ to rezone to RM-2 for an Apartment

and Commercial use

Designation:

Port Haney Multi-Family, Commercial and Mixed-Use

South:

Use: Zone:

Designation:

CRM (Commercial/Residential)

East:

Use:

Port Haney Multi-Family, Commercial and Mixed-Use

Zone:

Callaghan Park

P-1 (Park and School)

Designation:

West:

Use:

Haney Bypass and Treatment Centre

Zone: Designation: P-2 (Special Institutional)

Low-Rise Apartment

Existing Use of Properties:

Single Family Residential

Proposed Use of Properties:

Multi-Family Residential and Commercial

Site Area:

2,629 m² (0.65 acres)

Access:

Callaghan Street and rear lane

Servicing requirement:

Urban Standard

b) Site Characteristics:

The three subject properties are located on the north side of Callaghan Avenue, east of the Haney Bypass and west of Callaghan Park. The subject properties are relatively flat and have some trees located along the perimeter of each lot. There are currently single family houses located on each property that are listed on the 2018 Heritage Inventory (see Appendix F) and are proposed for removal as a condition of final reading (see Appendices A and B).

c) Project Description:

The application proposes to rezone the subject properties from RS-1 (One Family Urban Residential) to a new CD-3-20 (Comprehensive Development) zone to permit the future construction of a six-storey apartment building, with approximately 59 residential units and approximately 651 m² (7,008 ft²) of ground-floor commercial space. The proposed residential portion of the building will consist of a mix of one, two, and three bedroom units, providing different options for varying family sizes. The proposed development will contain one level of underground parking for the residential component, with access to the underground parking located from Callaghan Avenue. Surface parking is provided for the ground-floor commercial uses and residential visitor parking to the rear of the site

The proposed building will consist of wood-frame construction on top of a concrete podium. The ground-floor of the building will provide the commercial uses, including retail stores, creating a pedestrian-orientated environment. These storefronts will be recessed from the building face with a continuous canopy overhead as protection from the elements. The podium will consist of textured siding, glass, steel, and wood accents; while upper floors will utilize vertical elements clad in brick. The sixth floor of the building will be recessed slightly to scale down the height. The building also steps down in the southeast corner as a transition to the adjacent Callaghan Park.

The three subject properties are identified on the 2018 Heritage Inventory; however, the structures are proposed for removal (move or demolish) as part of this development application, with compensation to be provided by the developer, in the amount of \$500,000. This compensation amount will be put towards the long-term maintenance and upkeep of other heritage properties owned by the City, and located in the Port Haney area. Through discussions with the Parks, Recreation and Culture Department, it was determined the City has no further financial capacity to maintain additional heritage structures. The contribution provided by the developer will assist the City in maintaining current heritage structures. Alternatively, the developer could offer the structures to the larger community as a Detached Garden Suite or as an accessory residential structure, at no cost.

At this time, the current application has been assessed to determine its compliance with the Official Community Plan (OCP) and provide a land use assessment only. Detailed review and comments will need to be made once full application packages have been received. A more detailed analysis and further reports will be required prior to second reading. Such assessment may impact proposed lot boundaries and yields, OCP designations and Bylaw particulars, and may require application for further development permits.

d) Planning Analysis:

Official Community Plan:

The subject properties are located in the Port Haney and Waterfront Precinct of the Town Centre Area Plan. The OCP identifies this precinct as "a vital walkable link to key destinations including the Fraser River waterfront and the West Coast Express train station". The OCP also states that "Port Haney's

historic roots, heritage character, waterfront access, green space and river and mountain views should be maintained and enhanced with any new development".

The subject properties are designated *Port Haney Multi-Family, Commercial and Mixed-Use.* Policy 3-38, within the *Town Centre Area Plan*, states that the height of structures in this designation should be in the range of three (3) to four (4) storeys, with the requirement that at least 90% of parking is to be located underground. The subject application generally complies with the *Port Haney Multi-Family, Commercial and Mixed-Use* policy requirements; however, the proposal for a six-storey building will require a text amendment to the OCP to allow the additional two storeys above the maximum four storeys permitted. Six-storey structures with ground-floor commercial uses are becoming increasingly common in the Town Centre, and have been preferred by both Council and the development community, where possible.

Amending the OCP Policy 3-38 to allow up to six-storeys would then permit all sites designated *Port Haney Multi-Family, Commercial and Mixed-Use* to build to the increased height. An increase in height could be supported if an applicant demonstrates a community benefit can be achieved, and that adverse impacts due to: shadowing, change in neighbourhood character, view obstruction, and other negative impacts, are sufficiently mitigated.

Therefore, the following text amendment (see underlined text) is proposed to Policy 3-38 in the *Town Centre Area Plan*:

3-38 Low-rise Multi-Family Apartment, Commercial, and Mixed-Use in Port Haney should be a minimum of three (3) storeys and a maximum of four (4) storeys in height, with at least 90% of required parking provided underground. In instances where it is demonstrated that shadowing, neighbourhood character, view obstruction and other negitive impacts are sufficiently mitigated, the height may be increased up to six (6) storeys.

If the applicant can demonstrate, through detailed plans and review by the Advisory Design Panel, that the conditions outlined above can be achieved, Council could entertain a six-storey structure when the Development Permit application is considered later in the process. The proposed application would be recognized as a 'gateway development', which may lead to future development applications in the area.

The necessary OCP text amending bylaw will be brought forward for first and second reading with the second reading report for this rezoning application. It should be noted there is a rezoning application located directly north of the subject application, 2019-268-RZ, that is proposing the same text amendment to the OCP to allow an increase in height to six-storeys within the *Port Haney Multi-Family, Commercial and Mixed-Use* designation. Application 2019-268-RZ was granted first reading at the March 31, 2020 Council meeting. If the OCP amendment is supported in either application, it will be implemented with whichever application receives final reading first.

The following *Town Centre Area Plan* policies also apply to this proposal:

Policy 3-1 An increase in residential and commercial density is encouraged in the Town Centre [...] Land-use should include a mix of housing types catering to various demographics, including affordable and special needs housing, within walking distance to a broad mixture of uses, including shops, services, cultural facilities, and recreation.

2020-065-RZ Page 4 of 9

Policy 3-11 Viewscape studies may be required for proposed buildings greater than three (3) storeys in height, where views may be impacted towards Golden Ears peaks to the north and the Fraser River to the south...

Policy 3-12 High density development that is four or more storeys in height may be required to include a shadow study in consideration of adjacent sites to address potential impacts on available daylight. Consideration should also be given to the privacy of residents in existing buildings.

Policy 3-16 Principles of CPTED (Crime Prevention through Environmental Design) should be applied, particularly to the internal spaces and finishing of all parking garage structures.

Policy 3-34 Maple Ridge will continue to encourage the conservation and designation of heritage properties recognized as having heritage value.

Policy 3-35 Adaptive re-use of heritage properties is encouraged to enable the longevity of use and ongoing conservation of historical resources.

Policy 3-40 Within a Mixed-Use development, retail, service, and entertainment uses shall be encouraged at grade with office and residential uses encouraged above-grade.

In addition to these policies, a range of environmentally sustainable policies in the *Town Centre Area Plan* would also apply to this application:

Policy 2-5 Incorporating Rainwater Management practices into on-site and off-site development will be encouraged [...]. Some examples of Rainwater Management practices include:

- bioretention areas;
- rainwater gardens;
- bioswales;
- andscaped curb bulges on street right-of-ways;
- rainwater harvest for irrigation; and
- green roofs.

Policy 2-9 The use of plant and tree species that are suited for Maple Ridge climate and that will attract local songbirds and pollinating insects species [...] will be encouraged in public and private development;

The applicant will be required to provide some of these measures as part of the development.

Affordable, Rental and Special Needs Housing

Chapter 3 of the OCP for Neighbourhoods and Housing identifies several matters related to housing affordability. Housing affordability is of particular interest for both homeowners and renters living in the community. In order to address housing affordability, rental and special needs housing, the OCP encourages provisions through the policy:

Policy 3-33 Maple Ridge will encourage housing that incorporates "age-in-place" concepts and seniors housing designed to accommodate special needs.

As this project is market-oriented, no rental units are proposed at this time. However, some units are likely to be used as rental units by owners.

Heritage Inventory:

The Heritage Inventory is a document that provides a consolidated list of the City's heritage resources. This Heritage Inventory helps to identify candidates for more formal listings, protection and recognition. It should be noted that the Heritage Inventory does not provide any legal protection for the heritage resource.

The subject properties are listed on the 2018 Heritage Inventory, where it is noted that they comprise "a group of contiguous houses on Callaghan Avenue that recall the early appearance of the residential areas of Port Haney". A draft 'Statement of Significance' (SOS) was provided for the three subject properties (see Appendix G), which has identified the heritage value and character-defining elements of each property. Some of the key heritage aspects from the SOS are listed below:

- <u>22323 Callaghan Avenue</u>, <u>Ridd Residence</u>: built in 1912, an example of early residential development in Port Haney and early Vernacular architecture.
- <u>22335 Callaghan Avenue</u>, <u>Beckett Residence</u>: built in 1922 with representation of interwar development of Port Haney and late Craftsman architecture.
- <u>22345 Callaghan Avenue</u>, <u>Storey Residence</u>: built in 1932 with representation of interwar development of Port Haney and Romantic Period Revival architecture.

The proposed high density commercial mixed-use is supported at this location within the *Port Haney, Multi-Family, Commercial and Mixed-Use* designation, as it closely aligns with the existing Area Plan policies. With respect to the heritage value that has been identified on all three properties, none of them have any level of heritage protection that could be enforced (such as a Heritage Designation Bylaw) or leveraged through this development application (such as a listing on the Community Heritage Register), and the applicant is not looking for a use that is not currently permitted or a density that is not already being considered in Port Haney (wherein a Heritage Revitalization Agreement might have been negotiated). As such, in order to achieve the proposed level of density for the site, the existing heritage structures would require removal, as the total site area cannot accommodate the proposed building and the existing structures.

Housing Action Plan:

The City's Housing Action Plan (HAP) was endorsed by Council in 2014. It seeks to increase access to "safe, affordable, and appropriate housing that meets the diverse and changing needs of the community". The HAP also speaks of the need to provide a range of non-market, affordable and special needs housing. This was reaffirmed with the endorsement of the Housing Action Plan Implementation Framework in September, 2015.

Adaptable Housing:

Adaptable housing units will be provided through the subject application. The construction cost of these units is slightly higher and permits the unit to be modified to higher standards of accessibility based on the changing needs of the occupant. The developer has identified that approximately four units will be constructed as adaptable.

Citywide Community Amenity Program:

The City-wide Community Amenity (CAC) Program approved by Council on March 14, 2016 and amended on December 14, 2017, applies to this project over and above any proposed density bonus. A voluntary contribution of \$3,100 per apartment unit, totaling \$182,900.00, is required for this project as a condition of final reading.

Zoning Bylaw:

The current application proposes to rezone the subject properties from RS-1 (One Family Urban Residential) to CD-3-20 (Comprehensive Development) (see Appendix C) to permit a mixed-use development consisting of ground-floor commercial and approximately 59 residential units above (see Appendices D and E).

Although the application will be utilizing a Comprehensive Development zone (CD-3-20), density numbers have been based on the RM-2 (Medium Density Apartment Residential District) zone, with a maximum Floor Space Ratio of 1.8. The current application is proposing an FSR of 3.15, which exceeds the maximum allowable density by 1.35 FSR, or approximately 3,570 m² (38,428 ft²). Based on the density bonus regulations, whereby bonus floor space can be achieved in exchange for the provision of \$161.46 per m² (\$15 per ft²), the proposed additional density for the apartment use would yield approximately \$576,412.00.

Any variations from the requirements of the proposed zone will require a Development Variance Permit application, and will be the subject of a future report to Council.

Development Permits:

Pursuant to Section 8.11 of the OCP, a Town Centre Development Permit application is required for all multi-family residential, flexible mixed-use and commercial development located in the Town Centre.

The proposal is subject to the following Key Guideline concepts of the *Port Haney and Waterfront Precinct*.

- 1. Promote Port Haney and Waterfront as an important heritage, tourism-oriented area.
- 2. Provide a pedestrian-oriented, mixed-use commercial and residential environment.
- 3. Enhance the heritage quality, character and vibrancy of Port Haney and the Waterfront.
- 4. Capitalize on important views.
- 5. Provide outdoor space.
- 6. Provide climate appropriate landscaping and green infrastructure.
- 7. Maintain street interconnectivity.

Advisory Design Panel:

A Town Centre Development Permit is required and must be reviewed by the Advisory Design Panel prior to second reading.

Development Information Meeting:

A Development Information Meeting is required for this application. Prior to second reading the applicant is required to host a Development Information Meeting in accordance with Council Policy 6.20.

e) Interdepartmental Implications:

In order to advance the current application after first reading, comments and input will be sought from the various internal departments and external agencies listed below:

- a) Engineering Department;
- b) Operations Department;
- c) Fire Department;
- d) Building Department;
- e) Parks Department;
- f) School District;

- g) Ministry of Transportation and Infrastructure; and
- h) Canada Post.

The above list is intended to be indicative only and it may become necessary, as the application progresses, to liaise with agencies and/or departments not listed above.

This application has not been forwarded to the Engineering Department for comments at this time; therefore, an evaluation of servicing and site access requirements have not been undertaken. We anticipate that this evaluation will take place between first and second reading.

f) Early and Ongoing Consultation:

In respect of Section 475 of the *Local Government Act* for consultation during an OCP amendment, it is recommended that no additional consultation is required beyond the early posting of the proposed OCP amendments on the City's website, together with an invitation to the public to comment.

g) Development Applications:

In order for this application to proceed, the following information must be provided, as required by Development Procedures Bylaw No. 5879–1999, as amended:

- 1. An OCP Amendment Application (Schedule A);
- 2. A complete Rezoning Application (Schedule C); and
- 3. A Town Centre Development Permit Application (Schedule D).

The above list is intended to be indicative only, other applications may be necessary as the assessment of the proposal progresses.

2020-065-RZ Page 8 of 9

CONCLUSION:

The development proposal is in compliance with the OCP; however an OCP amendment is proposed and supported to allow for a six-storey structure in the Port Haney Multi-Family, Commercial and Mixed-Use designation. Therefore, it is recommended that Council grant first reading subject to additional information being provided and assessed prior to second reading.

"Original signed by Mark McMullen"

for

Prepared by:

Adam Rieu Planner 1

"Original signed by Chuck Goddard"

Reviewed by:

Charles R. Goddard, BA, MA

Director of Planning

"Original signed by Christine Carter"

Approved by:

Christine Carter, M.PL, MCIP, RPP

GM Planning & Development Services

"Original signed by Al Horsman"

Concurrence: Al Horsman

Chief Administrative Officer

The following appendices are attached hereto:

Appendix A - Subject Map

Appendix B - Ortho Map

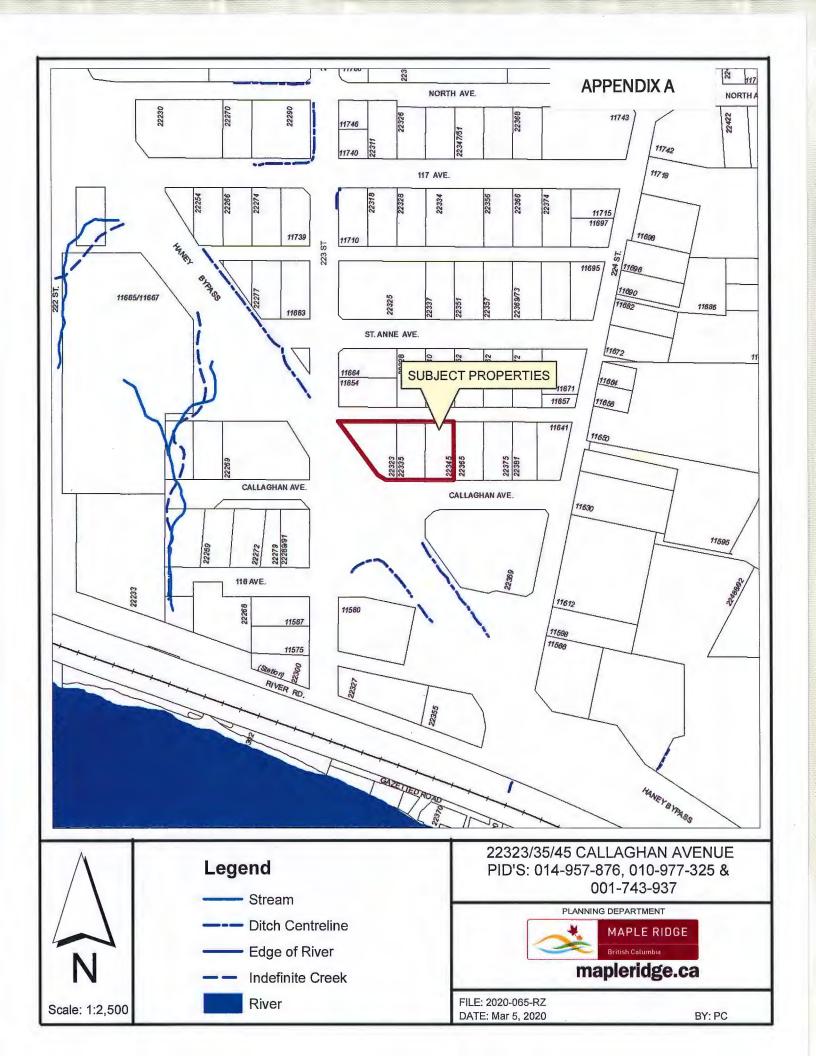
Appendix C – Zone Amending Bylaw No. 7645-2020

Appendix D - Proposed Site Plan

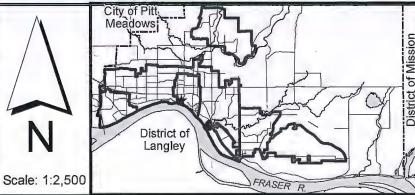
Appendix E - Renderings

Appendix F - Heritage Inventory Listings

Appendix G - Draft Statement of Significance







22323/35/45 CALLAGHAN AVENUE PID'S: 014-957-876, 010-977-325 & 001-743-937

PLANNING DEPARTMENT



mapleridge.ca

FILE: 2020-065-RZ DATE: Mar 5, 2020

BY: PC

CITY OF MAPLE RIDGE BYLAW NO. 7645-2020

A Bylaw to amend Map "A" forming part of Zoning Bylaw No. 3510 - 1985 as amended

| WHEREAS, I | it is deemed | expedient to | amend | Maple F | Ridge Z | Zoning | Bylaw N | o. 3510 - | 1985 a | IS |
|------------|--------------|--------------|-------|---------|---------|--------|---------|-----------|--------|----|
| amended; | | | | | | | | | | |

NOW THEREFORE, the Municipal Council of the City of Maple Ridge enacts as follows:

- 1. This Bylaw may be cited as "Maple Ridge Zone Amending Bylaw No. 7645-2020."
- 2. Those parcel (s) or tract (s) of land and premises known and described as:

Parcel A District Lot 398 Group 1 New Westminster District Reference Plan 82887 Except Part In Plan EPP85876

Lot 11 Block 6 District Lot 398 Group 1 New Westminster District Plan 155

Lot 12 Block 6 District Lot 398 Group 1 New Westminster District Plan 155

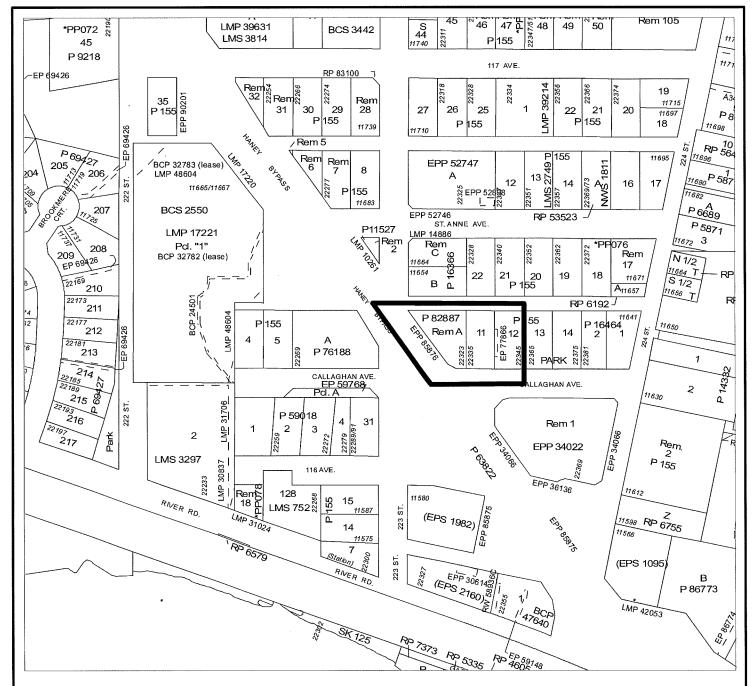
and outlined in heavy black line on Map No. 1837 a copy of which is attached hereto and forms part of this Bylaw, are hereby rezoned to CD-3-20 (Comprehensive Development).

CORPORATE OFFICER

3. Maple Ridge Zoning Bylaw No. 3510 - 1985 as amended and Map "A" attached thereto are hereby amended accordingly.

| READ a first time the d | lay of | , 20 | |
|----------------------------------|------------------|--------------------------|------------|
| READ a second time the | day of | . ,2 | 20 |
| PUBLIC HEARING held the | day of | , 20 | |
| READ a third time the | day of | , 20 | |
| APPROVED by the Ministry of , 20 | of Transportatio | on and Infrastructure th | nis day of |
| ADOPTED, the day of | | , 20 | |
| | | | |
| | | | |

PRESIDING MEMBER



MAPLE RIDGE ZONE AMENDING

Bylaw No.

7645-2020

Map No.

1837

From:

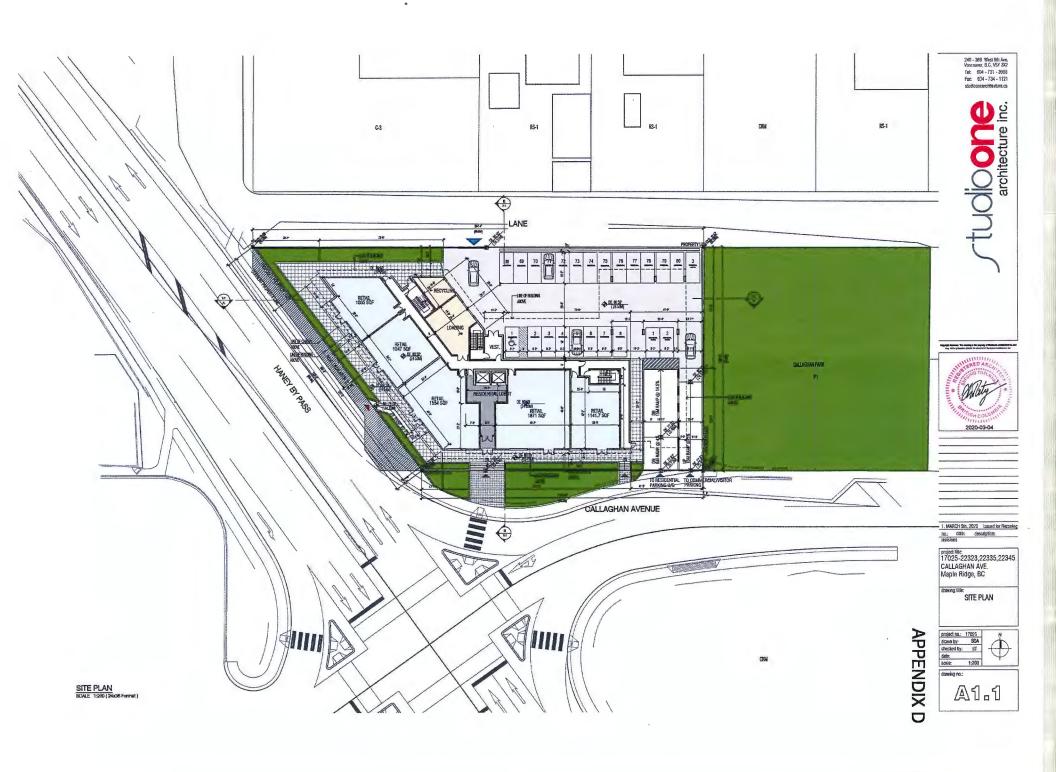
RS-1 (One Family Urban Residential)

To:

CD-3-20 (Comprehensive Development)







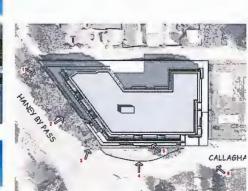
240 - 388 West 8th Ave. Vascoures, B.C. VSY 3172 Tel: 604 - 731 - 3366 Fax: 604 - 734 - 1121 studinoneerchitecture, ca

UOIODE architecture inc.

















PENDIX E

| | project Nite: 17025-22323,22335,22345 CALLAGHAN AVE. Maple Ridge, BC |
|----|---|
| | drawing title: 3D VIEWS |
| ΔD | project no.: 17025 drawn by: checked by: ST |

1, MARCH 5th, 2020 Issued for Rezoning no.: date: description: revisions

A4.1

THE HERITAGE RESOURCES OF MAPLE RIDGE



RIDD RESIDENCE 22323 Callaghan Avenue 1912

This prominent house was built for Mrs. Mary Ridd (1866-1960), widowed in 1906 when her husband, Edwin, was killed in a logging accident in Atlin. Mary Ridd lived here until she moved to Vancouver in 1942. Simple in its styling, the house when built was a simple front gable structure with an open front verandah. Over time, the house has been altered, with a projecting bay added to the east side, and the verandah wrapped around the west side. An elaborate front door with sidelights has a curved top and bevelled glass, and a stained glass panel have also been added. Vinyl siding was later applied over the original lapped wood, and the second floor front windows have been replaced. Despite these alterations, the Ridd Residence retains much of its historic character, and marks the edge of a group of contiguous houses on Callaghan Avenue that recall the early appearance of the residential areas of Port Haney.



Original appearance of the Ridd Residence.
[MRMA P00017]








The original house on this lot was built in 1897 by Émile Derdinger, a local blacksmith, who lived here until about 1903, when the property is listed as being owned by his estate. It was then acquired briefly by John Miller, but in 1907 the owner was Mary Pearl Miller, who either made improvements or built a small new house. The property was later owned by Thomas Bosomworth, and was sold by 1922 to Ernest William Beckett, who built this simple Craftsman style bungalow. E.W. Beckett was the son of Henry Robert Beckett; the Becketts were producing bricks in Port Haney by 1886. Beckett was Recording Secretary and Municipal Clerk for the District from 1888 to 1912. After his death in 1935 his daughter and her husband, Marjorie and Burn Brooks, occupied the house. It has been very well maintained to the present day.



STOREY RESIDENCE 22345 Callaghan Avenue 1932

Alfred Charlton had his store and post office on the riverfront south of the Port Haney railway station. In 1907, after Charlton drowned while skating across the Fraser River to Fort Langley, his wife, Mary Berry Charlton, carried on the business with the help of William Storey, her husband's cousin from England. Mrs. Charlton was an excellent businesswoman, and continued for many years as the Port Haney Postmistress. About ten years after her first husband's death, she married Mr. Storey. This later house was built for her in 1932 by local contractor Ernie Adair, in a location that was presumably convenient to the Post Office on River Road. The lot to the east is now Callaghan Park, but was at the time the location of Municipal Hall. This was later the home of W.B. Piers, Manager of the Bank of Montreal; after the Piers family moved, Mr. Pringle, the first bus driver in Haney, lived here. The Storey Residence has been beautifully maintained in its original condition.



22323, 22335 & 22345 CALLAGHAN AVENUE, MAPLE RIDGE STATEMENTS OF SIGNIFICANCE

TABLE OF CONTENTS

| RIDD RESIDENCE, 22323 CALLAGHAN AVENUE | 2 |
|--|----|
| BECKETT / BROOKS RESIDENCE, 22335 CALLAGHAN AVENUE | 5 |
| STOREY RESIDENCE, 22345 CALLAGHAN AVENUE | 9 |
| RESEARCH SOURCES | 13 |
| Ridd Residence, 22323 Callaghan Avenue | 13 |
| Beckett Residence, 22335 Callaghan Avenue | 14 |
| Storey Residence, 22345 Callaghan Avenue | 15 |



RIDD RESIDENCE, 22323 CALLAGHAN AVENUE



Community: Haney

Site Inclusion: Added 1986 Heritage Status: Inventory

Type of Resource: Building: Residential: Single Family Dwelling

Historic Name: Ridd Residence Source: Assessments

Original Owner: Mrs. Mary Ridd

Source: Assessments

Date of Construction: 1912

Source: Assessments

Architect: Unknown

Builder: Unknown

This prominent house was built for Mrs. Mary Ridd (1866-1960), widowed in 1906 when her husband, Edwin, was killed in a logging accident in Atlin. Mary Ridd lived here until she moved to Vancouver in 1942. Simple in its styling, the house when built was a simple front gable structure with an open front verandah. Over time, the house has been altered, with a projecting bay added to the east side, and the verandah wrapped around the west side. An elaborate front door with sidelights has a curved top and bevelled glass, and a stained glass panel have also been added. Vinyl siding was later applied over the original lapped wood, and the second floor front windows have been replaced. Despite these alterations, the Ridd Residence retains its historic front-gabled form.





Left: Original appearance of the Ridd Residence. [MRMA P00017]. Right: Members of the Kendrick, Burnet & Ridd families posed in station garden, circa 1919. Back: station master's wife, station master, Mary Ridd, Florence Burnet. Front: Janet [Kendrick] Daly, Agnes Kendrick, Helen Kendrick. [MRMA P03291]

STATEMENT OF SIGNIFICANCE: 22323 CALLAGHAN AVENUE

DESCRIPTION OF HISTORIC PLACE

The Ridd Residence a one and one-half storey, front-gabled wood-frame house located on a corner lot within the historic Port Haney neighbourhood of Maple Ridge. It marks the western edge of a group of three contiguous houses on Callaghan Avenue that recall the early appearance of the residential areas of Port Haney.

HERITAGE VALUE OF HISTORIC PLACE

Constructed in 1912, the Ridd Residence is significant for its association with the Ridd family, its representation of the early residential development of Port Haney, and its early vernacular architecture.

The Ridd family were long-term residents in Port Haney. This home was built for Mary Ridd (1866-1960), widowed in 1906 when her husband, Edwin, was killed in a logging accident in Atlin. The construction of this large home allowed her to raise her family, as well as take in boarders. Mary Ridd lived here until she moved to Vancouver in 1942.

Port Haney is a reminder of the early history of the City of Maple Ridge and the development of its original small town centres. The early settlement of Port Haney was centred on the Fraser River, which provided the earliest access before the development of roads through the area. After the arrival of the CPR, significant commercial and residential development occurred and Port Haney became a major historic transportation hub in the region. During the Edwardian era, the booming economy drove substantial growth throughout the Fraser Valley, which was readily accessible by rail and water transportation. The Ridd Residence is typical of the type of modest, vernacular wood-frame houses constructed to accommodate the growing population. Although the house has been expanded and altered over time, its original vernacular form is still evident.

HERITAGE CHARACTER-DEFINING ELEMENTS

Key elements that define the heritage character of the Ridd Residence include its:

- location in the historic Port Haney neighbourhood;
- continuous residential use;
- residential form, scale and massing as expressed by its one and one-half storey height, front-gabled roof, rectangular floor plan and hipped front verandah roof; and
- wood-frame construction, including any surviving original lapped wooden siding.

BECKETT RESIDENCE, 22335 CALLAGHAN AVENUE



Community: Haney

Site Inclusion: Added 1986 Heritage Status: Inventory

Type of Resource: Building: Residential: Single Family Dwelling

Historic Name: Beckett / Brooks Residence

Source: Assessments

Original Owner: Ernest William Beckett


Source: Assessments

Date of Construction: 1922
Source: Assessments

Architect: Unknown

Builder: Ernie Adair
Source: Research

The original house on this lot was built in 1897 by Émile Derdinger, a local blacksmith, who lived here until about 1903, when the property is listed as being owned by his estate. John Miller then acquired it briefly, but in 1907 the owner was Mary Pearl Miller, who either made improvements or built a small new house. The property was later owned by Thomas Bosomworth, and was sold by 1922 to Ernest William Beckett (1857-1935), who built this simple Late Craftsman style bungalow. E.W. Beckett was the son of Henry Robert Beckett; the Becketts were producing bricks in Port Haney by 1885. Beckett was Recording Secretary and Municipal Clerk for the District from 1888 to 1912. After his death in 1935 his daughter and her husband, Marjorie and Burn Brooks, occupied the house. It has been very well maintained to the present day.



moulded. William's B.C. Directory, 1891.

Ernest William Beckett. [Howay, F.W. & E.O.S. Schofield. British Columbia: From the Earliest Times to the Present. Vol. IV, pages 497]

From 1886 onward, the demand for bricks for the building of the new city of Vancouver soared, and overnight brick making became a lucrative business. In 1885, Henry Robert Beckett (a contractor from Quebec) and his son, Ernest William Beckett, were already producing bricks in Port Haney and others quickly followed their example. 'Messrs. Beckett & Son, of Port Hammond, have made over 700,000 bricks at their yard this season. They have made a bid for the new C.P.R. hotel at Vancouver, which will take 1,000,000 bricks.' [British Columbian, September 4, 1886]. These small seasonal operations soon became more sophisticated, employing a number of mainly Chinese workers, and the bricks were soon being mechanically shaped.

Here [Port Haney] are situated three large brick yards, owned respectively by Messrs. Becket & Co., Sinclair, and Purdy. About 150 men (principally Chinamen) are employed here. Large sheds have been erected, under which brick are manufactured, burned and stored... These bricks are all made by machinery, some being pressed and cut our by wire, other being machine

In 1888, E.W. Beckett was appointed clerk of the District of Maple Ridge, subsequently acting as assessor and collector and serving for a total of twenty-four years. He was appointed Crown Timber Agent in 1912 and moved at that time to New Westminster. He built this house as a wedding gift for his daughter Flora Marjorie, who married D'Arcy Burnard Brooks on April 9, 1924. Their daughter, Dorothy Arnett, recalled: "It was built by the late Mr. Adair in 1922. The lumber was brought up the Fraser River from New Westminster by barge to the Haney Wharf. Below the front steps to the left was the first well around the area. On the other side of the porch was a lovely eating apple tree enjoyed by all in the neighbours. At the gate way were two purple lilac trees. There was a vine that grew up over the front porch and in the summertime me and my sister Bernice slept out there. Between my parent's home and Mrs. Ridd's home was a tennis court everyone enjoyed. My parents celebrated their 50th anniversary in this above home." Marjorie Brooks was known as the first night telephone operator at the Haney Exchange.





Early images of the Beckett / Brooks Residence [MRMA]

STATEMENT OF SIGNIFICANCE: 22335 CALLAGHAN AVENUE

DESCRIPTION OF HISTORIC PLACE

The Beckett / Brooks Residence a one storey, wood-frame, Late Craftsman-style house located within the historic Port Haney neighbourhood of Maple Ridge. It features a front-gabled roofline and a projecting open gabled front verandah. It marks the edge of a group of three contiguous houses on Callaghan Avenue that recall the early appearance of the residential areas of Port Haney.

HERITAGE VALUE OF HISTORIC PLACE

Constructed in 1922, the Beckett / Brooks Residence is significant for its association with the Beckett and Brooks families, its representation of the continuing interwar development of Port Haney, and as a representation of Late Craftsman architecture.

The Beckett family were among the earliest settlers in the Port Haney, arriving in 1885, establishing the first local brick yard, and remaining here for several generations. Ernest William Beckett (1857-1935), was prominent both as a local businessman but also as clerk, assessor and collector for the municipality for twenty-four years. He built this house in 1922 as a wedding gift for his daughter Flora Marjorie Beckett, who married D'Arcy Burnard Brooks on April 9, 1924. As the economy gradually recovered after the end of World War One, the modest nature of new construction reflected the austerity of the times. Houses were generally much smaller in scale than those built just a few years earlier, as demonstrated by the one-storey scale of the Beckett / Brooks Residence. Typical of the postwar scarcity of construction materials, the lumber for the house was brought up the Fraser River from New Westminster by barge to the Haney Wharf. Its modest style also demonstrates the late persistence of the influence of the Craftsman style, popular prior to the war but rendered here in a simplified version.

HERITAGE CHARACTER-DEFINING ELEMENTS

Key elements that define the heritage character of the Beckett / Brooks Residence include its:

- location in the historic Port Haney neighbourhood;
- continuous residential use;
- residential form, scale and massing as expressed by its one storey height, front-gabled roof, rectangular floor plan, projecting front semi-octagonal bay, and projecting open front-gabled verandah;
- Late Craftsman influence, represented by: a variety of cladding textures; wide bargeboards; square verandah columns; open tongue-and-groove soffits with exposed rafter ends; and glazed front door;
- wood frame construction, including lapped wooden siding with cornerboards, twin-coursed shingles in the gable ends, and dimensional wood window and door trim; and
- one internal corbelled red brick chimney.

22323, 22335 & 22345 CALLAGHAN AVENUE STATEMENTS OF SIGNIFICANCE STOREY RESIDENCE, 22345 CALLAGHAN AVENUE



Community: Haney

Site Inclusion: Added 1986 Heritage Status: Inventory

Type of Resource: Building: Residential: Single Family Dwelling

Historic Name: Storey Residence

Source: Assessments

Original Owner: Mary Berry Charlton Storey

Source: Assessments

Date of Construction: 1932

Source: Assessments

Architect: Unknown

Builder: Ernie Adair

Source: Research

Alfred Charlton had his store and post office on the riverfront south of the Port Haney railway station. In 1907, after Charlton drowned while skating across the Fraser River to Fort Langley, his wife, Mary Berry Charlton, carried on the business with the help of William Storey, her husband's cousin from England. Mrs. Charlton was an excellent businesswoman, and continued for many years as the Port Haney Postmistress. About ten years after her first husband's death, she married Mr. Storey. This later house was built for her in 1932 by local contractor Ernie Adair, in a location that was presumably convenient to the Post Office on River Road. The lot to the east is now Callaghan Park, but was at the time the location of Municipal Hall. This was later the home of W.B. Piers, Manager of the Bank of Montreal; after the Piers family moved, Mr. Pringle, the first bus driver in Haney, later lived here. The Storey Residence has been well maintained in its original condition.



Mary and William Storey in front of the Bank of Montreal on Granville Street, downtown Vancouver, circa 1948. [MRMA P13269]

In 1931, the completion of the Lougheed Highway — a make-work project that connected the Fraser Valley communities by road — signalled a shift in the location of Haney's commercial activity. A devastating fire in late November 1932 destroyed much of the existing business centre, hastening the shift of businesses up the hill. There was initially some reluctance in relocating the post office, due to its convenient proximity to the railway station; in 1933, a new post office was built across from the station to replace the one that had been destroyed in the fire (still extant at 22355 River Road).

Public demand led to the construction of a new Haney Post Office in 1939 in the new town centre area. This building was later moved to a new location at 22375 Callaghan Avenue, and now sits to the east side of Callaghan Park.

STATEMENT OF SIGNIFICANCE: 22345 CALLAGHAN AVENUE

DESCRIPTION OF HISTORIC PLACE

The Storey Residence a one and one-half storey, wood-frame Period Revival house located within the historic Port Haney neighbourhood of Maple Ridge. It features a gabled roofline and a variety of multi-paned window assemblies. Sited to the west of Callaghan Park, it marks the eastern edge of a group of three contiguous houses on Callaghan Avenue that recall the early appearance of the residential areas of Port Haney.

HERITAGE VALUE OF HISTORIC PLACE

Constructed in 1932, the Storey Residence is significant for its association with prominent local businesswoman Mary Berry Charlton Storey, its representation of the interwar development of Port Haney, and its romantic Period Revival architecture.

The Storey Residence is valued for its association with an important historic personality, Mary Berry Charlton Storey (1873-1960). Well known as an ambitious early entrepreneur, she was the wife of Alfred Charlton, a retailer and post office operator in Port Haney. After his death in 1907, she assumed his professional responsibilities, taking on the role of Post Mistress, harbour master and retailer in addition to raising her children. Additionally, she was important to the history of Port Haney for opening the first bank in the community, cementing Port Haney's prime position in the river-based life of the early twentieth century. She was remarried in 1918 to William Storey, Mr. Charlton's cousin. Mary Berry Charlton Storey, one of Haney's most determined and ambitious businesswomen, is buried between her two husbands in the Maple Ridge Cemetery.

The Storey Residence demonstrates the continuing growth of Port Haney, at a time when the area was responding to improved transportation access. The area had declined during the austerity that followed the end of World War One and the onset of the Great Depression. In 1931, the completion of the Lougheed Highway – a make-work project that connected the Fraser Valley communities by road – signalled a shift in the location of Haney's commercial activity. A devastating fire in late November 1932 destroyed much of the existing business centre, hastening the shift of businesses up the hill. The renewal of the residential areas in Port Haney demonstrated a transitional period that marked the end of the dominance of the railway industry and the emergence of road-based transportation that allowed greater flexibility in land development and heralded new development throughout the Fraser Valley. The construction of this new house in 1932, and the two post offices that Mary Storey built in in Port Haney in 1933 and 1939 demonstrate the economic renewal of the area at the time, as well as the geographic shift of the business district to the north.

The Storey Residence is superior example of an interwar bungalow that displays a variety of Period Revival references. The years following the end of World War One were a time of cozy, entrenched traditionalism in North America, which escaped the physical devastation of its cities. Historic revivals of traditional domestic architecture continued for several decades, evoking feelings of pleasant and comfortable nostalgia. This provided a powerful impetus for the re-invention of the bungalow, often clothed in historical elements, reflected here in the use of a complex gabled roofline and a variety of multi-paned windows.

HERITAGE CHARACTER-DEFINING ELEMENTS

Key elements that define the heritage character of the Storey Residence include its:

- location in the historic Port Haney neighbourhood, adjacent to Callaghan Park;
- continuous residential use;
- residential form, scale and massing as expressed by its one and one-half storey height, full basement, irregular rectangular floor plan, side-gabled roof with front and rear gabled projections, rear hipped roof extension with inset corner porch, front gabled porch and projecting side rectangular bay with hipped roof;
- Period Revival influence, including: multi-paned windows; inset arched entry; exposed purlin ends; open tongue-and-groove soffits with exposed rafter ends; and projecting window box supports;
- wood-frame construction, including wide lapped siding without cornerboards, and dimensional wood window and door trim with bullnose mouldings;
- variety of fenestration, including: 6-over-1 double-hung wooden sash windows in single, double and triple assembly; 3-paned basement windows; 8-over-1 double-hung wooden sash at rear; and glazed front and rear doors; and
- one internal corbelled red brick chimney with two concrete chimney pots.

RESEARCH SOURCES

RIDD RESIDENCE, 22323 CALLAGHAN AVENUE

ASSESSMENT INFORMATION:

ORIGINAL LEGAL DESCRIPTION: Lots 9 & 10, Block 6.

1908: Maple Ridge Agricultural Assoc. part of fairgrounds.

1909: A.L. Ferguson. Land \$400.

1910: Mrs. Mary Ridd. Land \$300.

1911: Mrs. Mary Ridd. Land \$400.

1912: BL #9 - Percy Burnett. Land \$250.

BL #10 - Mrs. Mary Ridd. Land \$200.

1913: April BL #9 - Percy Burnett. Land \$300 Improvements \$1250.

BL #10 - Mrs. Mary Ridd. Land \$250 Improvements \$750.

ADDITIONAL REFERENCES:

- Port Haney Historic Inventory, 1986.
- Note: Ridd not listed in directories 1910-1918.

BC VITAL EVENTS:

- Groom: Edwin Ridd; Bride: Mary Baillie; Event Type: Marriage; Registration Number: 1899-09-046163; Event Date: 1899-01-03; Event Place: Vancouver.
- Person: Mary Ridd; Event Type: Death; Registration Number: 1960-09-010531; Event Date: 1960-09-02; Event Place: Victoria; Age at Death: 94.
- Person: Edwin Ridd; Event Type: Death; Registration Number: 1906-09-217436; Event Date: 1906-12-18; Event Place: Atlin; Age at Death: 46.
- Groom: Edwin Baillie Ridd (Son); Bride: Elsie Jane Cross; Event Type: Marriage; Registration Number: 1929-09-357548; Event Date: 1929-06-26; Event Place: New Westminster.
- Person: Edwin Baillie Ridd (Son); Event Type: Death; Registration Number: 1986-09-017009; Event Date: 1986-10-10; Event Place: New Westminster; Age at Death: 82.
- Groom: Hector Joseph Tapp; Bride: Lila Estelle Ridd; Event Type: Marriage; Registration Number: 1927-09-323654; Event Date: 1927-04-19; Event Place: Unknown.
- Person: Hector Joseph Tapp; Event Type: Death; Registration Number: 1974-09-011925; Event Date: 1974-08-06; Event Place: Victoria; Age at Death: 73.
- Person: Lila Estelle Tapp; Event Type: Death; Registration Number: 1991-09-020094; Event Date: 1991-10-30; Event Place: Victoria; Age at Death: 89.

ARCHIVAL IMAGES:

- Original appearance of the Ridd Residence. [MRMA P00017]
- Members of the Kendrick, Burnet & Ridd families posed in station garden, circa 1919. Back: station
 master's wife, station master, Mary Ridd, Florence Burnet. Front: Janet [Kendrick] Daly, Agnes Kendrick,
 Helen Kendrick. [MRMA P03291]
- Ridd House, 1995. [MRMA P14295]

BECKETT RESIDENCE, 22335 CALLAGHAN AVENUE

ASSESSMENT INFORMATION:

Lot 11, Block 6

- 1897 First appeared as Townlot Sec. 16
 E. Derdinger. Land \$50. Improvements \$100.
- 1898 Same.
- 1899 Emile Derdinger. Land \$40. Improvements \$200.
- 1900 Same
- 1901 Same.
- 1902 Derdinger. Land \$25. Improvements \$300.
- 1903 Derdinger Estate. Same value
- 1904 Derdinger Estate. Same value
- 1905 Derdinger Estate. Same value
- 1906 John Miller. Same value.
- 1907 Mary Pearl Miller. Land \$100. Improvements \$600.
- 1922 Tomas Bosomworth. Sold during year to E.W. Beckett. Land \$250. Improvements \$400.
- 1923 E.W. Beckett. Land \$250. Improvements \$1,000.

ADDITIONAL REFERENCES:

- Historic Port Haney Heritage Inventory, 1986
- 1898 BC Directory E. Deranger (sic) listed as a blacksmith.
- Dorothy (Brooks) Annette has further knowledge of the house.
- Nickols, Sheila. The Maple Ridge-Pitt Meadow News, April 26, 1995, p 22.

BC VITAL EVENTS:

- Person: Ernest William Beckett; Event Type: Death; Registration Number: 1935-09-498194; Event Date: 1935-03-15; Event Place: Port Haney; Age at Death: 77.
- Groom: Darcy Burnard Brooks; Bride: Flora Marjorie Beckett; Event Type: Marriage; Registration Number: 1924-09-276797; Event Date: 1924-04-09; Event Place: New Westminster.
- Person: Flora Marjorie Brooks; Event Type: Death; Registration Number: 1984-09-003815; Event Date: 1984-02-23; Event Place: Maple Ridge; Age at Death: 82.

ARCHIVAL IMAGES:

- Brooks Residence, 224th and River Road. [MRMA P000002]
- Portrait of Beckett taken from a copper plate. [MRMA P01060]

PUBLISHED REFERENCES:

• Howay, F.W. & E.O.S. Schofield. *British Columbia: From the Earliest Times to the Present.* Vol. IV, pages 496-499. Vancouver: S.J. Clarke Publishing Company, 1914.

STOREY RESIDENCE, 22345 CALLAGHAN AVENUE

ASSESSMENT INFORMATION:

Lot 12, Block 6.

- 1928 Mrs. M.B. Storey. Improvements \$800. Land \$250.
- 1929 Mrs. M.B. Storey. Improvements \$1000. Land \$250.
- 1930 Mrs. M.B. Storey. Improvements \$1000. Land \$250.
- 1931 Mrs. M.B. Storey. Improvements \$1000. Land \$250.
- 1932 Mrs. M.B. Storey. Improvements \$1000. Land \$250.
- <u>1933</u> (Dec. 28, 1932) Mrs. M.B. Storey. Improvements \$2,500. Land \$250. House built in December 1932.
- 1943 Mrs. M.B. Storey / David & Gerald W. Charlton. Improvements \$2,500. Land \$250

REFERENCES:

• Historic Port Haney Heritage Inventory, 1986

ARCHIVAL IMAGES:

- Mary and William Storey in Vancouver, circa 1948. [MRMA P13269]
- Local Initiatives Program, 1978. [MRMA P06935, P06936 & P06937]

BC VITAL EVENTS:

- Groom: William Storey; Bride: Mary Berry Charlton; Event Type: Marriage; Registration Number: 1917-09-088923; Event Date: 1917-07-04; Event Place: Vancouver.
- Person: William Storey; Event Type: Death; Registration Number: 1958-09-014569; Event Date: 1958-12-29; Event Place: Maple Ridge; Age at Death: 77.
- Person: Mary Storey; Event Type: Death; Registration Number: 1960-09-011426; Event Date: 1960-09-10; Event Place: Maple Ridge; Age at Death: 86.

MAPLE RIDGE CEMETERY:

- Alfred Temple Charlton; Born January 18, 1874; Died January 9, 1907.
- William Storey; Born May 15, 1881; Died December 29, 1958.
- Mary Berry Charlton Storey; Born: October 30, 1873; Died September 10, 1960.



mapleridge.ca

City of Maple Ridge

TO:

His Worship Mayor Michael Morden

MEETING DATE: FILE NO:

May 19, 2020

FROM:

and Members of Council

2018-301-DVP

Chief Administrative Officer

MEETING:

CoW

SUBJECT:

Development Variance Permit

12294 Laity Street

EXECUTIVE SUMMARY:

Development Variance Permit application 2018-301-DVP has been received in conjunction with rezoning and subdivision applications to rezone the subject property, located at 12294 Laity Street, from RS-1 (One Family Urban Residential) to R-1 (Residential District) to allow for a two lot subdivision. The requested variances are to:

- Reduce the minimum required lot width from 12 m (39.4 ft.) to 11.47 m (37.6 ft.) at its shortest dimension: and
- 2. Reduce the road right-of-way width for a Collector Road standard with a bike lane from 24 m (78.7 ft.) to 18 m (59.1 ft.).

Council will be considering final reading for the associated rezoning application 2018-301-RZ on May 26, 2020.

It is recommended that Development Variance Permit 2018-301-VP be approved.

RECOMMENDATION:

That the Corporate Officer be authorized to sign and seal 2018-301-DVP respecting property located at 12294 Laity Street.

DISCUSSION:

a) Background Context

Applicant:

Pavan Rakhra

Legal Description:

Lot 2, District Lot 248, Group 1, New Westminster District Plan

14302

OCP:

Existing:

Urban Residential

Proposed:

Urban Residential

Zoning:

Existing:

RS-1 (One Family Urban Residential)

Proposed:

R-1 (Residential District)

Surrounding Uses:

North:

Use:

Single Family Residential

Zone:

RS-1 (One Family Urban Residential)

Designation:

Urban Residential

South:

Single Family Residential

Use: Zone:

RS-1 (One Family Urban Residential)

Designation:

Urban Residential

East:

Use:

Single Family Residential

Zone:

RS-1 (One Family Urban Residential)

Designation:

Urban Residential

West:

Use:

Single Family Residential

Zone:

RS-1 (One Family Urban Residential)

Designation:

Urban Residential

Existing Use of Property:

Proposed Use of Property:

Single Family Residential Single Family Residential

887 m² (0.22 acres)

Site Area: Access:

Laity Street

Servicing requirement: Concurrent Applications: **Urban Standard** 2018-301-RZ and 2018-301-SD

b) Project Description:

The subject property is located on the east side of Laity Street, south of 123 Avenue, and is approximately 887 m² (0.22 acres) in area (see Appendix A). The subject property and surrounding lots are characterized by one or two storey single family dwellings in a well-established residential neighbourhood (see Appendix B). The applicant proposes to rezone the subject property from RS-1 (One Family Urban Residential) to R-1 (Residential District) to permit future subdivision into two single family residential lots (see Appendix C).

c) Variance Analysis:

The Zoning Bylaw and Subdivision and Development Servicing Bylaw establish general minimum and maximum regulations for single family development. A Development Variance Permit allows Council some flexibility in the approval process.

The requested variances and rationale for support are described below (see Appendix C):

1. Maple Ridge Zoning Bylaw No 3510 - 1985, Schedule "D" MINIMUM LOT AREA AND DIMENSIONS: To reduce the minimum lot width for the R-1 zone from 12 m (39.4 ft.) to 11.47m (37.6 ft.) at its shortest dimension.

The requested variance to lot width is supportable as it is considered minor in nature.

2. Subdivision and Development Services Bylaw No. 4800-1993, Schedule A - Services and Utilities and Schedule C - Required Right-of-Way Widths: To reduce the road right-of-way width for a Collector Road standard with a bike lane from 24 m (78.7 ft.) to 18 m (59.1 ft.).

The reduction in road right-of-way width is supportable, as all the necessary services can be accommodated within the proposed 18 m (59.1 ft.) road right-of-way, as confirmed by the Engineering Department.

d) Citizen/Customer Implications:

In accordance with the *Development Procedures Bylaw No.* 5879-1999, notice of Council consideration of a resolution to issue a Development Variance Permit was mailed to all owners or tenants in occupation of all parcels, any parts of which are adjacent to the property that is subject to the permit.

CONCLUSION:

The proposed variances are supported because they are minor in nature, consistent with similar variances previously supported for the area, and will allow development in the area to occur in a consistent manner.

It is therefore recommended that this application be favourably considered and the Corporate Officer be authorized to sign and seal Development Variance Permit 2018-301-DVP.

"Original signed by Adam Rieu"

Prepared by: Adam Rieu Planner 1

"Original signed by Chuck Goddard"

Reviewed by: Charles R. Goddard, BA, MA
Director of Planning

"Original signed by Christine Carter"

Approved by: Christine Carter, M.PL, MCIP, RPP
GM Planning & Development Services

"Original signed by Al Horsman"

Concurrence: Al Horsman

Chief Administrative Officer

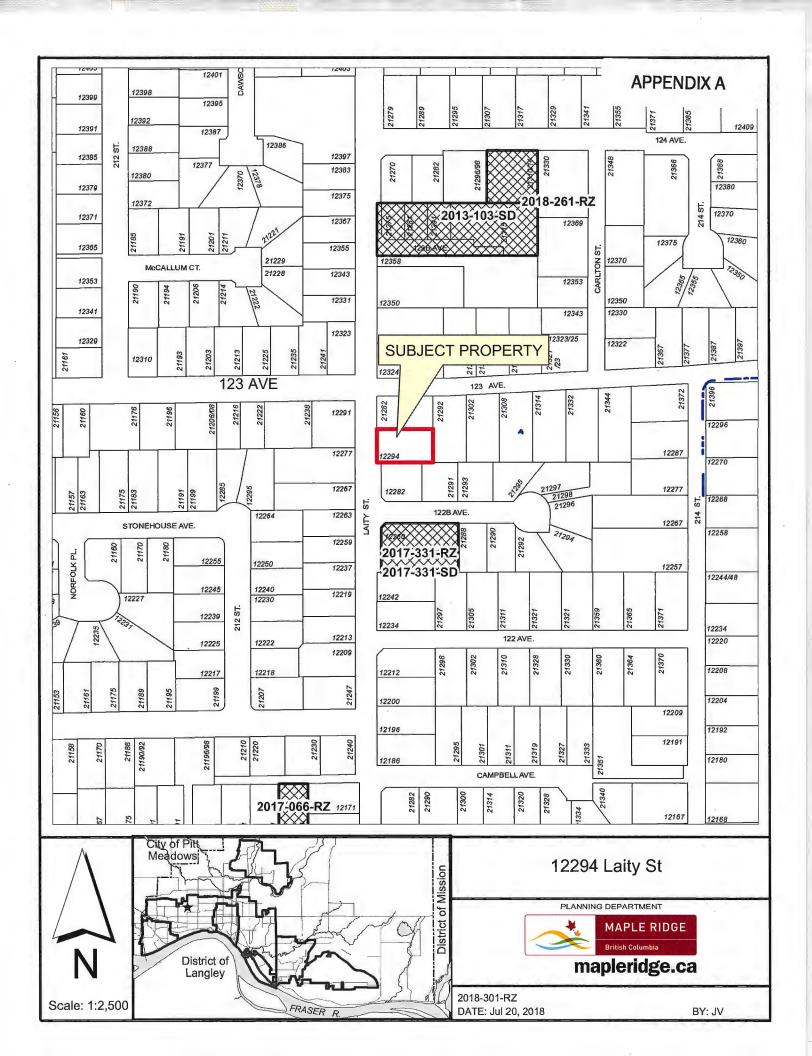
The following appendices are attached hereto:

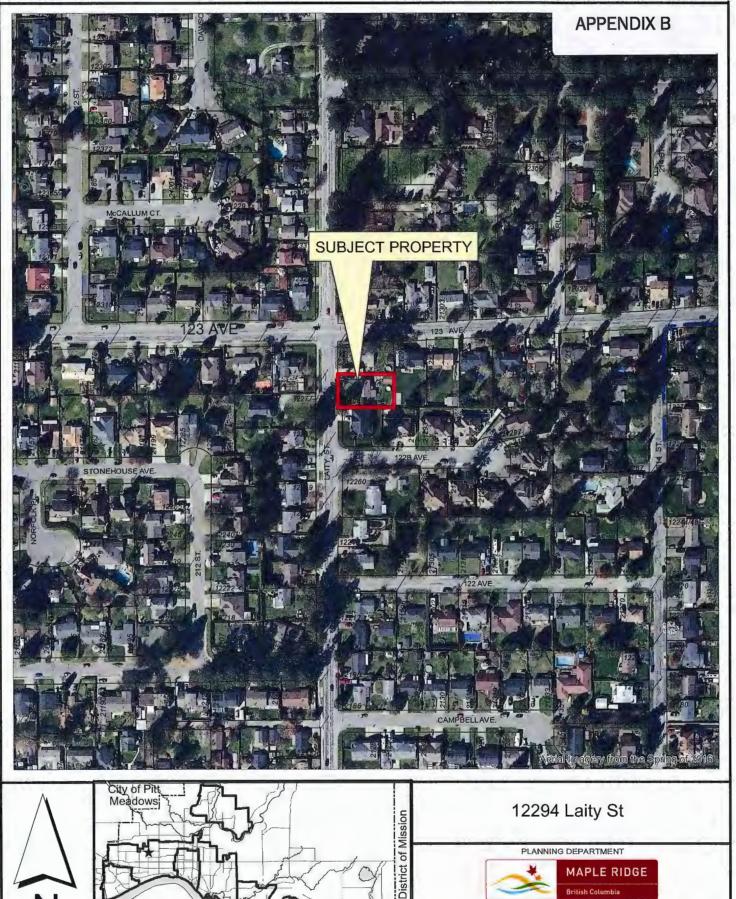
Appendix A – Subject Map

Appendix B - Ortho Map

Appendix C - Subdivision Plan

2018-301-DVP Page 3 of 3





District of Langley Scale: 1:2,500 FRASER R. MAPLE RIDGE

mapleridge.ca

2018-301-VP DATE: Jul 20, 2018

BY: JV

SUBDIVISION PLAN OF LOT 2 DISTRICT LOT 248 GROUP 1 NEW WESTMINSTER DISTRICT PLAN 14302 EXCEPT PLAN EPP95853

BCGS 92G.027 The intended plot size of this plan is 560 mm in width by 432 mm in height (C SIZE) when plotted at a scale of 1:500 Integrated Survey Area No. 36 , Maple Ridge , NAD83 (CSRS), 4.0.0.BC.1.GVRD Grid bearings are derived from observations between geodetic control monuments 84H0110 and 84H0084 and Datum: NADB3 (CSRS) 4.0.0.BC.1.GVRD, UTM Zone 10 UTM Northing: 5452851.415 are referred to the central meridian of UTM Zone 10N. UTM Easting: 526803.496 Point combined factor: 0.9996067 The UTM coordinates and estimated absolute accuracy achieved are derived from the MASCOT published coordinates and standard deviations for geodetic control manuments 84H0110 and 84H0084. Estimated absolute accuracy: ±0.013 m 84H0110 @ This plan shows harizantal ground-level distances unless otherwise specified. To compute grid distances, multiply ground-level distances by the average cambined factor of 0.9996067 which has been derived from geodetic control manument 84(0110). LEGEND: All Distances Are In Metres And Decimals Thereof Control Manument Found Stondord Iron Post Found 0 Standard Iron Post Set Note: This plon shows one or more witness posts which are not set on the true corner(s) 6 Plan 15784 Plan 15784 Plon 14302 123rd AVENUE STREET Rem 3 Plan 14302 3.000 89'54'51" 13 14 Plan 15784 Plan 15784 Posting Plan EPP25010 1 409.6 m2 Rem 2 8953'34" 35,702 GP 1 2 409.9 m2 **APPENDIX** 89'53'34" 89°53'34" 23.050 35,706 89'53'34" 3.000 30'36'06"_____ Plan LMP11733 Plon LMP11733 Plan LMP11733 This plan lies within the jurisdiction of the Approving Officer for Mople Ridge This plan lies within the Metro Vancouver Regional District Datum: NADB3 (CSRS) 4.0.0.BC.1.GVRD, UTM Zone 10 UTM Northing: 5452362,779
UTM Easting: 526656,840 The field survey represented by this plon was Paint combined factor: 0.9996066 completed on the 27th Doy of August, 2019 Estimated absolute accuracy: ±0.014 m Mike Bernemann, BCLS 793 Terra Pacific Land Surveying Ltd File: MR18--166SUB 22371 St. Anne Avenue, Maple Ridge, BC Tel: 604-463-2509



mapleridge.ca

City of Maple Ridge

TO:

His Worship Mayor Michael Morden

MEETING DATE: FILE NO:

May 19, 2020

FROM:

and Members of Council

2016-219-DP

Chief Administrative Officer

MEETING:

CoW

SUBJECT:

Development Permit

12258 228 Street

EXECUTIVE SUMMARY:

Council considered rezoning application 2016-219-RZ and granted first reading for Zone Amending Bylaw No. 7261-2016 on July 26, 2016 and second reading on June 13, 2017. This application was presented at Public Hearing on July 18, 2017 and was granted third reading on July 25, 2017. Council granted a six month extension valid from January 25, 2019 and will be considering final reading for rezoning application 2016-219-RZ on May 26, 2020.

Intensive Residential Development Permit application 2016-219-DP has been received in conjunction with the rezoning application to permit a future subdivision into three single family lots and dedication of a lane. The design and layout of the single family homes is in compliance with the Intensive Residential Development Permit Guidelines.

RECOMMENDATION:

That the Corporate Officer be authorized to sign and seal 2016-219-DP respecting property located at 12258 228 Sreet

DISCUSSION:

a) Background Context:

Applicant:

Don Bowins

Legal Description:

Lot 4, Section 20, Township 12, New Westminster

District Plan 13667

OCP:

Existing:

SF (Single-Family Residential) Single-Family Residential

Proposed:

Zoning:

Existing: Proposed:

RS-1 (One Family Urban Residential) R-3 (Special Amenity Residential District)

Surrounding Uses:

North:

Use:

Single Family Residential

Zone:

RS-1 (One Family Urban Residential)

Designation:

Single Family Residential

South:

Use:

Single Family Residential

Zone:

R-3 (Special Amenity Residential District)

Designation:

Single Family Residential

East:

Use:

Single Family Residential

Zone

RS-1 (One Family Urban Residential)

Designation:

Single Family Residential

West:

Single Family Residential

Use: Zone:

RS-1 (One Family Urban Residential)

Designation:

Single Family Residential

Existing Use of Property:

Residential

Access:

Proposed lane in the back, accessing 122 Avenue

Servicing:

Urban Standard

Companion Applications:

2016-219-RZ and 2016-219-SSD

b) Project Description:

The applicant proposes to rezone from RS-1 (One Family Urban Residential) to R-3 (Special Amenity Residential District). The subject property is 1400m² (0.34 acres) in area, is generally flat, and bounded by single family residential properties within the Town Centre Area (see Appendix A). Access is proposed via the lane to the south, accessing 122 Avenue. The proposed application is to create three single family residential lots with a 7.5m wide lane. As a result of the lane alignment, a remnant land area hooked to Lot 3 will be created which will be absorbed through future subdivision with lands on Greenwell Street to the east. A "No Build' restrictive covenant will be placed on this land area as a condition of rezoning and subdivision.

c) Planning Analysis:

Official Community Plan, Town Centre Area Plan

The subject property is designated *Single Family Residential* in the Town Centre Area Plan, Section 10.4 of the OCP. This designation provides options for increasing density and choice of housing form while retaining the single family character in established neighbourhood blocks. The R-3 (Special Amenity Residential District) zone is compatible with this designation. This development will create a more compact single family development pattern along 228 Street while providing a transition in density from multi-family housing on the west side of 228 Street to the larger single family lots outside of the Town Centre Area Plan to the east. The current proposal is consistent with the following policies of the Town Centre Area Plan:

Policy 5-9

Maple Ridge will encourage the retention of laneways and the creation of new laneways should be considered, where appropriate and feasible.

Policy 5-10

Laneways should have a maximum paved width of 6 metres.

Policy 5-11

Access to both underground and surface parking areas is encouraged to be provided off a laneway.

A new lane will be constructed as part of the development and accommodate a 7.5m wide lane, which will be extended when subdivision occurs to the north.

Intensive Residential Development Permit

An Intensive Residential Development Permit is required for all residential development for densities greater than 30 units per net hectare as well as R-3 (Special Amenity Residential District) zoning. Section 8.8 Intensive Residential Development Permit Area Guidelines of the Official Community Plan aim to provide a greater emphasis on high standards in aesthetics and quality of the built environment while protecting important qualities of the natural environment. The intent to is provide an environment that is safe, attractive, people-friendly and environmentally responsive.

The key guideline concepts for the Intensive Residential Development Permit Area are as follows:

1. Neighbourhood cohesiveness and connectivity should be maintained through the design of varied yet compatible buildings, in materials used and in architectural styles, in landscapes and in recreational areas, and by facilitating a range of transportation choices.

Each lot has its own house design, yet is compatible in materials used and architectural styles.

2. A vibrant street presence is to be maintained through a variety of housing styles, by maintaining street parking and by directing garage structures and off-street parking to the rear of a property accessible by a lane.

Each lot in the proposed subdivision will have access to the lane fronting on 122 Avenue. Garages and parking pads will be located in the rear of each proposed lot.

d) Advisory Design Panel:

As the proposal is for three Single-Family lots, Advisory Design Panel did not review the application.

In accordance with Council's Landscape Security Policy, a refundable security equivalent to 100% of the estimated landscape cost will be provided to ensure satisfactory provision of landscaping in accordance with the terms and conditions of the Development Permit. An Arborist Report was submitted and a Tree Cutting Permit application was deemed necessary. The security has been submitted through the Tree Cutting Permit application.

2016-219-DP Page 3 of 4

CONCLUSION:

As the development proposal complies with the Intensive Residential Development Permit Area guidelines of the Official Community Plan for form and character, it is recommended that 2016-219-DP be given favourable consideration.

"Original signed by Mark McMullen"

for

Prepared by:

Therese Melser Planning Technician

"Original signed by Chuck Goddard"

Reviewed by:

Charles R. Goddard, BA, MA **Director of Planning**

"Original signed by Christine Carter"

Approved by:

Christine Carter, M.PL, MCIP, RPP **GM Planning & Development Services**

"Original signed by Al Horsman"

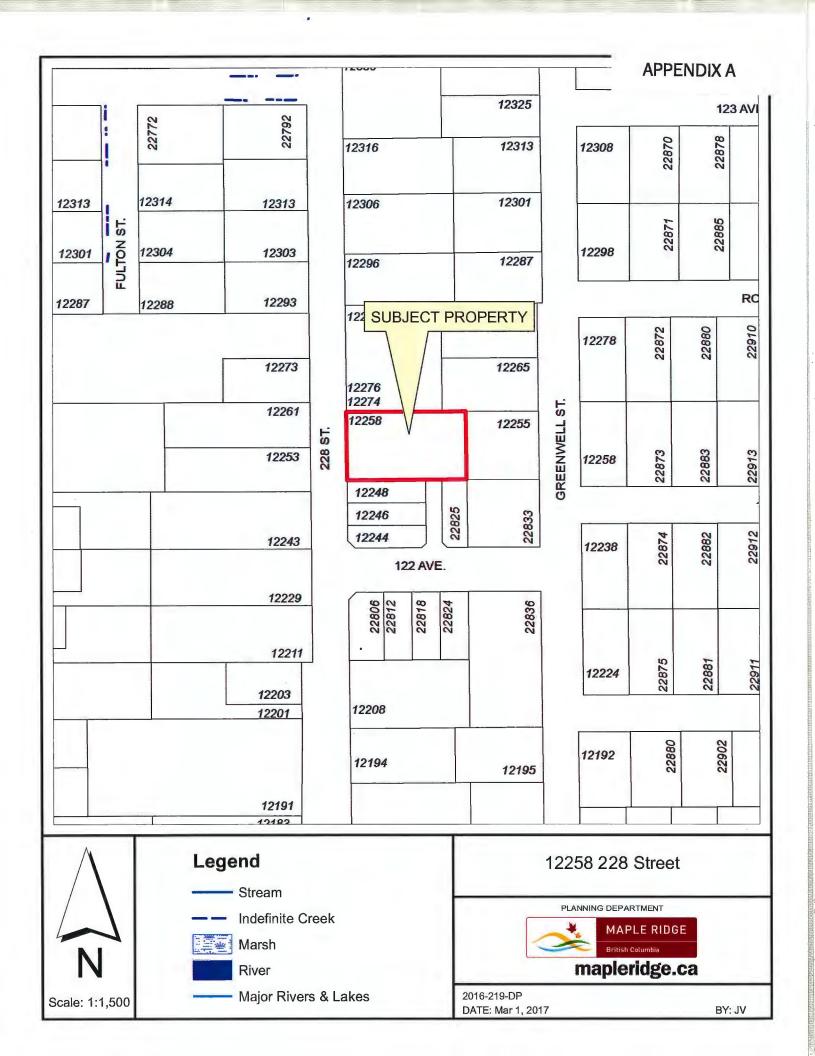
Concurrence: Al Horsman

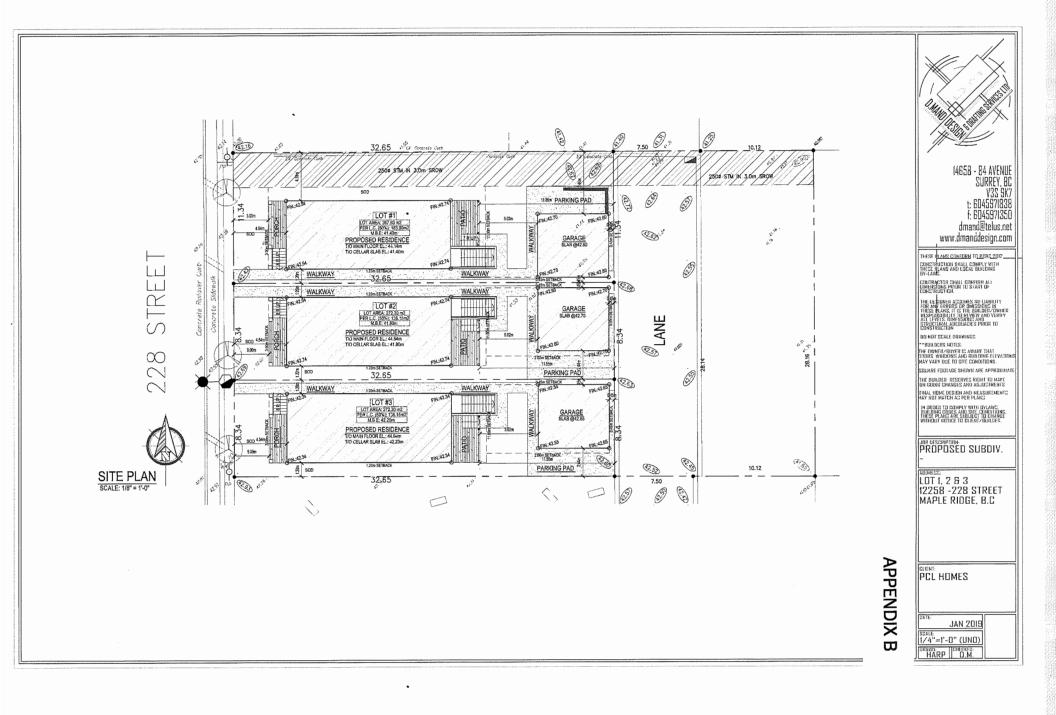
Chief Administrative Officer

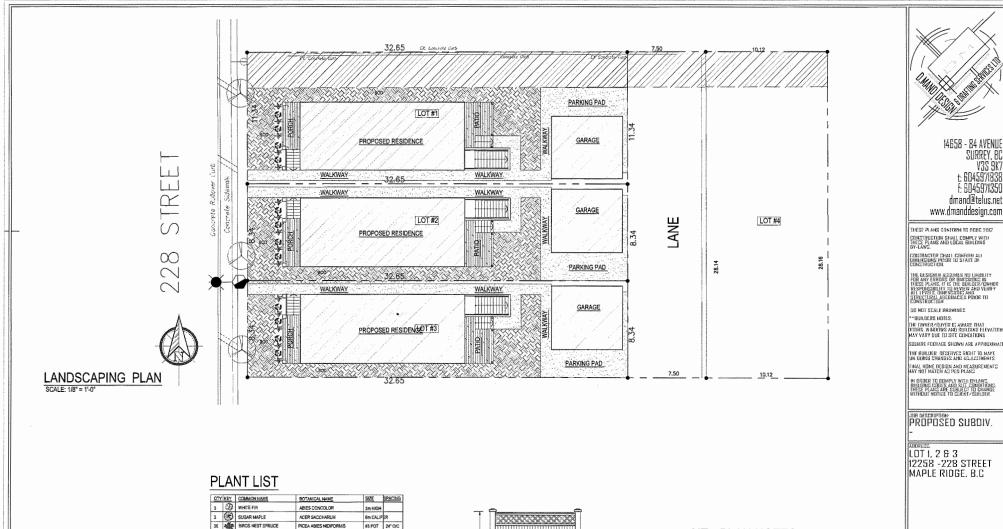
The following appendices are attached hereto:

Appendix A - Subject Map

Appendix B - Architectural Plans







14658 - 84 AVENUE SURREY, BC V3S 9K7 t: 604597(838 f: 6045971350 dmand@telus.net

THESE PLANS CONFORM TO BOBIC 2002 CONSTRUCTION SHALL COMPLY WITH THESE PLANS AND LOCAL SUBCOME SY-LAWS.

CONTRACTOR CHAIL CONFIRM AU DIMENSIONS PROBETO START OF CONSTRUCTION

THE DESIGNER ASSUMES HID CHARLITY FOR ANY ERRORS OR BIASSIONS IN THESE PLANS. IT IS THE BUILD DEVIAWARE RESPONSIBILITY TO REVIEW AND VERBLY ALL FEELS, DIMERSHIPS AND STRICTURAL ADEDUACIES PRIDE TO CONSTRUCTION

THE OWNER/BUYER IS AWARE THAT DORRS, WINDOWS AND BUILDING ELEVATIONS MAY VARY DUE TO SITE CONDITIONS SOLIARE FOOTAGE SHOWN ARE APPROXIMA THE BUILDER RESERVES RIGHT TO MAYE ON GOING CHANGES AND ADJUSTMENTS

PROPOSED SUBDIV.

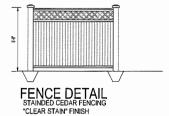
LOT 1, 2 & 3 12258 -228 STREET MAPLE RIDGE, B.C

CLIENT: PCL HOMES

JAN 2019 SCALE: 1/4"=1'-0" (UND) HARP D.M.

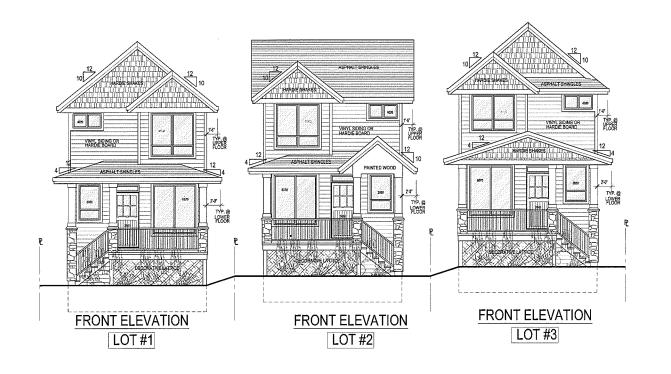
| <u>01Y</u> | KEY | COMMON NAME | BOTANICAL NAME | SIZE | SPACING |
|------------|-----|-------------------|------------------------|----------|---------|
| 3 | 3 | WHITE FIR | ABIES CONCOLOR | 3m HIGH | |
| 3 | (%) | SUGAR MAPLE | ACER SACCHARUM | 6m CALIP | R |
| 35 | 變 | BIRDS NEST SPRUCE | PICEA ABIES NIDIFORMIS | #3 POT | 24° O/C |
| 18 | 6) | SNOWBRUSH | CEANOTHUS VELUTINOUS | #3 POT | 24° O/C |
| 16 | * | FALSE AZALFA | MENZIESIA FERRUGINEA | #3 POT | 24° O/C |
| | | | | | |

NOTE: ALL LANDSCAPING AND LANDSCAPING MATERIALS
TO CONFORM TO THE BICHARDSIA STANDARDS
- SHRUB BEDS: 0.4m DEPTH
- LAWN: 0.16m DEPTH
- TREES: 0.3m DEPTH AROUND ALL ROOT BALLS



SITE PLAN NOTES:

ALL DIMENSION MING GRADE LEVELS SHOWN ARE TO BE APPROVED
BY DESIGN CONSULTANTS AND/ORLOCAL CITY AUTHORITIES PRIOR TO CONSTRUCTION
OWNER-SQUILEDS TO PROVIDE PRINTINENT INFORMATION REQUIRED FOR
OWNER-SQUILEDS TO PROVIDE PRINTINENT INFORMATION REQUIRED FOR
OWNER-SQUILEDS TO PRINTINENT AND PRINTINENT STATEMENTS.
OWNER-SQUILEDS TO PRINTINENT OWNER OF THE PROVIDED FOR THE CONTINUE OF THE PROVIDED OF THE PROVIDED TO CONSTRUCTION
ANY RETAINING WILL TO BE BUILT ACCOUNTY OF THOSE AND WITH
PROPRIEST HIS MEDICAL LEVEL TO BLOPE A MAY FROM BUILDING FOR
SUBFLICE WATER BUT OFF
BUILDING RESPONSIBLE FOR ANY REQUIRED SWALES
ALL GRADES, AND DIMENSION OS HET PLANT TO
BE APPROVED AND CHARGED BY SITE BY BUILDER PRIOR
TO CONSTRUCTION AND EXCANATION





14658 - 84 AVENUE SURREY, BC V3S 9K7 t: 6045971838 f: 6045971830 dmand@telus.net www.dmanddesign.com

THESE PLANS CONFORM TO BORD 2012 CONSTRUCTION SHALL COMPLY WITH THESE PLANS AND LOCAL BUILDING BY-LAWS.

CONTRACTOR SHALL CONFIRM ALL BIMERSIONS PRIOR TO STAIT OF CONSTRUCTION.

THE DESIGNER ASSIMES NO LIABBLITY
FOR ANY ERRORS OR DIMISSIONS IN
THESE PLANS. IT IS THE GUILD DELYMMER
RESPIRABBLITY TO REVIEW AND VERBY
ALL FEVEL SIMPERSTRIPE AND
STRUCTURAL ADDUBLES PRIOR TO
LONGTRUCTURAL

CONSTITUTION OF THE CONSTI

IN GROER TO COMPLY WITH BYLAWS. BUILDING CODES AND SITE CONDITIONS THESE PLANS ARE SUBJECT TO CHANGE WITHOUT NOTICE TO CLIENT/SUILDER.

INR DESCRIPTION-PROPOSED SUBDIV.

AUDRESS: LOT 1, 2 & 3 12258 -228 STREET MAPLE RIDGE, B.C

PCL HOMES

JAN 2019 SCALE: 1/4"=1'-0" (UNO)

HARP D.M.

